





Photograph 1: Looking east, across Boundary Street, to the subject site and No's 10-16



Photograph 2: Looking south along the east side of Boundary Street with the subject site and street tree




Photograph 3: Looking east across Boundary Street to No's. 10-16




Photograph 4: Looking east across Boundary Street to No's 10-16



Photograph 5: Looking east to the intersection of the laneway and Boundary Street




Photograph 6: Laneway and access to 592-598 City Road



Photograph 7: Looking north along the laneway towards the rear of the subject site with 10-16 Boundary Street in the background



Photograph 8: Looking north along the laneway towards the rear of the subject site with 10-16 Boundary Street in the background



Photograph 9: Looking west along the laneway towards the rear of the subject site and current access




Photograph 10: Looking east along the laneway towards the accesses to 588 and 590 City Road



Photograph 11: Looking north-west from the car parking area of 592-598 City Road to the common boundary of 10-16 Boundary Street and the subject site. The proposal would construct along the boundary of the light wells.




Photograph 12: 10-16 Boundary Street and street interface including landscaping and fencing details



Photograph 13: Looking east from Boundary Street along Thistlethwaite Streets with the townhouse development at 10-16 Boundary Street to the left of the photograph



Photograph 14: Looking north along Boundary Street with 156-162 Thistlethwaite Street (approved townhouse development site) to the right of the photograph.



Photograph 15: Looking south along Boundary Street with the street intersection with Thistlethwaite Street on the foreground



Photograph 16: Looking west from Boundary Street to Garton Street (a no-through road)



Photograph 17: Looking west, across Boundary Street, to apartment and townhouse development at No's 9-19 (three and four storeys in a General Residential Zone)



Photograph 18: Looking west, across Boundary Street, to apartment and townhouse development at No's 9-19 (three and four storeys in a General Residential Zone)



Photograph 19: Looking west and south, across Boundary Street, to No 5-7 and the rear of 592-598 City Road in the background