

Vendor's Statement

39-47 Camden Street, Balaclava VIC 3183



Vendor's statement Section 32 Sale of Land Act 1962

Vendor: City of Port Phillip ABN 21 762 977 945.

Property: 39-47 Camden Street, Balaclava VIC 3183.

Important notices to purchasers:

The use to which you propose to put the property may be prohibited by planning or building controls applying to the locality or may require the consent or permit of the municipal council or other responsible authority. It is in your interest to undertake a proper investigation of permitted land use before you commit yourself to buy.

The property may be located in an area where commercial agricultural production activity may affect your enjoyment of the property. It is therefore in your interest to undertake an investigation of the possible amenity and other impacts from nearby properties and the agricultural practices and processes conducted there.

1 Title

Copies of these documents concerning title are attached:

- register search statement for certificates of title volume 1732 folio 339, volume 3840 folio 823, volume 4883 folio 528 and volume 11468 folio 134; and
- title plans 702671Y, 707315V, 696058T and 952966F.

2 Restrictions

- (a) All information concerning any easement, covenant or other similar restriction affecting the property (whether registered or unregistered) is set out in the attached copies of these documents:
 - (1) register search statement for certificates of title volume 1732 folio 339, volume 3840 folio 823, volume 4883 folio 528 and volume 11468 folio 134;
 - (2) title plans 702671Y, 707315V, 696058T and 952966F; and
 - (3) information statement issued under section 158 of the Water Act 1989.
- (b) There are no existing failures to comply with the terms of any easement, covenant or other similar restriction.

3 Planning

Important notice to purchasers:

The use to which you propose to put the property may be prohibited by planning or building controls applying to the locality or may require the consent or permit of the municipal council or other responsible authority. It is in your interest to undertake a proper investigation of permitted land use before you commit yourself to buy.

Information concerning a planning instrument applying to the property is set out in the attached copy of the planning certificate.

4 Outgoings

- (a) The total amount of any rates, taxes, charges or other similar outgoings affecting the property and any interest payable on any part of them is contained in the attached certificates.
- (b) The property may not be separately rated or assessed for rates and taxes at the date of this statement.
- (c) Apart from the usual adjustments at settlement, there are no other rates, taxes, charges or outgoings for which the purchaser may become liable in consequence of the sale and which the vendor might reasonably be expected to have knowledge of, other than land tax when the purchaser owns the property, depending on how much other land the purchaser owns.

5 Statutory charges

There is no registered or unregistered charge over the property imposed by or under an Act to secure an amount owing.

6 Services

Warning:

The purchaser should check with the appropriate authorities as to the availability (and cost) of providing any essential services not connected to the property.

Information about the supply of the following services:

Service	Connected					
Electricity	Available					



Service	Connected
Gas	Available
Water	Not available
Sewerage	Available
Telephone	Available

The vendor may disconnect some or all of the above services prior to settlement. The purchaser is responsible for the payment of any connection or reconnection fees in respect of the services.

7 Notices

- (a) To the vendor's knowledge there are no notices, orders, declarations, reports or recommendations of a public authority or government department or approved proposal affecting the property. The vendor has no means of knowing of all decisions of public authorities and government departments affecting the property unless they have been communicated to the vendor.
- (b) In particular, no notice of intention to acquire has been served under section 6 of the Land Acquisition and Compensation Act 1986.

8 Building approvals

Copies of all building permits or approvals that have been granted during the last 7 years under the *Building Act 1993* in relation to the residence on the property are attached.

9 Owners corporation

Not applicable.

10 Growth Areas Infrastructure Contribution ("GAIC")

Not applicable.



11 Disclosure of Energy Information

Details of any energy efficiency information required to be disclosed regarding a disclosure affected building or disclosure affected area of a building as defined by the *Building Energy Efficiency Disclosure Act 2010* (Cth):

- to be a building or part of a building used or capable of being used as an office for administrative, clerical, professional or similar based activities including any support facilities; and
- (b) which has a net lettable area of at least 2000m2 (but does not include a building under a strata title system or if an occupancy permit was issued less than 2 years before the relevant date):

Not applicable.

12 Due diligence checklist

The Sale of Land Act 1962 provides that the vendor or the vendor's licensed estate agent must make a prescribed due diligence checklist available to purchasers before offering land for sale that is vacant residential land or land on which there is a residence. The due diligence checklist is NOT required to be provided with, or attached to, this vendor statement but the checklist may be attached as a matter of convenience.



Date of this statement:	
Signed by the vendor or on behalf of the vendor with the vendor's authority	
The purchaser acknowledges being given a copy purchaser signed any contract concerning the pro-	- · · · · · · · · · · · · · · · · · · ·
Date of this acknowledgment:	
Signed by the purchaser or on behalf of the purchaser with the purchaser's authority	

Register Search Statement - Volume 1732 Folio 339

Copyright State of Victoria. This publication is copyright. No part may be reproduced by any process except in accordance with the provisions of the Copyright Act 1968 (Cth) and for the purposes of Section 32 of the Sale of Land Act 1962 (Vic) or pursuant to a written agreement. The information is only valid at the time and in the form obtained from the LANDATA REGD TM System. None of the State of Victoria, LANDATA REGD TM System, Victorian Land Registry Services Pty. Ltd. ABN 86 627 986 396 as trustee for the Victorian Land Registry Services Trust ABN 83 206 746 897 accept responsibility for any subsequent release, publication or reproduction of the information.

REGISTER SEARCH STATEMENT (Title Search) Transfer of Land Act 1958

VOLUME 01732 FOLIO 339

Security no : 124089583430K Produced 29/04/2021 12:02 PM

LAND DESCRIPTION

Lot 1 on Title Plan 702671Y. PARENT TITLE Volume 01033 Folio 447 Created by instrument 153647 02/09/1885

REGISTERED PROPRIETOR

Estate Fee Simple Sole Proprietor

PORT PHILLIP CITY COUNCIL of 99A CARLISLE STREET ST KILDA VIC 3182 AK643897B 09/10/2013

ENCUMBRANCES, CAVEATS AND NOTICES

Any encumbrances created by Section 98 Transfer of Land Act 1958 or Section 24 Subdivision Act 1988 and any other encumbrances shown or entered on the plan set out under DIAGRAM LOCATION below.

DIAGRAM LOCATION

SEE TP702671Y FOR FURTHER DETAILS AND BOUNDARIES

ACTIVITY IN THE LAST 125 DAYS

NIL

-----END OF REGISTER SEARCH STATEMENT------

Additional information: (not part of the Register Search Statement)

Street Address: 39-47 CAMDEN STREET BALACLAVA VIC 3183

ADMINISTRATIVE NOTICES

NTL

eCT Control 09917S PORT PHILLIP CITY COUNCIL Effective from 10/10/2013

DOCUMENT END

The information supplied has been obtained by SAI Global Property Division Pty Ltd who is licensed by the State

of Victoria to provide this information via LANDATA® System. Delivered at 29/04/2021, for Order Number 67805358. Your reference: HS 82708054.

Delivered by LANDATA®, timestamp 29/04/2021 12:07 Page 1 of 1

State of Victoria. This publication is copyright. No part may be reproduced by any process except in accordance with the provisions of the Copyright Act 1968 (Cth) and for the purposes of Section 32 of the Sale of Land Act 1962 or pursuant to a written agreement. The information is only valid at the time and in the form obtained from the LANDATA® System. None of the State of Victoria, LANDATA®, Victorian Land Registry Services Pty. Ltd. ABN 86 627 986 396 as trustee for the Victorian Land Registry Services Trust ABN 83 206 746 897 accept responsibility for any subsequent release, publication or reproduction of the information.

EDITION 1 TP 702671Y TITLE PLAN **Notations** Location of Land Parish: AT ST. KILDA PARISH OF PRAHRAN Township: Section: Crown Allotment: Crown Portion: 136A (PT) Last Plan Reference: VOL 1732 FOL 339 Derived From: ANY REFERENCE TO MAP IN THE TEXT MEANS THE DIAGRAM SHOWN ON Depth Limitation: NIL

Description of Land / Easement Information

THIS PLAN HAS BEEN PREPARED
FOR THE LAND REGISTRY, LAND
VICTORIA, FOR TITLE DIAGRAM
PURPOSES AS PART OF THE LAND
TITLES AUTOMATION PROJECT
COMPILED: 07-12-2000

VERIFIED: A.D.

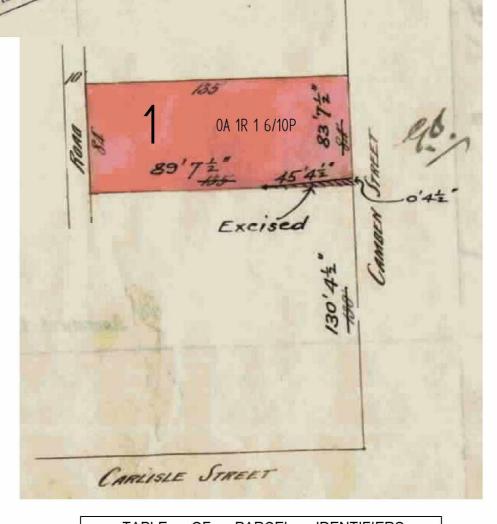


TABLE OF PARCEL IDENTIFIERS

WARNING: Where multiple parcels are referred to or shown on this Title Plan this does not imply separately disposable parcels under Section 8A of the Sale of Land Act 1962

PARCEL 1 = CP 136A (PT)

LENGTHS ARE IN FEET & INCHES Metres = 0.3048 x Feet

Metres = 0.201168 x Links

Sheet 1 of 1 sheets

Register Search Statement - Volume 3840 Folio 823

Copyright State of Victoria. This publication is copyright. No part may be reproduced by any process except in accordance with the provisions of the Copyright Act 1968 (Cth) and for the purposes of Section 32 of the Sale of Land Act 1962 (Vic) or pursuant to a written agreement. The information is only valid at the time and in the form obtained from the LANDATA REGD TM System. None of the State of Victoria, LANDATA REGD TM System, Victorian Land Registry Services Pty. Ltd. ABN 86 627 986 396 as trustee for the Victorian Land Registry Services Trust ABN 83 206 746 897 accept responsibility for any subsequent release, publication or reproduction of the information.

REGISTER SEARCH STATEMENT (Title Search) Transfer of Land Act 1958

VOLUME 03840 FOLIO 823

Security no : 124089583433G Produced 29/04/2021 12:02 PM

LAND DESCRIPTION

Lot 1 on Title Plan 707315V. Created by Application No. 041230 31/10/1914

REGISTERED PROPRIETOR

Estate Fee Simple Sole Proprietor

PORT PHILLIP CITY COUNCIL of 99A CARLISLE STREET ST KILDA VIC 3182 AK643897B 09/10/2013

ENCUMBRANCES, CAVEATS AND NOTICES

Any encumbrances created by Section 98 Transfer of Land Act 1958 or Section 24 Subdivision Act 1988 and any other encumbrances shown or entered on the plan set out under DIAGRAM LOCATION below.

DIAGRAM LOCATION

SEE TP707315V FOR FURTHER DETAILS AND BOUNDARIES

ACTIVITY IN THE LAST 125 DAYS

NIL

-----END OF REGISTER SEARCH STATEMENT------

Additional information: (not part of the Register Search Statement)

Street Address: 39-47 CAMDEN STREET BALACLAVA VIC 3183

ADMINISTRATIVE NOTICES

NIL

eCT Control 09917S PORT PHILLIP CITY COUNCIL Effective from 10/10/2013

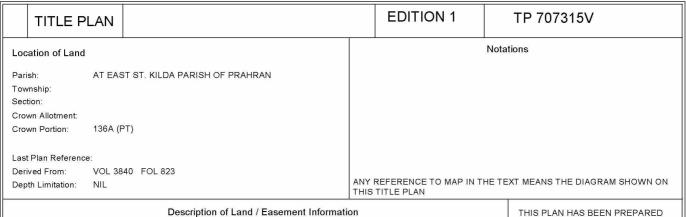
DOCUMENT END

The information supplied has been obtained by SAI Global Property Division Pty Ltd who is licensed by the State of Victoria to provide this information

via LANDATA® System. Delivered at 29/04/2021, for Order Number 67805358. Your reference: HS 8270805	54.

Delivered by LANDATA®, timestamp 29/04/2021 12:07 Page 1 of 1

State of Victoria. This publication is copyright. No part may be reproduced by any process except in accordance with the provisions of the Copyright Act 1968 (Cth) and for the purposes of Section 32 of the Sale of Land Act 1962 or pursuant to a written agreement. The information is only valid at the time and in the form obtained from the LANDATA® System. None of the State of Victoria, LANDATA®, Victorian Land Registry Services Pty. Ltd. ABN 86 627 986 396 as trustee for the Victorian Land Registry Services Trust ABN 83 206 746 897 accept responsibility for any subsequent release, publication or reproduction of the information.



THIS PLAN HAS BEEN PREPARED FOR THE LAND REGISTRY, LAND VICTORIA, FOR TITLE DIAGRAM PURPOSES AS PART OF THE LAND TITLES AUTOMATION PROJECT COMPILED: 08/12/2000

VERIFIED: HG

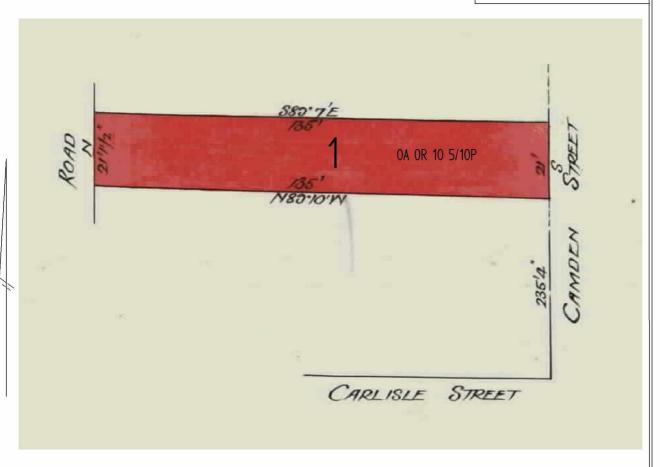


TABLE	OF	PARCEL	IDENI	IFIERS
IABLE	OF	PARCEL	IDENI	IFIEKS

WARNING: Where multiple parcels are referred to or shown on this Title Plan this does not imply separately disposable parcels under Section 8A of the Sale of Land Act 1962

PARCEL 1 = CP 136A (PT)

LENGTHS ARE IN FEET & INCHES	Metres = 0.3048 x Feet Metres = 0.201168 x Links	Sheet 1 of 1 sheets

Register Search Statement - Volume 4883 Folio 528

Copyright State of Victoria. This publication is copyright. No part may be reproduced by any process except in accordance with the provisions of the Copyright Act 1968 (Cth) and for the purposes of Section 32 of the Sale of Land Act 1962 (Vic) or pursuant to a written agreement. The information is only valid at the time and in the form obtained from the LANDATA REGD TM System. None of the State of Victoria, LANDATA REGD TM System, Victorian Land Registry Services Pty. Ltd. ABN 86 627 986 396 as trustee for the Victorian Land Registry Services Trust ABN 83 206 746 897 accept responsibility for any subsequent release, publication or reproduction of the information.

REGISTER SEARCH STATEMENT (Title Search) Transfer of Land Act 1958

VOLUME 04883 FOLIO 528

Security no : 124089583437B Produced 29/04/2021 12:02 PM

LAND DESCRIPTION

Lot 1 on Title Plan 696058T.
PARENT TITLE Volume 03840 Folio 920
Created by instrument 1173112 03/07/1924

REGISTERED PROPRIETOR

Estate Fee Simple Sole Proprietor

PORT PHILLIP CITY COUNCIL of 99A CARLISLE STREET ST KILDA VIC 3182 AK643897B 09/10/2013

ENCUMBRANCES, CAVEATS AND NOTICES

Any encumbrances created by Section 98 Transfer of Land Act 1958 or Section 24 Subdivision Act 1988 and any other encumbrances shown or entered on the plan set out under DIAGRAM LOCATION below.

DIAGRAM LOCATION

SEE TP696058T FOR FURTHER DETAILS AND BOUNDARIES

ACTIVITY IN THE LAST 125 DAYS

NIL

-----END OF REGISTER SEARCH STATEMENT-----

Additional information: (not part of the Register Search Statement)

Street Address: 39-47 CAMDEN STREET BALACLAVA VIC 3183

ADMINISTRATIVE NOTICES

NTL

eCT Control 09917S PORT PHILLIP CITY COUNCIL Effective from 10/10/2013

DOCUMENT END

The information supplied has been obtained by SAI Global Property Division Pty Ltd who is licensed by the State

of Victoria to provide this information via LANDATA® System. Delivered at 29/04/2021, for Order Number 67805358. Your reference: HS 82708054.

Delivered by LANDATA®, timestamp 29/04/2021 12:07 Page 1 of 1

State of Victoria. This publication is copyright. No part may be reproduced by any process except in accordance with the provisions of the Copyright Act 1968 (Cth) and for the purposes of Section 32 of the Sale of Land Act 1962 or pursuant to a written agreement. The information is only valid at the time and in the form obtained from the LANDATA® System. None of the State of Victoria, LANDATA®, Victorian Land Registry Services Pty. Ltd. ABN 86 627 986 396 as trustee for the Victorian Land Registry Services Trust ABN 83 206 746 897 accept responsibility for any subsequent release, publication or reproduction of the information.

TITLE PLAN

Location of Land

Notations

Notations

Notations

AT EAST ST KILDA PARISH OF PRAHRAN
Township:
Section:
Crown Allotment:
Crown Portion: 136A (PT)

Last Plan Reference:
Derived From: VOL 4883 FOL 528

Description of Land / Easement Information

Depth Limitation:

NIL

red and blue on the map in the margin being part of Crown Portion One hundred and thirty-six at East St.Kilda Parish of Prahran County of Bourke As to the --land colored blue Together with the use of the party wall which was on the 16th -day of June 1924 standing on the land colored yellow on the said map - - - - -

THIS PLAN HAS BEEN PREPARED
FOR THE LAND REGISTRY, LAND
VICTORIA, FOR TITLE DIAGRAM
PURPOSES AS PART OF THE LAND
TITLES AUTOMATION PROJECT
COMPILED: 21/11/2000

VERIFIED: C.L.

ANY REFERENCE TO MAP IN THE TEXT MEANS THE DIAGRAM SHOWN ON

COLOUR CODE

R = RED
BL = BLUE
Y = YELLOW

As to the land colored blue --THE PARTY WALL EASEMENT reserved by Instrument
of Transfer No.1173112 in the Register Book----

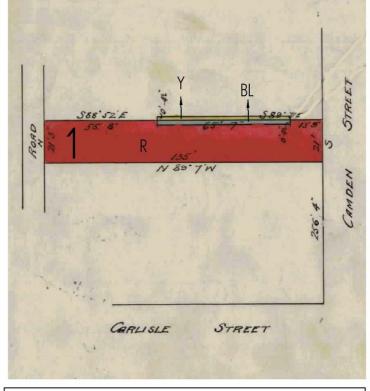


TABLE OF PARCEL IDENTIFIERS

WARNING: Where multiple parcels are referred to or shown on this Title Plan this does not imply separately disposable parcels under Section 8A of the Sale of Land Act 1962

PARCEL 1 = CP 136A (PT)

 LENGTHS ARE IN
 Metres = 0.3048 x Feet

 FEET & INCHES
 Metres = 0.201168 x Links

Sheet 1 of 1 sheets

Register Search Statement - Volume 11468 Folio 134

Copyright State of Victoria. This publication is copyright. No part may be reproduced by any process except in accordance with the provisions of the Copyright Act 1968 (Cth) and for the purposes of Section 32 of the Sale of Land Act 1962 (Vic) or pursuant to a written agreement. The information is only valid at the time and in the form obtained from the LANDATA REGD TM System. None of the State of Victoria, LANDATA REGD TM System, Victorian Land Registry Services Pty. Ltd. ABN 86 627 986 396 as trustee for the Victorian Land Registry Services Trust ABN 83 206 746 897 accept responsibility for any subsequent release, publication or reproduction of the information.

REGISTER SEARCH STATEMENT (Title Search) Transfer of Land Act 1958

VOLUME 11468 FOLIO 134

Security no: 124089583439A Produced 29/04/2021 12:02 PM

LAND DESCRIPTION

Lot 1 on Title Plan 952966F. Created by Application No. 115134L 18/09/2013

REGISTERED PROPRIETOR

Estate Fee Simple

Sole Proprietor

PORT PHILLIP CITY COUNCIL of 99A CARLISLE STREET ST KILDA VIC 3182 Application No. 115134L 18/09/2013

ENCUMBRANCES, CAVEATS AND NOTICES

Any encumbrances created by Section 98 Transfer of Land Act 1958 or Section 24 Subdivision Act 1988 and any other encumbrances shown or entered on the plan set out under DIAGRAM LOCATION below.

Warning as to Dimensions

Any dimension and connecting distance shown is based on the description of the land as contained in the General Law Title and is not based on survey information which has been investigated by the Registrar of Titles.

Warning as to subsisting interests

This title is based on General Law documents which have not been investigated by the Registrar of Titles. Subsisting interests under the General Law may affect this title.

DIAGRAM LOCATION

SEE TP952966F FOR FURTHER DETAILS AND BOUNDARIES

ACTIVITY IN THE LAST 125 DAYS

NIL

-----END OF REGISTER SEARCH STATEMENT------

Additional information: (not part of the Register Search Statement)

ADMINISTRATIVE NOTICES

NIL

eCT Control 09917S PORT PHILLIP CITY COUNCIL Effective from 15/01/2014

DOCUMENT END

The information supplied has been obtained by SAI Global Property Division Pty Ltd who is licensed by the State of Victoria to provide this information

via LANDATA® System. Delivered at 29/04/2021, for Order Number 67805358. Your reference: HS 82708054.

Delivered by LANDATA®, timestamp 29/04/2021 12:07 Page 1 of 1

State of Victoria. This publication is copyright. No part may be reproduced by any process except in accordance with the provisions of the Copyright Act 1968 (Cth) and for the purposes of Section 32 of the Sale of Land Act 1962 or pursuant to a written agreement. The information is only valid at the time and in the form obtained from the LANDATA® System. None of the State of Victoria, LANDATA®, Victorian Land Registry Services Pty. Ltd. ABN 86 627 986 396 as trustee for the Victorian Land Registry Services Trust ABN 83 206 746 897 accept responsibility for any subsequent release, publication or reproduction of the information.

AP11	5134	IL
18/09/2013 	\$0 A Martin Martin (A)	23 (1111)

APPLICATION

to bring land under the operation of the

Transfer of Land Act 1958
SECTION 23 Transfer of Land Act 1958 Lodged by:
Name: CITY-OF-PORT-PHILLIP Address: PRIVATE-BAG-3-ST-KILDA 382 Phone:————————————————————————————————————
Ref: ————————————————————————————————————
The Applicant applies to bring the land under the operation of the Act.
LAND: in Conjugace Book 312 No660
APPLICANT: (name & address) ——CITY-OF-PORT-PHILLIP-COUNCIL-of-99a-Carlisle-Street St. Kilda 3182
DATE: 49/2013
SIGNED: For the Applicant

	TITLE	PLAN		EDITION	1	TP952966F
PARISH: PR TOWNSHIP: SECTION: CROWN ALI CROWN PO LAST PLAN DERIVED FF	: LOTMENT: PRTION: 136A (PT) REFERENCE:			ANY DIMENSION AND THE DESCRIPTION O	WARNING AS CONNECTIN F THE LAND SED ON SUF	TATIONS S TO DIMENSIONS: NG DISTANCE SHOWN IS BASED ON CONTAINED IN THE GENERAL LAW RVEY INFORMATION WHICH HAS BEEN AR OF TITLES.
	E - ENCUMBERING EASEME		INFORMATION NG EASEMENT (ROAD). A -	APPURTENANT EASEMENT.		THIS PLAN HAS BEEN PREPARED BY LAND REGISTRY, LAND VICTORIA, FOR TITLE DIAGRAM PURPOSES
Easement Reference	Purpose / Authority	Width (Metres)	Origin	Land benefited / I	In favour of	
						Checked by: MS Date: 14/1/2014 Assistant Registrar of Titles
	0°00'	LOT 1	90°00' 41.15 41.15 270°00'			CAMDEN STREET
	0.00'	LOT 1	41.15 41.15 270°00'			8.40 180°00' STRE

Delivered by LANDATA®, timestamp 29/04/2021 12:07 Page 1 of 3

State of Victoria. This publication is copyright. No part may be reproduced by any process except in accordance with the provisions of the Copyright Act 1968 (Cth) and for the purposes of Section 32 of the Sale of Land Act 1962 or pursuant to a written agreement. The information is only valid at the time and in the form obtained from the LANDATA® System. None of the State of Victoria, LANDATA®, Victorian Land Registry Services Pty. Ltd. ABN 86 627 986 396 as trustee for the Victorian Land Registry Services Trust ABN 83 206 746 897 accept responsibility for any subsequent release, publication or reproduction of the information.

APPLICATION BY SUCCESSOR CORPORATION Section 59A Transfer of Land Act 1958 Lodged by:

Priva
The ii
collec
used i
public
in the

AK643897B

09/10/2013 \$226 \$9

MADE AVAILABLE / CHANGE CONTROL

Name: PORT PHILLIP CITY COUNCIL
Phone:
Address:
Ref:

Customer Code: 9917S

The applicant, being the successor in law to the registered proprietor, applies to be registered as proprietor of the estate and interest of the former body corporate in the land described.

Office Use Only

Land: (title, mortgage, charge or lease)

SEE ATTACHED SCHEDULE

Applicant: (full name and address including postcode)

PORT PHILLIP CITY COUNCIL

Grounds of Application:

SUCCESSOR IN LAW TO THE REGISTERED PROPRIETOR

Registered Proprietor: (full name(s) of former body corporate)

SEE CERTIFICATE ATTACHED

Dated: 30 SEPTEMBER 2013

Signature of applicant

or

Signature of Australian Legal Practitioner under the *Legal Profession Act 2004* for applicant

ORDER TO REGISTER Please register and issue title to

59A

Signed Cust. C

CERTIFICATE PURSUANT TO SECTION 59A (2) OF THE *TRANSFER OF LAND ACT 1958*

I, TRACEY SLATTER, certify that:

- 1. I am the Chief Executive Officer of the PORT PHILLIP CITY COUNCIL
- 2. The successor body is the successor at law to the body or bodies listed below ("the former body").
- 3. The property, rights or liabilities of the former body have been vested by operation of law in, or become the property, rights and liabilities of, the successor body.

Dated:

Signed:

Name(s) of former body or bodies:

THE MAYOR COUNCILLORS AND CITIZENS OF THE CITY OF PORT MELBOURNE

PORT MELBOURNE CITY COUNCIL

THE MAYOR COUNCILLORS AND CITIZENS OF THE CITY OF SOUTH MELBOURNE

SOUTH MELBOURNE CITY COUNCIL

THE MAYOR COUNCILLORS AND CITIZENS OF THE CITY OF ST KILDA

ST KILDA CITY COUNCIL

THE MAYOR COUNCILLORS AND BURGESSES OF THE BOROUGH OF ST KILDA

THE MAYOR COUNCILLORS AND BURGESSES OF THE BOROUGH OF EMERALD HILL

													•														09/10	1/201	3		t2	20	7 B
11122/493	11122/494	11131/057	11188/031	11188/032	11283/605																												39
9740/191	9751/961	9800/720	9800/721	9800/722	9830/297	9881/620	9902/250	9904/495	9904/496	9904/498	9904/500	9904/501	9904/510	9904/511	9915/286	9915/375	9924/639	9934/255	10070/752	10089/027	10089/180	10094/667	10126/084	10162/265	10168/886	10168/890	10168/891	10168/892	10168/893	10168/898	10175/640	10201/941	
9435/192	9463/340	9474/330	9484/480	9505/414	9505/415	9508/531	9526/083A	9526/084	9538/960	9549/518	9550/829	9551/170	9562/503	9562/504	9562/505	9562/506	9562/507	9562/508	9562/509	9562/510	9575/820	9583/143	9612/916	9620/138	9622/780	9646/811	9646/812	9648/742	9690/293	9703/682	9725/527	9735/633	
9148/893	9198/975	9198/981	9201/922	9221/188	9249/887	9260/745	92711793	9274/386	9278/166	9278/566	9278/930	9278/931	9278/932	9278/933	9278/934	9278/935	9278/936	9278/937	. 060/0086	9302/586	9313/034	9313/035	9340/512	9358/587	9361/862	689/9986	9366/690	9374/200	9374/201	9374/802	9412/654	9425/491	
8296/878	8304/435	8352/404	8382/561	8422/094	8435/978	8438/217	8474/423	8474/424	8474/425	8687/235	8711/752	8733/099	8744/423	8746/708	8753/221	8780/694	8782/637	8783/252	8785/075	8830/170	8874/570	8913/703	8916/880	8945/008	8950/640	8958/714	9029/312	9067/688	9080/497	9112/115	9138/072	9144/538	
6594/750	6648/556	6732/230	6921/099	7096/160	7146/125	7162/344	7210/873	7212/212	7218/536	7341/042	7379/695	7515/011	7538/104	7670/135	7788/052	7946/199	8041/322	8079/918	8090/725	8095/445	8178/149	8179/787	8183/508	8196/673	8203/821	823/483	8244/069	8248/538	8249/002	8256/017	8256/232	8271/246	 -
5617/351	5705/869	5741/038	5752/360	5830/983	5853/461	5855/806	5896/123	5917/285	5928/437	5932/242	5941/051	5968/409	5973/578	5974/747	5987/251	6044/669	6048/439	6049/690	6172/287	6274/720	6325/843	6343/416	6344/746	6380/855	6385/864	6392/386	6458/425	6507/281	6526/152	6543/596	6567/372	6584/636	
4632/217	4648/550	4652/231	4778/488	4883/528	4943/524	4967/363	4982/260	4987/314	4996/070	5010/921	5011/179	5070/855	5110/853	5113/490	5170/941	5176/178	5197/255	5220/900	5221/024	5272/202	5272/203	5272/204	5291/118	5314/693	5389/652	5461/032	5503/463	5507/310	5517/341	5520/824	5576/122	5609/618	
3963/453	3971/064	3980/895	3998/600	4014/686	4014/696	4016/104	4016/142	4054/616	4069/683	4081/050	4085/850	4103/474	4128/467	4139/782	4162/234	4172/324	4208/564	4227/228	4277/316	4326/163	4346/145	4370/805	4404/799	4411/064	4422/270	4463/477	4507/286	4513/477	4573/422	4573/423	4603/477	4632/216	
2500/864	2561/141	2709/632	2724/668	2730/841	2818/437	2818/541	2893/433	2913/536	3025/880	3045/919	3146/161	3229/626	3307/227	3342/296	3378/504	3378/505	3386/133	3397/304	3412/302	3550/961	3652/255	3728/538	3734/603	3742/361	3797/374	3803/417	3840/823	3851/109	3867/256	3910/999	3929/689	3947/207	;
0149/678	0234/715	0264/684	0264/685	0270/993	0358/578	0363/506	0371/126	0410/810	0523/574	0726/166	0939/750	1142/363	1245/994	1250/890	1488/585	1497/326	1559/692	1577/326	1671/129	1732/339	1793/517	1839/786	1843/467	1885/850	2035/880	2111/090	2126/103	2176/073	2242/244	2265/901	2437/239	2454/644	



Certificate No: 67805708

Matter Ref: HS 82708054

Client: Herbert Smith Freehills

Date: 30/04/2021

Planning Certificate

(命) PROPERTY DETAILS

Property Address: 39-47 Camden Street BALACLAVA VIC 3183

Title Particulars: Vol 1732 Fol 339; Vol 3840 Fol 823; Vol 4883 Fol 528; Vol 11468 Fol 134

Vendor: PORT PHILIP CITY COUNCIL

Purchaser: N/A

MUNICIPALITY

PORT PHILLIP



(🖆) PLANNING SCHEME

PORT PHILLIP PLANNING SCHEME



RESPONSIBLE AUTHORITY FOR ADMINISTERING AND ENFORCING THE SCHEME

PORT PHILLIP CITY COUNCIL



ZONE

COMMERCIAL 1 ZONE



ABUTTAL TO A ROAD ZONE / PUBLIC ACQUISITION OVERLAY FOR A PROPOSED ROAD OR ROAD WIDENING

NOT APPLICABLE



(S) OVERLAY

DESIGN AND DEVELOPMENT OVERLAY: DESIGN AND DEVELOPMENT OVERLAY - SCHEDULE 21

DEVELOPMENT CONTRIBUTIONS PLAN OVERLAY: NOT APPLICABLE

DEVELOPMENT PLAN OVERLAY: NOT APPLICABLE

ENVIRONMENTAL AUDIT OVERLAY: NOT APPLICABLE

ENVIRONMENTAL SIGNIFICANCE OVERLAY: NOT APPLICABLE

HERITAGE OVERLAY: NOT APPLICABLE

PUBLIC ACQUISITION OVERLAY: NOT APPLICABLE

SIGNIFICANT LANDSCAPE OVERLAY: NOT APPLICABLE

SPECIAL BUILDING OVERLAY: SPECIAL BUILDING OVERLAY - SCHEDULE 1

VEGETATION PROTECTION OVERLAY: NOT APPLICABLE

OTHER OVERLAYS: NOT APPLICABLE



PROPOSED PLANNING SCHEME AMENDMENTS

NOT APPLICABLE



(B) ADDITIONAL INFORMATION

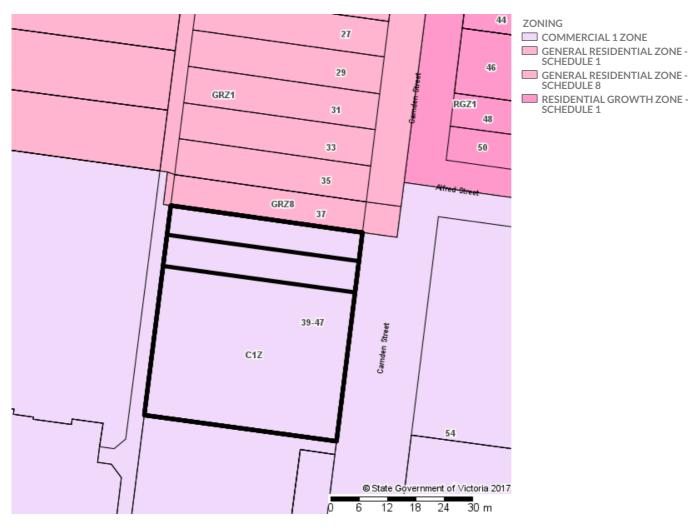
STATE-WIDE PROVISIONS IF AN APARTMENT DEVELOPMENT - SEE PLANNING SCHEME CLAUSE 55.07 AND CLAUSE 58



Certificate No: 67805708 **Client:** Herbert Smith Freehills Matter Ref: HS 82708054

Date: 30/04/2021

PLANNING ZONE MAP



This map extract is sourced from data maintained by the State of Victoria and is provided for information purposes only. No representation is made as to the accuracy of the content, and SAI Global Property Division Pty Ltd does not accept any liability to any person for the information provided.

© SAI Global Pty Limited. All rights reserved. SAI Global and the SAI Global logo are the property of SAI Global Pty Limited.

Disclaimer: The information source for each entry on this certificate has been checked and if not shown on this report, is not applicable. In addition to Planning Scheme Zone and Overlay Provisions, Victorian Planning Schemes comprise the State Planning Policy Framework, the Local Planning Policy Framework, Particular Provisions and General Provisions. Strategies, policies and provisions detailed in these sections of the Planning Scheme may affect the development and use of the land.

Property Clearance Certificate

Taxation Administration Act 1997



HERBERT SMITH FREEHILLS VIA SAI GLOBAL PROPERTY LEVEL 20, 535 BOURKE STREET MELBOURNE VIC 3000 Your Reference: 67805708:103223994

Certificate No: 46915986

Issue Date: 03 MAY 2021

Enquiries: SXS14

Land Address: 39 -47 CAMDEN STREET BALACLAVA VIC 3183

 Land Id
 Lot
 Plan
 Volume
 Folio
 Tax Payable

 23755294
 1
 702671
 1732
 339
 \$0.00

 1
 696058
 3840
 823

Vendor: PORT PHILIP CITY COUNCIL

Purchaser: FOR INFORMATION PURPOSES

Current Land TaxYearTaxable ValueProportional TaxPenalty/InterestTotalPORT PHILLIP CITY COUNCIL2021\$6,500,000\$0.00\$0.00\$0.00

Comments: Property is exempt: LTX municipality.

Current Vacant Residential Land Tax Year Taxable Value Proportional Tax Penalty/Interest Total

Comments:

Arrears of Land Tax Year Proportional Tax Penalty/Interest Total

This certificate is subject to the notes that appear on the reverse. The applicant should read these notes carefully.

Paul Broderick

Commissioner of State Revenue

CAPITAL IMP VALUE: \$6,500,000

SITE VALUE: \$6,500,000

AMOUNT PAYABLE: \$0.00



Notes to Certificates Under Section 95AA of the Taxation Administration Act 1997

Certificate No: 46915986

Power to issue Certificate

1. The Commissioner of State Revenue can issue a Property Clearance Certificate (Certificate) to an owner, mortgagee or bona fide purchaser of land who makes an application specifying the land for which the Certificate is sought and pays the application fee.

Amount shown on Certificate

- 2. The Certificate shows any land tax (including Vacant Residential Land Tax, interest and penalty tax) that is due and unpaid on the land described in the Certificate at the date of issue. In addition, it
 - Land tax that has been assessed but is not yet due,
 - Land tax for the current tax year that has not yet been assessed, and
 - Any other information that the Commissioner sees fit to include, such as the amount of land tax applicable to the land on a single holding basis and other debts with respect to the property payable to the Commissioner.

Land tax is a first charge on land

3. Unpaid land tax (including Vacant Residential Land Tax, interest and penalty tax) is a first charge on the land to which it relates. This means it has priority over any other encumbrances on the land, such as a mortgage, and will continue as a charge even if ownership of the land is transferred. Therefore, a purchaser may become liable for any such unpaid land tax.

Information for the purchaser

4. If a purchaser of the land described in the Certificate has applied for and obtained a Certificate, the amount recoverable from the purchaser cannot exceed the 'amount payable' shown. A purchaser cannot rely on a Certificate obtained by the vendor.

Information for the vendor

5. Despite the issue of a Certificate, the Commissioner may recover a land tax liability from a vendor, including any amount identified on this Certificate.

General information

- 6. A Certificate showing no liability for the land does not mean that the land is exempt from land tax. It means that there is nothing to pay at the date of the Certificate.
- 7. An updated Certificate may be requested free of charge via our website, if:
 - The request is within 90 days of the original Certificate's issue date, and
 - There is no change to the parties involved in the transaction for which the Certificate was originally requested.

For Information Only

LAND TAX CALCULATION BASED ON SINGLE OWNERSHIP Land Tax = \$103.725.00

Taxable Value = \$6,500,000

Calculated as \$24,975 plus (\$6,500,000 - \$3,000,000) multiplied by 2.250 cents.

Property Clearance Certificate - Payment Options

BPAY

Biller Code: 5249 Ref: 46915986

Telephone & Internet Banking - BPAY®

Contact your bank or financial institution to make this payment from your cheque, savings, debit or transaction account.

www.bpay.com.au

CARD



Ref: 46915986

Visa or Mastercard

Pay via our website or phone 13 21 61. A card payment fee applies.

sro.vic.gov.au/paylandtax



LAND INFORMATION CERTIFICATE (Section 229 LGA 1989) AND VALUATION CERTIFICATE (Section 13DJ VLA 1960)

Certificate No: 5421/2021 Assess No: 95818 Issue Date: 06-May-2021

Your Ref: 67805708:103223988:72581

ABN 21 762 977 945

This certificate provides information regarding valuation, rates, charges, other monies owing and any orders and notices made under the Local Government Act 1958, Local Government Act 1989 or under a local law or by law of the council and specified flood level by the council (if any).

This certificate is not required to include information regarding planning, building, health, land fill, land slip, other flooding information or service easements. Information regarding these matters may be available from the council or the relevant authority. A fee may be charged for such information.

SAI GLOBAL PROPERTY DIVISION PTY LTD PO BOX 5420 SYDNEY NSW 2001

| Title Details | 39-47 Camden Street, BALACLAVA VIC | 4883 528 3840 823 11468 134 1732 339 | Car Park-Open Air Lot 1 TP 696058T Lot 1 TP 707315V Lot 1 TP 702671Y Lot 1 TP 952966F | TP 702671Y Lot 1 TP 952967 | TP 70267

Level of Valuation Date: 01 Jan 2020 Valuation Effective Date: 01 Jul 2020

Site Value	Capital Improved Value	Net Annual Value				
\$6,500,000	\$6,500,000	\$325,000				

1 July 2020 to 30 June 2021

Levy for Year Ending 30 June 2021 – Due 15 Feb 2021		
General Rate Fire Services Property Levy Special Rate (if applicable) Waste Bin Charge (if applicable)	\$ \$ \$	0.00 4,201.50 0.00 0.00
Arrears and Additional Charges/Adjustments		
Arrears: Inc. General Rate, Interest, Legal Costs & Special Rate (if applicable) to 30 Jun 2020	\$	0.00
Current Interest as at 06 May 2021	\$	118.25
Current Legal Charges	\$	0.00
Less Rates and Payments		
Rebates (inc. \$50 Fire Services Property Levy Rebate, if eligible)	\$	0.00
Payments (subject to clearance)	\$	0.00
Refunds	\$	0.00
TOTAL DUE	\$	4,319.75

PLEASE NOTE: Any rates not paid by the due date will be subject to interest charges and / or legal action without further notice. Interest will accrue on overdue rates at a rate of 10%.

Important Note regarding Parking Permits: Not all residential properties are eligible for some parking permit types. As of 1 October 2002, Council's **No Parking Permit Policy** was extended to include all new residential developments where the number of households increased on a property, irrespective of the level of off street parking provided. For further information please visit www.portphillip.vic.gov.au/resident-visitor-foreshore-parking-permits.htm Assist on 03 9209 6777.

PEXA Payments Biller Code: 8672 Reference: 0500 0095 8184

Please email Notice of Acquisition to: rates@portphillip.vic.gov.au



LAND INFORMATION CERTIFICATE (Section 229 LGA 1989) AND VALUATION CERTIFICATE (Section 13DJ VLA 1960)

Certificate No: 5421/2021 Assess No: 95818 Issue Date: 06-May-2021

ABN 21 762 977 945

Specified Flood Level

There has been no specified flood level recorded for this property pursuant to the provisions of Section 229 of the *Local Government Act 1989*. Please note that this does not infer that the building or land is not in an area that is subject to flooding pursuant to Regulation 802 & 806 of the *Building Regulations 2006*.

Designated Flood Level/ Land Liable to Flooding

A Certificate issued pursuant to Regulation 326(2) of the *Building Regulations 2006* may be obtained from Councils Building Department. This Certificate will advise if the building or land is in an area that is liable to flooding within the meaning of Regulation 802 or is in an area of designated land or works within the meaning of Regulation 806 of the *Building Regulations 2006*. For further information contact the City of Port Phillip Building Department on (03) 9209 6253

Notices and Orders

The following notices and orders on the land with continuing application under the Local Government Act 1958, Local Government Act 1989 or under a Local Law or By-Law of the Council:

No Notices/Orders Applicable

Cultural and Recreation Lands Act 1963 The potential liability for rates under the Cultural and Recreational Land Act 1963	Total Liability: \$ NIL
Moneys owed under section 227 of the Local Government Act 1989 and for works under the Local Government Act 1958, Section 18 of the Subdivision Act 1988	Total Money Owed: \$ NIL
Potential Liability for Land to become Rateable under section 173 or 174A of the Local Government Act 1989	Total Liability: \$ NIL

Private Street scheme under the provisions of section 163 (7) of the Local Government Act 1989

The subject property has not been subject to a Private Street Scheme.

Disclaimer

After the issue of this certificate, Council may be prepared to provide up-to-date verbal information to the applicant about matters disclosed in this certificate, but if it does so, Council accepts no responsibility whatsoever for the accuracy of the verbal information given and no employee of the Council is authorised to bind Council by the giving of such verbal information.

Council will require a new certificate to be applied for at the expiry of 3 Months after the date of this Land Information Certificate.

This Certificate expires three (3) months from the date of issue.

For further information contact:

(03) 9209 6777

CHIEF FINANCIAL OFFICER
City of Port Phillip



INFORMATION STATEMENT

STATEMENT UNDER SECTION 158, WATER ACT 1989

SAI Global E-mail: property.certificates@saiglobal.com Statement for property: CAR PARK 39-47 CAMDEN STREET BALACLAVA 3183

REFERENCE NO.

10F//03871/41

YOUR REFERENCE

67805708:103223997

DATE OF ISSUE

03 MAY 2021

CASE NUMBER

38772248

1. Statement of Fees Imposed

The property is classified as a serviced property with respect to charges which as listed below in the Statement of Fees.

(a) By Other Authorities

(b) By South East Water

TOTAL UNPAID BALANCE

\$0.00

- Financial Updates (free service) are only available online please go to (type / copy the complete address shown below): https://secureapp.southeastwater.com.au/PropertyConnect/#/order/info/update
- * Please Note: if usage charges appear above, the amount shown includes one or more of the following:

Water Usage, Recycled Water Usage, Sewage Disposal, Fire Service Usage and Trade Waste Volumetric Fees.

Interest may accrue on the South East Water charges listed in this statement if they are not paid by the due date as set out in the bill.

- The total annual service fees and volumetric fees for water usage and sewerage disposal for each class of property are set out at <u>www.southeastwater.com.au</u>.
- Updates of rates and other charges will only be provided for up to six months from the date of this statement.
- If this property has recently been subdivided from a "parent" title, there may be service or other charges owing on the "parent" which will be charged to this property, once sold, that do not appear on this statement. You must contact us to see if there are any such charges as they may be charged to this property on sale and should therefore be adjusted with the owner of the parent title beforehand.
- If the property is sold, the vendor is liable to pay all fees incurred in relation to the property until the vendor gives South East Water a Notice of Disposition of Land required by the Water (Disposition of Land) Regulations 2010. Please include the Reference Number set out above in that Notice.
- Fees relating to the property may change from year-to-year in accordance with the Essential Service Commission's Price Determination for South East Water.

AUTHORISED OFFICER:

South East Water Information Statement Applications

PO Box 2268, Seaford, VIC 3198

MIKALA HEHIR GENERAL MANAGER CUSTOMER & COMMUNITY ENGAGEMENT



INFORMATION STATEMENT

STATEMENT UNDER SECTION 158, WATER ACT 1989

- Every fee referred to above is a charge against the property and will be recovered from a purchaser of the property if it is not paid by the vendor.
- Information about when and how outstanding fees may be paid, collected and recovered is set out in the Essential Services Commission's Customer Service Code, Urban Water Businesses.
- If this Statement only sets out rates and fees levied by Parks Victoria and Melbourne Water, the property
 may not be connected to South East Water's works. To find out whether the property is, or could be
 connected upon payment of the relevant charges, or whether it is separately metered, telephone 131 694.
- For a new connection to our water or sewer services, fees / charges will be levied.

2. Encumbrance Summary

Where available, the location of sewers is shown on the attached plan. Please ensure where manholes appear, that they remain accessible at all times "DO NOT COVER". Where driveways/paving is proposed to be constructed over easements for water supply/sewerage purposes, or within 1 metre of a South East Water asset, the owner will be responsible for all costs associated with any demolition and or re-instatement works, necessary to allow maintenance and or repair of the asset effected. Where changes to the surface levels requires maintenance shafts/holes to be altered, all works must be carried out by South East Water approved contractors only. For information call 131694. For all other works, prior consent is required from south East Water for any construction over easements for water supply/sewerage purposes, or within 1 metre of a South East Water asset.

To assist in identifying if the property is connected to South East Waters sewerage system, connected by a shared, combined or encroaching drain, it is recommended you request a copy of the Property Sewerage Plan. A copy of the Property Sewerage Plan may be obtained for a fee at www.southeastwater.com.au Part of the Property Sewerage Branch servicing the property may legally be the property owners responsibility to maintain not South East Waters. Refer to Section 11 of South East Waters Customer Charter to determine if this is the case. A copy of the Customer Charter can be found at www.southeastwater.com.au. When working in proximity of drains, care must be taken to prevent infiltration of foreign material and or ground water into South East Waters sewerage system. Any costs associated with rectification works will be charged to the property owner.

Melbourne Water provides main drainage services to this property, consistent with the standards that applied at the time Melbourne Water drainage system was constructed. In the event of a storm exceeding the design capacity of the underground drain /open drain, this property will be affected by overland flows. The estimated flood level for this property that has a probability of 1% in any one year is RL 6.06 metres to Australian Height Datum (AHD). A licensed surveyor should be engaged to determine the exact effect of the applicable flood level on the property. For any further information contact Melbourne Water on 9679-7517.

ENCUMBRANCE ENQUIRY EMAIL infostatements@sew.com.au

If no plan is attached to this Statement, South East Water is not aware of any works belonging to South East Water being present on the property.

If a plan is attached to this Statement, it indicates the nature of works belonging to South East Water, their approximate location, and the approximate location of any easement relating to those works.

Important Warnings

The map base for any attached plan is not created by South East Water which cannot and does not guarantee the accuracy, adequacy or completeness of any information in the plan, especially the exact location of any of South East Water's works, which may have changes since the attached plan was prepared. Their location should therefore be proven by hand before any works are commenced on the land.

AUTHORISED OFFICER:

South East Water Information Statement Applications

PO Box 2268, Seaford, VIC 3198

MIKALA HEHIR GENERAL MANAGER CUSTOMER & COMMUNITY ENGAGEMENT



INFORMATION STATEMENT

STATEMENT UNDER SECTION 158, WATER ACT 1989

Unless South East Water's prior written approval is obtained, it is an offence to cause any structure to be built or any filling to be placed on a South East Water easement or within 1 metre laterally of any of its works or to permit any structure to be built above or below any such area.

Any work that requires any South East Water manhole or maintenance shaft to be altered may only be done by a contractor approved by South East Water at the property owner's cost.

If the owner builds or places filling in contravention of that requirement, the owner will be required to pay the cost of any demolition or re-instatement of work that South East Water considers necessary, in order to maintain, repair or replace its asset.

This Statement does not include any information about current or outstanding consent issued for plumbing works on at the property.

3. Disclaimer

This Statement does not contain all the information about the property that a prospective purchaser may wish to know. Accordingly, appropriate enquiries should be made of other sources and information.

South East Water has prepared the information in this Statement with due care and diligence. It cannot and does not accept liability for any loss or damage arising from reliance on the information given, beyond the extent set out in section 155 of the Water Act 1989 and sections 18 and 29 of the Australian Consumer Law.

AUTHORISED OFFICER:

GENERAL MANAGER

CUSTOMER & COMMUNITY ENGAGEMENT

Information Statement Applications

PO Box 2268, Seaford, VIC 3198

South East Water

ASSET INFORMATION - SEWER & DRAINAGE South East :: :: Water Property: 39-47 CAMDEN STREET BALACLAVA 3183 Date: 03MAY2021 Case Number: 38772248 Scale in Metres DWARD 34 163125 39 36 74 2A 127 76 & 38 23 78 40 28 131 80 15A-15B 27 \$2& 2/82 46 29 31 8484 48 33 50 7 35 225 VC 101 1901 37 84 54 90 225 WC 157 1901 110 104 106 112 192 196 98 202 204 206-20808220 224 238A 2502 118-120 123 1331373922143145 120 159 151 38 WARNING: This plan is issued solely for the purpose of assisting you in identifying South East Water's and Melbourne Water's specified assets through further investigation only. It is not to be used for any other purpose, including to identify any other assets, property boundaries or dimensions. Accordingly, the location of all assets should be proven by hand on site prior to the commencement of any work. (Refer to attached letter for further details). Assets labelled AC may contain asbestos and therefore works on these assets must be undertaken in accordance with OH&S Regulations. Abandoned and currently unused assets are shown in orange. Title/Road Boundary Subject Property Maintenance Hole Proposed Title/Road Sewer Main & Property Connections Inspection Shaft Easement Direction of Flow <1.0> Offset from Boundary Melbourne Water Assets Natural Waterway Sewer Main Underground Drain Underground Drain M.H. Maintenance Hole Channel Drain

ASSET INFORMATION - WATER South East Property: 39-47 CAMDEN STREET BALACLAVA 3183 Date: 03MAY2021 Case Number: 38772248 Scale in Metres DWARD 34 765 39 36 ST 41 GOOI 2.76 225 MSCL 7/7/1975 38 & 38A 23 19 78 40 28 25 80 15A-15B 27 \$2& 2/82 46 29 3.3 31 8484 48 50 33 0,8 15C-15D 11/9 35 37 100 MSCL 76/04/1975 54 90 140 1104 106 125 CI 112 1/11/1912 AMDEN CL 206-20808 125 CICL 238A 1/11/1912 CARLISLE 123 150 MSCL 7-121 6/97/1976 159 38 WARNING: This plan is issued solely for the purpose of assisting you in identifying South East Water's and Melbourne Water's specified assets through further investigation only. It is not to be used for any other purpose, including to identify any other assets, property boundaries or dimensions. Accordingly, the location of all assets should be proven by hand on site prior to the commencement of any work. (Refer to attached letter for further details). Assets labelled AC may contain asbestos and therefore works on these assets must be undertaken in accordance with OH&S Regulations. Abandoned and currently unused assets are shown in orange **LEGEND** Title/Road Boundary Hydrant Subject Property Proposed Title/Road Water Main Valve Fireplug/Washout ~ 1.0 Offset from Boundary Easement Water Main & Services

South East

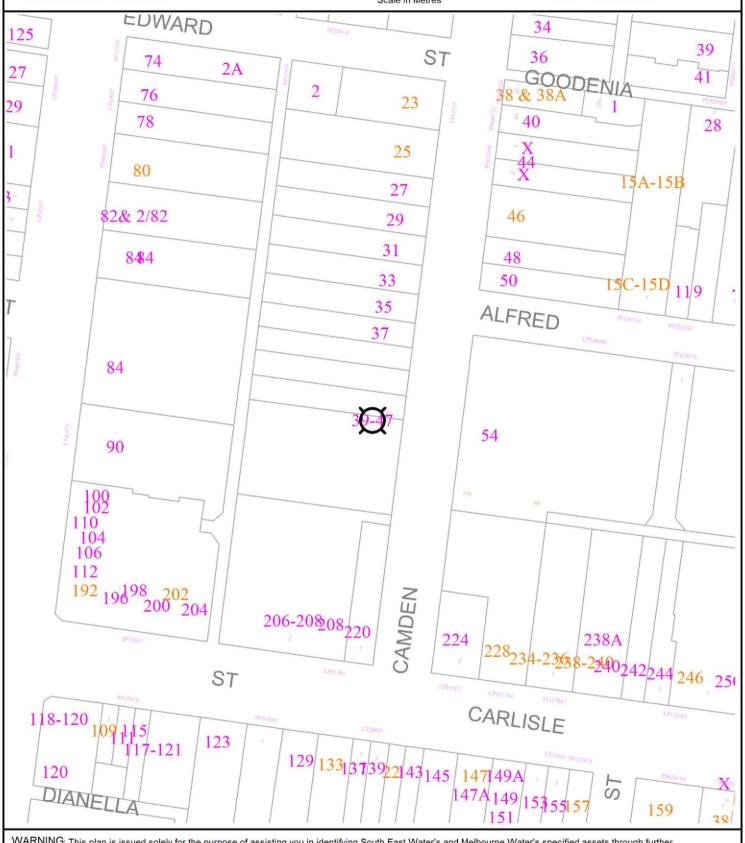
Case Number: 38772248

ASSET INFORMATION - RECYCLED WATER

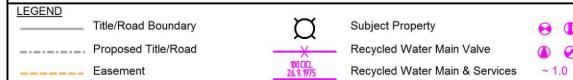
(RECYCLE WATER WILL APPEAR IF IT'S AVAILABLE)

Property: 39-47 CAMDEN STREET BALACLAVA 3183

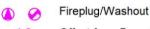
Date: 03MAY2021 Scale in Metres



WARNING: This plan is issued solely for the purpose of assisting you in identifying South East Water's and Melbourne Water's specified assets through further investigation only. It is not to be used for any other purpose, including to identify any other assets, property boundaries or dimensions. Accordingly, the location of all assets should be proven by hand on site prior to the commencement of any work. (Refer to attached letter for further details). Assets labelled AC may contain asbestos and therefore works on these assets must be undertaken in accordance with OH&S Regulations. Abandoned and currently unused assets are shown in orange.



Hydrant



Offset from Boundary

Your Ref: Enquiries to Building: Building Regulations 2018: 67805708:103223998:72657 (03) 9209 6253 Part 4 – Building Permits r51(1)

3 May 2021

SAI GLOBAL PROPERTY DIVISION PTY LTD PO BOX 5420 SYDNEY NSW 2001



ABN 21 762 977 945

Dear Sir/Madam,

RE: Building Information Details for 39-47 Camden Street, BALACLAVA VIC 3183 I refer to your property enquiry concerning the above property and according to our records no building approvals or Certificate of Occupancy/Final Inspection have been issued to the property in the last ten (10) years.

There are no outstanding building notices or orders for this property.

For enquiries please contact the Building Helpdesk on (03) 9209 6253.

For copies of plans and documents please contact the **Building Records Officer on (03) 9209 6242** (please note application charges apply).

Yours faithfully,

Bill Yannelis Municipal Building Surveyor

Note:

- 1. A Certificate of Occupancy is issued for the following building construction:
 - a) New Buildings
 - Total refurbishment's associated with a change of use of the building and where extensive alterations and additions have been carried out.
- 2. A Certificate of Occupancy is not issued for:
 - Minor alterations and additions and Tenancy fit outs.

Your Ref: Enquiries To: 67805708:103223999:72655

Our Reference:

(03) 9209 6253 1113/2014



7 May 2021

SAI GLOBAL PROPERTY DIVISION PTY LTD PO BOX 5420 SYDNEY NSW 2001

ABN 21 762 977 945

Dear Sir/Madam,

Re: Property Information Details for 39-47 Camden Street, BALACLAVA VIC 3183

Termite Area:	YES	Melbourne Water SBO1* or Flood Zone (Reg 153)	YES
Alpine Area:	NO	Council SBO2* Flood Zone (Reg 153)	NO
Sewered:	YES	Melbourne Water SBO3* or Flood Zone (Reg 153)	NO
Council Flood Zone (Reg 154)	NO	Council Flood Zone (Reg 153)	NO

*SBO – Special Building Overlay (the natural path that water follows when runoff from heavy rainfall exceeds the capacity of an underground drainage system under the responsibility of either Melbourne Water or Council).

A Town Planning Permit may need to be obtained for building works at this property. Confirmation of such requirements may be given by contacting Councils Planning Department on (03) 9209 6424.

For further information on flood or overlay details contact:

Melbourne Water enquiries:

131 722

City of Port Phillip Development & Drainage Engineer:

(03) 9209 6865

Additional information not specified above may require written owners consent and fee dependant on the request.

For enquiries, regarding this certificate please contact:

- Building Helpdesk on (03) 9209 6253.
- To apply for copies of plans and documents, please contact the Building Records Officer on (03) 9209 6242 or visit our website http://www.portphillip.vic.gov.au/.

Yours sincerely

Bill Yannelis

Municipal Building Surveyor

Asset Protection Permit

A builder must:

- obtain an Asset Protection Permit before carrying out the building work or allowing the building work to be carried out on (a) land; and
- not carry out or allow to be carried out building work on that land unless an Asset Protection permit has been obtained. (b)

Applications can be downloaded at http://www.portphillip.vic.gov.au/asset_protection_permit.html
Enquiries to be directed to: PH: 03 9209 6259 FAX: 03 9536 2745 EMAIL: devpermits@portphillip.vic.gov.au



Certificate No: 68001214

Matter Ref: 82708054

Client: Herbert Smith Freehills

Date: 12/05/2021

Roads Certificate



(命) PROPERTY DETAILS

Property Address: 39-47 Camden Street BALACLAVA VIC 3183

Title Particulars: Vol 4883 Fol 528; Vol 3840 Fol 823; Vol 1732 Fol 339; Vol 11468 Fol 134

Vendor: PORT PHILIP CITY COUNCIL

Purchaser: N/A



MUNICIPALITY

PORT PHILLIP



ADVICE OF APPROVED VICROADS PROPOSALS

VICROADS HAS NO APPROVED PROPOSAL REQUIRING ANY PART OF THE PROPERTY DESCRIBED IN YOUR APPLICATION. YOU ARE ADVISED TO CHECK YOUR LOCAL COUNCIL PLANNING SCHEME REGARDING LAND USE ZONING OF THE PROPERTY AND SURROUNDING AREA.

© SAI Global Pty Limited. All rights reserved. SAI Global and the SAI Global logo are the property of SAI Global Pty Limited.

Disclaimer: Refer to the Planning Certificate for details of land reserved in the Planning Scheme for Road Proposals. VicRoads have advised that investigative studies exist which may form part of information provided on VicRoads certificates.

EPA Priority Sites Register Extract



Client: Herbert Smith Freehills Client Ref: HS 82708054

DX: 240 Melbourne Certificate No: 67805708:103224001

Property Inquiry Details:

Street Address: 39-47 CAMDEN Street

Suburb: BALACLAVA

Map Reference: Melways Edition 39, Map No:58, Grid Letter: D, Grid Number: 11

Date of Search: 29/04/2021

Priority Sites Register Report:

A search of the Priority Sites Register for the above map reference, has indicated that this site is not listed on, and is not in the vicinity of a site listed on the Priority Sites Register at the date last notified by the EPA.

Important Information about the Priority Sites Register:

You should be aware that the Priority Sites Register lists only those sites for which:

- EPA has requirements for active management of land and groundwater contamination; or
- where EPA believes it is in the community interest to be notified of a potential contaminated site and this cannot be communicated by any other legislative means.

Where EPA has requirements for active management of land and/or groundwater, appropriate clean up and management of these sites is an EPA priority, and as such, EPA has issued either a: Clean Up Notice pursuant to section 62A, or a Pollution Abatement Notice (related to land and groundwater) pursuant to section 31A or 31B of the Environment Protection Act 1970 on the occupier of the site to require active management of these sites

The Priority Sites Register does not list all sites that are known to be contaminated in Victoria. A site should not be presumed to be free of contamination just because it does not appear on the Priority Sites Register.

Persons intending to enter into property transactions should be aware that many properties may have been contaminated by past land uses and EPA may not be aware of the presence of contamination. Municipal planning authorities hold information about previous land uses, and it is advisable that such sources of information also be consulted.

For sites listed on the Priority Sites Register, a copy of the relevant Notice, detailing the reasons for issue of the Notice, and management requirements, is available on request from EPA for \$8 per Notice.

For more information relating to the Priority Sites Register, refer to EPA information bulletin: Priority Sites Register (EPA Publication 735, December 2000). For a copy of this publication, copies of relevant Notices, of for more information relating to sites listed on the Priority Sites Register, please contact EPA as given below:

EPA Information Centre

200 Victoria Street, Carlton 3053

Tel: 1300 372 842 Email:foi@epa.vic.gov.au

The information contained in this Extract of the Priority Sites Register may not be used for resale or for the preparation of mailing lists or for direct marketing. Any contravention of this notice will result in immediate revocation of access (including future access) to information contained on the Priority Sites Register.

© Environment Protection Authority. This publication is copyright and the information contained within it is confidential to the Environment Protection Authority. No part may be reproduced by any process except in accordance with the provisions of the Copyright Act or pursuant to a written agreement or otherwise for the purposes of processing the property transaction for which the information was acquired.

The Environment Protection Authority does not warrant the accuracy or completeness of information in this Extract and any person using or relying upon such information does so on the basis that the Environment Protection Authority shall bear no responsibility or liability whatsoever for any errors, faults, defects or omissions in the information.

The information contained in this document has been sourced from the Environment Protection Authority who provides the Priority Sites Register information based only on the map reference entered when ordering this extract. Please ensure that you have used the correct edition of the directory and have entered the map reference correctly. SAI Global Property Division Pty Ltd does not warrant the accuracy or completeness of information provided by the EPA and therefore expressly disclaim liability arising from the use of this information.



CERTIFICATE

Pursuant to Section 58 of the Heritage Act 2017

SAI Global Property

CERTIFICATE NO: 48151373

PROPERTY ADDRESS:

39 - 47 CAMDEN STREET BALACLAVA

PARCEL DESCRIPTION:

Lot 1 TP696058T; Lot 1 TP702671Y; Lot 1 TP707315V

- The place or object is not included in the Heritage Register.
- 2. The place is not in a World Heritage Environs Area.
- 3. The place or object is not subject to an interim protection order.
- 4. A nomination has not been made for inclusion of the place or object in the Heritage Register.
- 5. The place or object is not being considered for inclusion in the Heritage Register.
- 6. The site is not included in the Heritage Inventory.
- 7. A repair order is not in force in respect of the place or object.
- There is not an order of the Supreme Court under Division 3 of Part 10 in force in respect of the place or object.
- There is not a Governor in Council declaration made under section 227 in force against the owner of the place or object.
- There is not a court order made under section 229 in force against a person in respect of the place or object.
- 11. There are no current proceedings for a contravention of this Act in respect of the place or object.
- 12. There has not been a rectification order issued in respect of the place or object.

Ainsley Thompson

Heritage Officer (Registry)

(as delegate for Steven Avery, Executive Director, Heritage Victoria, pursuant to the instrument of delegation)

DATED: 10 May 2021

Note: This Certificate is valid at the date of issue.

29 April 2021



6 Parliament Place East Melbourne VIC 3002

Email: conservation@nattrust.com.au Web: www.nationaltrust.org.au

T 03 9656 9818

Herbert Smith Freehills via SAI Global Property

c/- Dye & Durham Property Pty Ltd PO BOX A2151

SYDNEY SOUTH NSW 1235

Re: VOL 1732 FOLIO 339 VOL 3840 FOLIO 823 VOL 4883 FOLIO 528 VOL

11468 FOLIO 134, 39-47 CAMDEN STREET, BALACLAVA VIC 3183

Reference: 67805708:103224004

Dear Sir/Madam,

With reference to your recent enquiry, I write to advise that as of this date the above property is **not classified** by the National Trust.

Please note that the property may have been identified on the following statutory registers:

- Victorian Heritage Register—Heritage Victoria, Department of Environment, Land, Water and Planning https://www.heritage.vic.gov.au/ or 03 9938 6894
- Victorian Aboriginal Heritage Register—Department of Premier and Cabinet vahr@dpc.vic.gov.au or 1800 762 003
- Municipal planning controls—contact the Statutory Planning department of the **Shire** of **Port Phillip**
- World, National and Commonwealth Heritage Lists—Department of the Environment http://www.environment.gov.au/topics/heritage/heritage-places

For further information about classification on the National Trust Register visit: https://www.nationaltrust.org.au/services/heritage-register-vic/

For enquiries, please contact the National Trust Conservation & Advocacy Team on 03 9656 9818.

Yours faithfully,

Felicity Watson

Executive Manager - Advocacy

National Trust of Australia (Victoria)



From www.planning.vic.gov.au at 28 April 2021 07:35 PM

PROPERTY DETAILS

Address: 39-47 CAMDEN STREET BALACLAVA 3183 Lot and Plan Number: More than one parcel - see link below Standard Parcel Identifier (SPI): More than one parcel - see link below

Local Government Area (Council): PORT PHILLIP www.portphillip.vic.gov.au

Council Property Number: 199595

Planning Scheme - Port Phillip Planning Scheme: **Port Phillip**

Melway 2P H9 Directory Reference:

This property has 4 parcels. For full parcel details get the free Property report at Property Reports

UTILITIES

STATE ELECTORATES

SOUTHERN METROPOLITAN Rural Water Corporation: Legislative Council: **Southern Rural Water**

Melbourne Water Retailer: **South East Water** Legislative Assembly: CAULFIELD

Melbourne Water: Inside drainage boundary

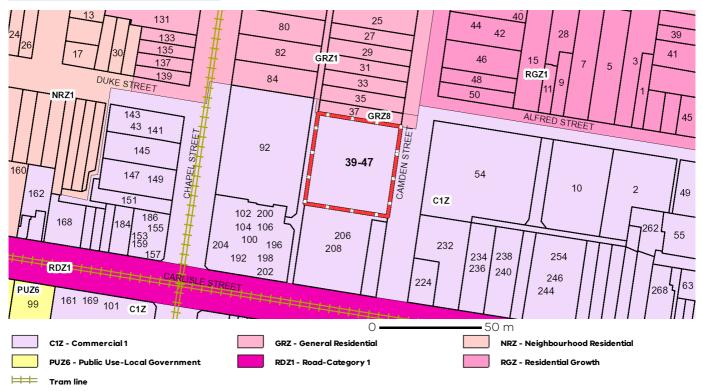
Power Distributor: **CITIPOWER**

View location in VicPlan

Planning Zones

COMMERCIAL 1 ZONE (C1Z)

SCHEDULE TO THE COMMERCIAL 1 ZONE (C1Z)



Note: labels for zones may appear outside the actual zone - please compare the labels with the legend.

Copyright ® - State Government of Victoria
Disclaimer: This content is provided for information purposes only. No claim is made as to the accuracy or authenticity of the content. The Victorian Government does not accept any liability to any person for the information provided.

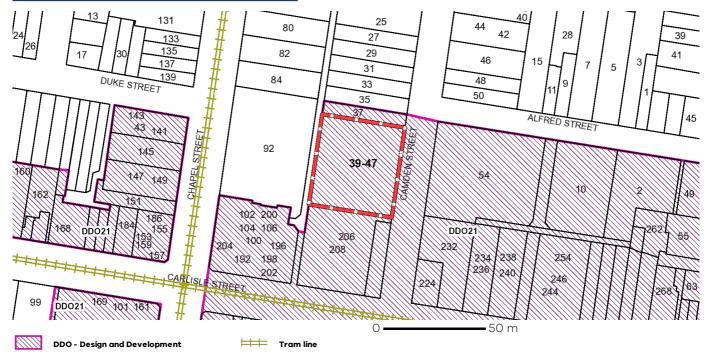
Read the full disclaimer at https://www2.delwp.vic.gov.au/disclaimer



Planning Overlays

DESIGN AND DEVELOPMENT OVERLAY (DDO)

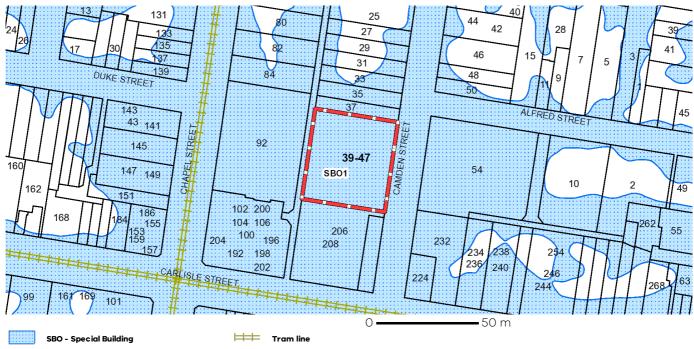
DESIGN AND DEVELOPMENT OVERLAY - SCHEDULE 21 (DDO21)



Note: due to overlaps, some overlays may not be visible, and some colours may not match those in the legend

SPECIAL BUILDING OVERLAY (SBO)

SPECIAL BUILDING OVERLAY - SCHEDULE 1 (SBO1)



Note: due to overlaps, some overlays may not be visible, and some colours may not match those in the legend

Copyright ® - State Government of Victoria
Disclaimer: This content is provided for information purposes only. No claim is made as to the accuracy or authenticity of the content. The Victorian Government does not accept any liability to any person for the information provided.

Read the full disclaimer at https://www2.delwp.vic.gov.au/disclaimer



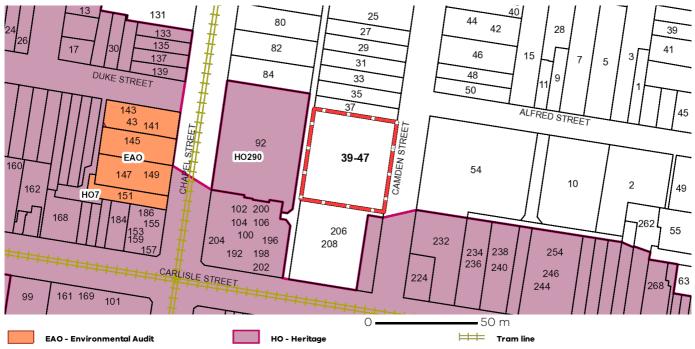
Planning Overlays

OTHER OVERLAYS

Other overlays in the vicinity not directly affecting this land

ENVIRONMENTAL AUDIT OVERLAY (EAO)

HERITAGE OVERLAY (HO)



Note: due to overlaps, some overlays may not be visible, and some colours may not match those in the legend

Further Planning Information

Planning scheme data last updated on 22 April 2021.

A planning scheme sets out policies and requirements for the use, development and protection of land. This report provides information about the zone and overlay provisions that apply to the selected land. Information about the State and local policy, particular, general and operational provisions of the local planning scheme that may affect the use of this land can be obtained by contacting the local council or by visiting https://www.planning.vic.gov.au

This report is NOT a Planning Certificate issued pursuant to Section 199 of the Planning and Environment Act 1987. It does not include information about exhibited planning scheme amendments, or zonings that may abut the land. To obtain a Planning Certificate go to Titles and Property Certificates at Landata - https://www.landata.vic.gov.au

For details of surrounding properties, use this service to get the Reports for properties of interest.

To view planning zones, overlay and heritage information in an interactive format visit https://mapshare.maps.vic.gov.au/vicplan

For other information about planning in Victoria visit https://www.planning.vic.gov.au

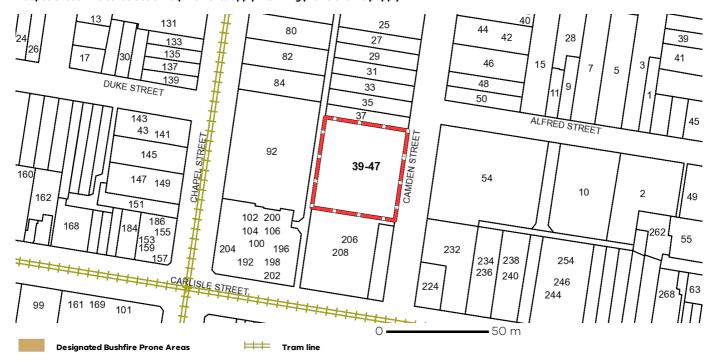
Copyright ® - State Government of Victoria
Disclaimer: This content is provided for information purposes only. No claim is made as to the accuracy or authenticity of the content. The Victorian Government does not accept any liability to any person for the information provided.

Read the full disclaimer at https://www2.delwp.vic.gov.au/disclaimer



Designated Bushfire Prone Areas

This property is not in a designated bushfire prone area. No special bushfire construction requirements apply. Planning provisions may apply.



Designated bushfire prone areas as determined by the Minister for Planning are in effect from 8 September 2011 and amended from time to time.

The Building Regulations 2018 through application of the Building Code of Australia, apply bushfire protection standards for building works in designated bushfire prone areas.

Designated bushfire prone areas maps can be viewed on VicPlan at https://mapshare.maps.vic.gov.au/vicplan or at the relevant local council.

Note: prior to 8 September 2011, the whole of Victoria was designated as bushfire prone area for the purposes of the building control system.

Further information about the building control system and building in bushfire prone areas can be found on the Victorian Building Authority website https://www.vba.vic.gov.au

Copies of the Building Act and Building Regulations are available from http://www.legislation.vic.gov.au

For Planning Scheme Provisions in bushfire areas visit https://www.planning.vic.gov.au

Copyright ® - State Government of Victoria
Disclaimer: This content is provided for information purposes only. No claim is made as to the accuracy or authenticity of the content. The Victorian Government does not accept any liability to any person for the information provided.

Read the full disclaimer at https://www2.delwp.vic.gov.au/disclaimer



SAI Global Property PO BOX 447 SOUTHBANK 3205

CERTIFICATE

Pursuant to Section 90 of the Catchment and Land Protection Act 1994

YOUR REF: 67805708		CERTIFICATE NO: 48151373		
This Certificate is issued for the following property:				
PROPERTY ADDRESS:		39 - 47 Camden Street, Balaclava		
PROPERTY DESCRIPTION:	Lot/Plan:	Lot 1 TP696058T,Lot 1 TP702671Y,Lot 1 TP707315V		
	Crown Description: Volume/Folio: Directory Reference:	4883/528 1732/339 3840/823 2P H9, 2P G9, 58 D11		
A regional catchment strategy applies to the land.		YES		
2. The land is in a special area.		No		
3. A special area plan applies to the land.		No		
4. A land use condition applies to the land.		No		
5. A land management notice is in force in relation to the land.		No		
6. A copy of the land management notice is attached.		No		

By Authority Secretary to the Department of Environment, Land, Water & Planning

DATED: 30/04/2021



Victorian Aboriginal Heritage Register – Advice as to the existence of records in relation to a nominated area of land.

Reference Number:					
29931					
SECTION 1 – Appli	cant Information				
Name of applicant:					
Mr SAIG Property					
Organisation:					
SAI Global					
Postal address:	Postal address:				
PO BOX 447 SOUTHBANK, VIC 3006					
SOUTHBANK					
VIC 3006					
Telephone number:	Email address:	Customer Reference No.			
1300 730 000	epropertysupport@saiglobal.com	67805708:103224016			
SECTION 2 – Land	Description (as provided by the app	licant)			
Subdivisional Reference		,			
1/TP707315V,1\tp702671Y,1/tp696058, 1\tp952966					
Crown References:					
Title References (Volum	Title References (Volume / Folio) :				
1732/339, 3840/823, 48	883/528, 11468/134				
Street Address:					
39-47 CAMDEN Street					
BALACLAVA VIC 3183					
Other description:					
Directory Reference:	Directory:				
	VicRoads				
SECTION 3 – Regis	stered Information				
5		aminated area of land?			
Are there any registere	d Aboriginal Places or Objects on the no	ominated area or land?	No		
Are there any other areas of cultural heritage sensitivity associated with the nominated area of land? (See over).			No		
Does the Register contain a record of a notified place (ie a place reported but not yet inspected) in relation to the nominated area of land?			No		
Does a stop order exist in relation to any part of the nominated area of land?			No		
Does an interim or ongoing protection declaration exist in relation to any part of the nominated			NI-		
area of land?			No		
Does a cultural heritage agreement or Aboriginal cultural heritage land management agreement exist in relation to any part of the nominated area of land?			No		

Signed: Date: 04/May/2021

Oona Phillips Senior Heritage Registrar Aboriginal Victoria

SECTION 4 – Terms & Conditions

Terminology

In these terms and conditions, the expressions "we", "us" and "our" are a reference to the Government of the State of Victoria, acting through Aboriginal Victoria, an agency of the Department of Premier and Cabinet.

Advice provided from the Register

Access to the information requested from the Register in the "Application for advice as to the existence of records in relation to a nominated area of land" form (the "Form") is subject to the discretion of the Secretary and the requirements of the Act.

The absence of records on the Register for a nominated area of land does not necessarily mean that the area is devoid of Aboriginal cultural heritage values. Applicants should be aware of the provisions of s.17 and s.24 of the *Aboriginal Heritage Act* 2006, which require the reporting of Aboriginal remains, Aboriginal places and objects discovered in Victoria. Applicants should also be aware that it is an offence under the *Aboriginal Heritage Act* 2006 to harm Aboriginal cultural heritage, for which significant penalties apply. This advice does not abrogate any requirement to prepare a Cultural Heritage Management Plan under the *Aboriginal Heritage Act* 2006.

Specific conditions of advice provided from the Register for an application under s.147

The Secretary, Department of Premier and Cabinet may refuse to provide any information to the Applicant if the provision of the information would be likely to endanger Aboriginal cultural heritage (refer to s.147 (4) of the Act).

Use of information

Information provided to the Applicant from the Register as a result of this application and for the land described in Section 2 ("Information") may only be used for the purposes nominated by the Applicant in the Form (and for no other purposes). The Information may not be on-sold or rebadged without our written permission.

Documents to be lodged with Registrar

Two copies (one of which must be in digital format) of any article, publication, report or thesis which relies on any Information provided to the Applicant must be lodged with the Registrar as soon as practicable after their completion.

Acknowledgment of source of Information

We must be acknowledged in any article, publication, report or thesis (including a newspaper article or display) which incorporates or refers to material supplied from the Register.

Copyright

We retain copyright in all materials for which legal title of the relevant organisation is clear. Apart from fair dealing for the purposes of private study, research, criticism or review, as permitted under the copyright legislation, and apart from uses specifically authorised by these terms and conditions, no part may be reproduced or reused for any commercial purposes whatsoever.

Specifically, and other than for the purposes of and subject to the conditions prescribed in the *Copyright Act* 1968 (Cth), you may not in any form or by any means adapt, reproduce, store, create derivative works, distribute, print, display, perform, publish or commercialise the Information without our written permission.

Disclaimer

The Information is provided for information purposes only. Except as expressly stated to the contrary, no claim is made as to the accuracy or authenticity of its content. The Information is provided on the basis that any persons having access to it undertake responsibility for assessing the relevance and accuracy of its content. We do not accept responsibility for any loss or damage, however caused (including through negligence) which you may directly or indirectly suffer in connection with your use of the Information, nor do we accept any responsibility for any such loss arising out of your use or reliance (or any other person's use or reliance) on the Information.

The disclaimer set out in these terms and conditions is not affected or modified by any of the other terms and conditions in these Terms and Conditions. Nevertheless, our disclaimer does not attempt to purport to exclude liability in relation to any term implied by law which cannot be lawfully excluded.

Indemnity

You agree to indemnify and hold us, our agents and employees, harmless from any claim or demand, made by any third party due to, or arising out of or in connection with, your breach of these terms and conditions, or your infringement of any rights of a third party, or the provision of any information to a third party.

Governing Law

These terms and conditions are governed by the laws in force in the State of Victoria, Australia.

Third Party Disclosure

Where the information obtained from the Register is provided to a third party, details of the above Terms and Conditions must also be provided.

Areas of Cultural Heritage Sensitivity

You can find out more about 'areas of Aboriginal Cultural Heritage Sensitivity' including maps showing these areas. at

https://w.www.vic.gov.au/aboriginalvictoria/heritage/planning-and-heritage-management-processes/planning-and-development-of-land.html