

Table of Contents

3 Site Analysis

Planning Controls

Site Context

Streetscape Analysis

Site History

11 **Design Response**

Heritage Analysis

Design Response

Program & Massing

Facade Articulation

Haritaga Analysia

Visualisations

Materials Palette

Visualisations

33 **Drawings**

Existing Drawings

Proposed Plans

Proposed Elevations

Proposed Sections

Typology Plans

Shadow Analysis

Development Summary

General Disclaimer

The information contained within this document is believed to be correct at the time of preparation, however is not guarranted. All recipients must rely on their own enquiries to satisfy themselves in all respects. Cera Stribley Pty Ltd accepts no damages, liabilities or costs, including legal costs of defence, arising from changes made by anyone other than Cera Stribley Pty Ltd or from the information contained herein without prior consent of Cera Stribley Pty Ltd.

Cera Stribley Pty Ltd does not accept any liability to any third party for the contents of this report

This report is not intended for use by any other person or for any other purpose.

All areas and dimensions included have been measured from plans (as per Property Council - Method of Measurement - Residential) produced at the feasibility stage of the design and are approximate and illustrative only.

Further development of the design, measurement and construction tolerances and/ or further client/authority/tenant requests will inevitably result in changes to these areas [which could involve significant reductions] and Cera Stribley Pty Ltd accepts no legal responsibility for any decision, commercial or otherwise, made on the basis of these areas.

The Copyright in this report belongs to Cera Stribley Pty Ltd.

A presentation from Cera Stribley Page 2

Site Analysis

A presentation from Cera Stribley

September 202

Page 3

Site Information

Existing Address

146-150 Bridport Street, Albert Park 3206

Site Area

972 sqm approx.

Site Frontage

20.1m Bridport St approx.20.2m Bevan St approx.

Local Council

Bayside

Council Property Number

199221 199222 186987



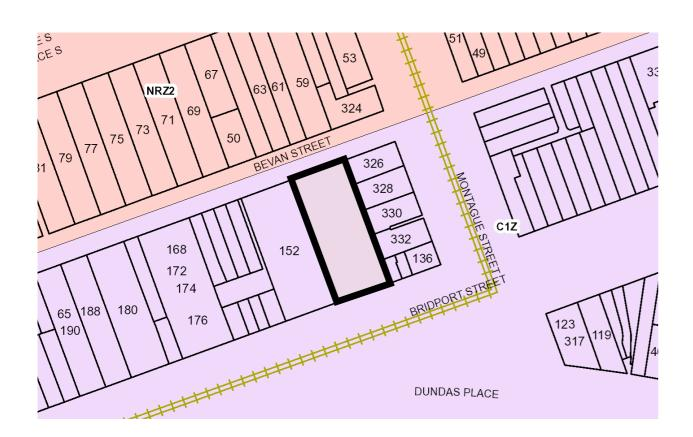
A presentation from Cera Stribley

Page 4

Planning Controls

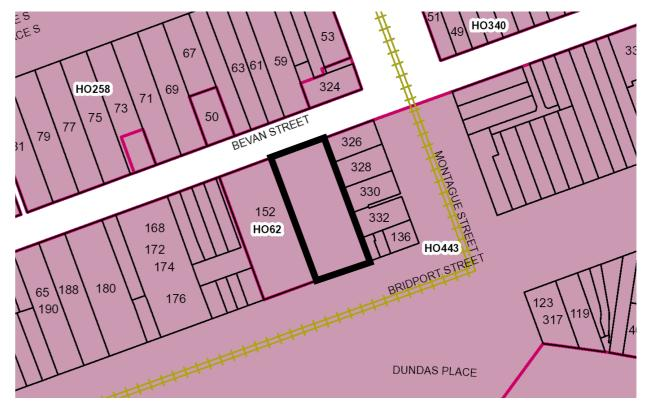
Planning Zone

Commercial 1 Zone (C1Z) Schedule to the Commercial 1 Zone (C1Z)



Heritage Overlays

Heritage Overlay (HO) Heritage Overlay - Schedule (HO443)



A presentation from Cera Stribley Page 5

Site Context

The site sits within the centre of Albert Park, 3km south-east of Melbourne's CBD.

The subject site is located within one of two major commercial centres in Albert Park with the number 1 tram line running along Bridport Street. Visitors often pass through this commercial hub on their way to Port Melbourne Beach, making it a lively and bustling main street in a vibrant, busy area.

The surrounding context retains a remarkable proportion of heritage buildings from various periods throughout history.

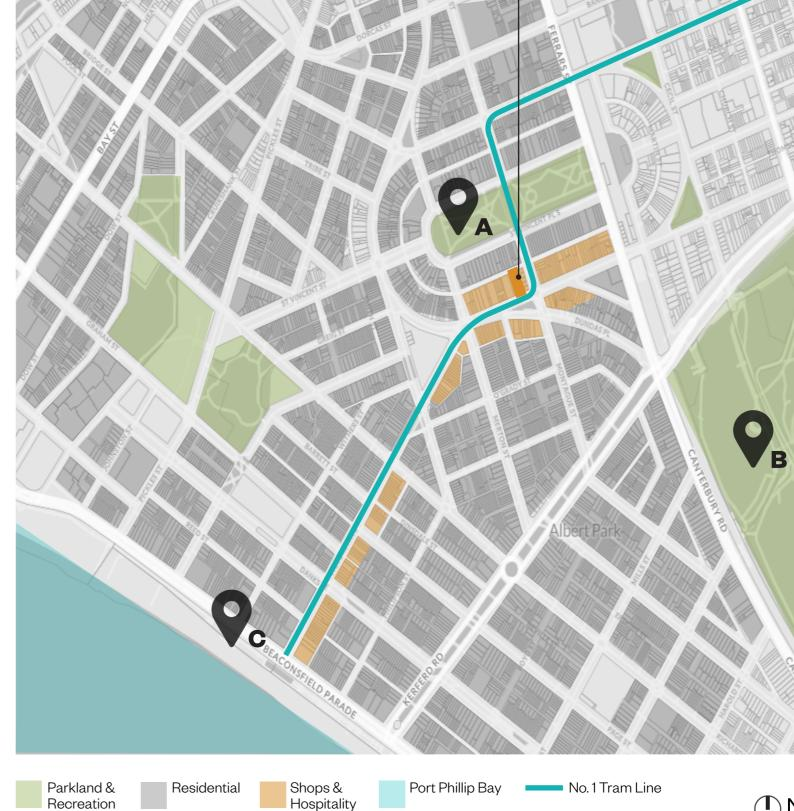
European development in Albert Park dates from the 1850s, spurred by the opening of the railway line. Expansion continued during the interwar period and the 1940s, and significant development occurred during the 1960s. The area has developed into a site of multi-generational architectural expressionism, featuring period homes and contemporary design interpretations.

St Vincent's gardens, located north of the subject site, are a historically important development in the area as Melbourne's first garden square in the 1850s. This typology was a catalyst for the terracelined streets that define the local character of Albert Park today.





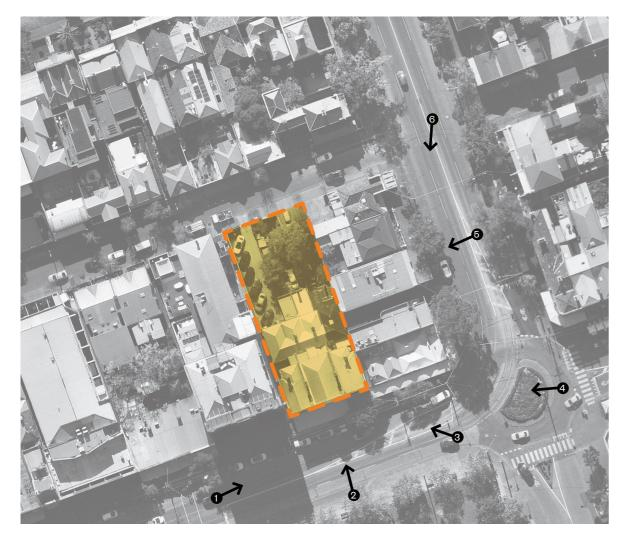




SUBJECT SITE 146-150 Bridport Street

(T) N

Views to Site



- 1 View from Bridport St (South West)
- 2 View from Bridport St (South)
- Wiew from Bridport St (South East)
- 4 View from intersection Bridport St / Ferras St
- 5 View from Montague St (East)
- 6 View from Montague St (North East)













A presentation from Cera Stribley

Page 7

Bridport Street Urban Character

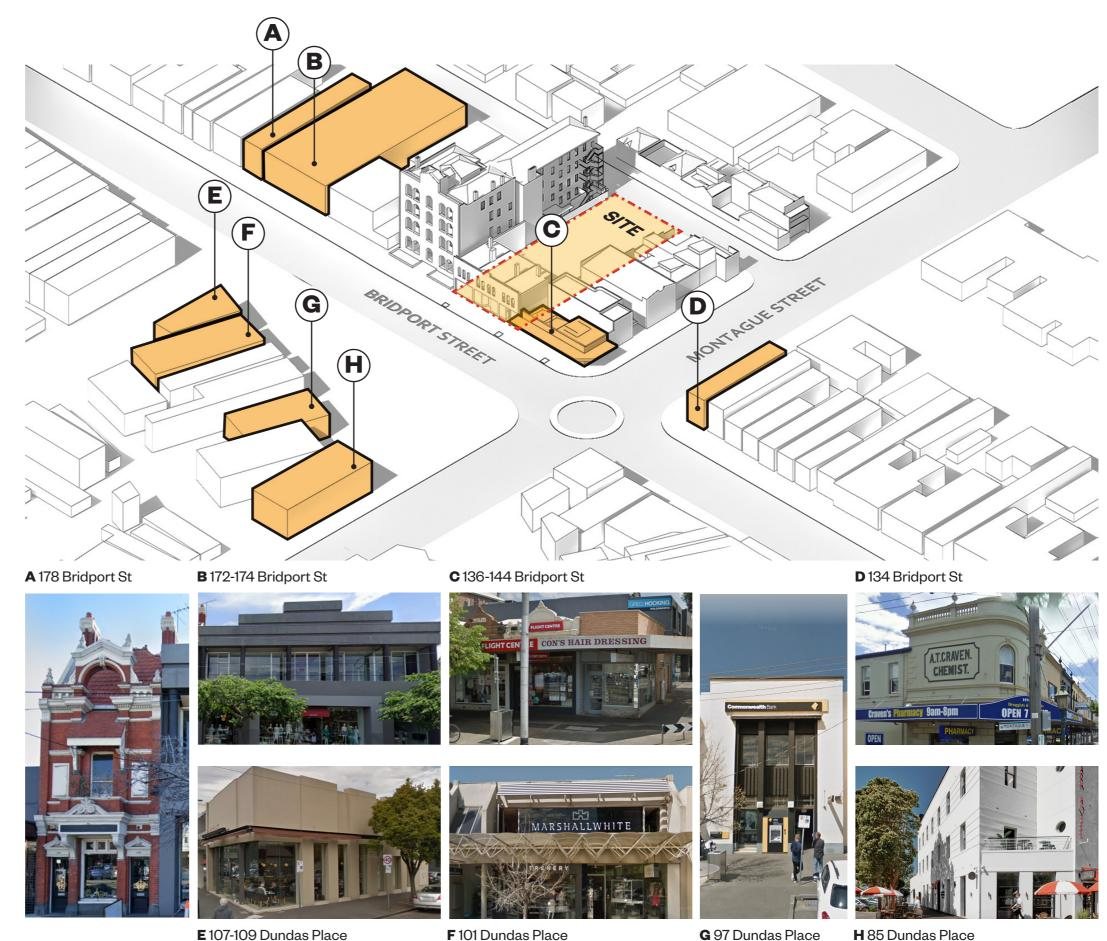
Bridport Street comprises a vibrant mix of small restaurants and eateries, boutique shops and professional services.

Albert Park's commercial spine runs from Port Melbourne Beach along Victoria Avenue, and along Bridport Street towards Albert Park Lake.

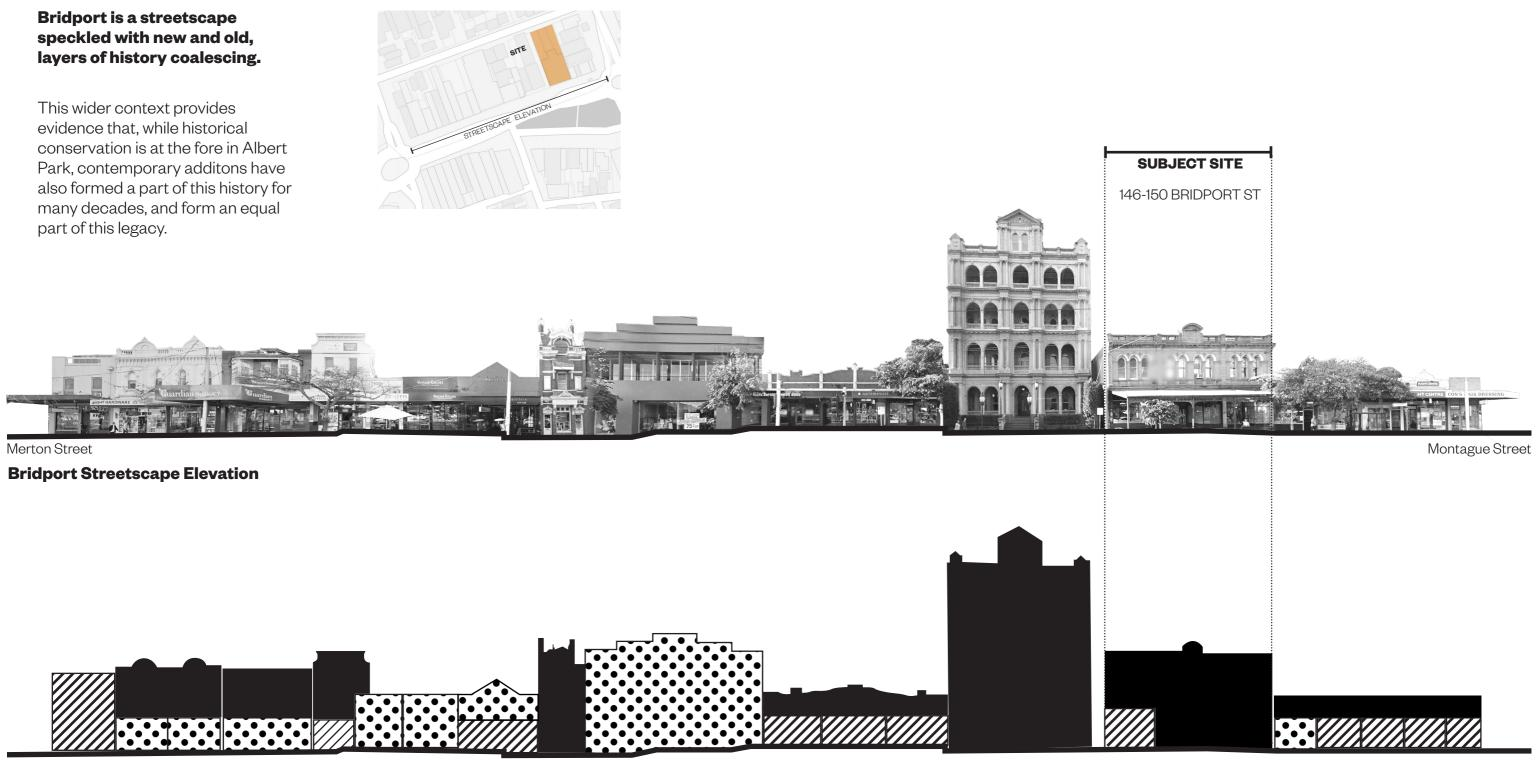
The urban fabric along this street is interwoven with various commercial offerings and building typologies, ranging from single-level storefronts, to double-storey dwellings, to corner pubs with seating areas spilling out into the street.

While the original heritage fabric in Albert Park remains incredibly intact, the street is also interspersed with more modern interventions that contribute to a rich layering of architectural styles along the streetscape.

The urban character of Bridport Street is defined by an eclectic mix of historical storefronts and contemporary additions, the combination of which has become the legacy of Bridport Street.




Bridport Street Existing Built Form



Merton Street

Streetscape Elevation | Layers of History

* From observations only.







Montague Street

Bridport Street History

Leisure, Luxury & Coffee Palaces

The historical context of Bridport Street is one of oppulence and splendour. The current retail offerings along the main retail streets today are high-end and boutique, but the original occupants of these heritage shopfronts took luxury to another level entirely.


The neighbouring property at 152 Bridport Street was one of Melbourne's original coffee palaces, established during the Temperance Movement, these magnificent buildings were an ode to all things luxury and leisure, dripping with ornamentation and incredible articulation.



Existing Heritage Facade at 146-150 Bridport Street



Melbourne Coffee Palace Drawings



Historical Coffee Palace at 152 Bridport Street



Page 10

Ornate Coffered Ceiling

A presentation from Cera Stribley


Design Response

A presentation from Cera Stribley


September 202

Page 11

Design Inspiration







Framing Heritage

The proposal will become a respectful backdrop to the existing heritage streetscape

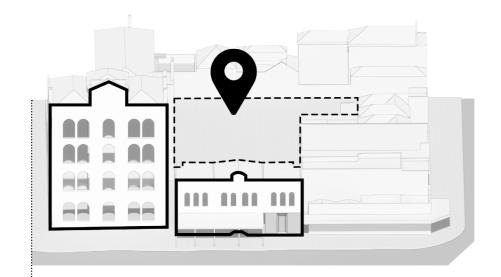
Contemporary Forms

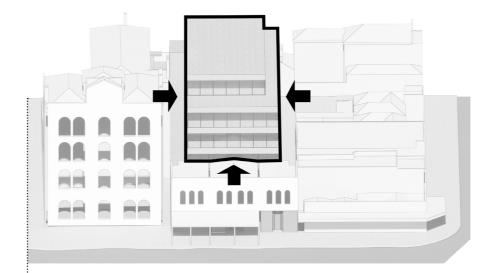
The design takes inspiration from the site's history but reconstructs these cues in a modern reinterpretation

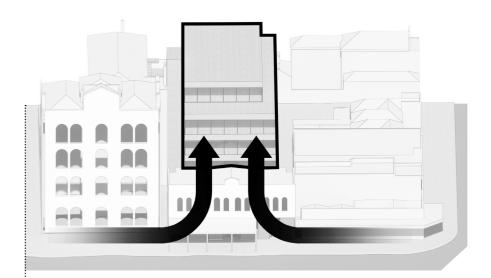
Contrasting Materiality

The proposed materiality will contrast with the existing rather than attempting an impossible imitation of original heritage features

Heritage Response







Heritage Advice

Historical Research & Investigation

"Encourage a contextual design approach ... where the alteration, addition on new development incorporates an interpretive design approach, derived through comprehensive research and analysis."

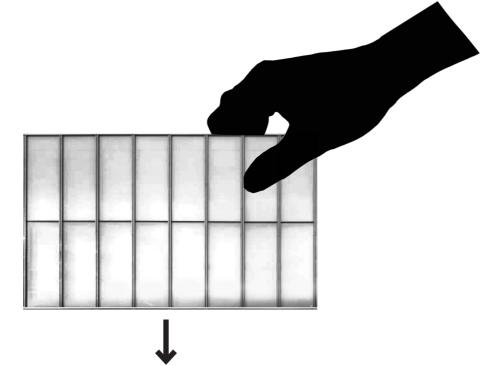
Setbacks Respectful of Heritage

"New development should sit comfortably and harmoniously integrate with the site and within the streetscape and not ... compete with the significance of the heritage place or streetscape character."

Reinterpretation of Existing Character

"This approach ... adds to the existing diversity and layering of styles through time. This layering is a defining feature in a number of areas and is therefore an important component of Port Phillip's heritage."

Design Response





Existing

The existing heritage structure is already a singular, complete form that sits within the streetscape as a discrete object



Addition

The proposed intervention is a simple rectilinear geometry that is dropped in behind existing facades as a new backdrop.

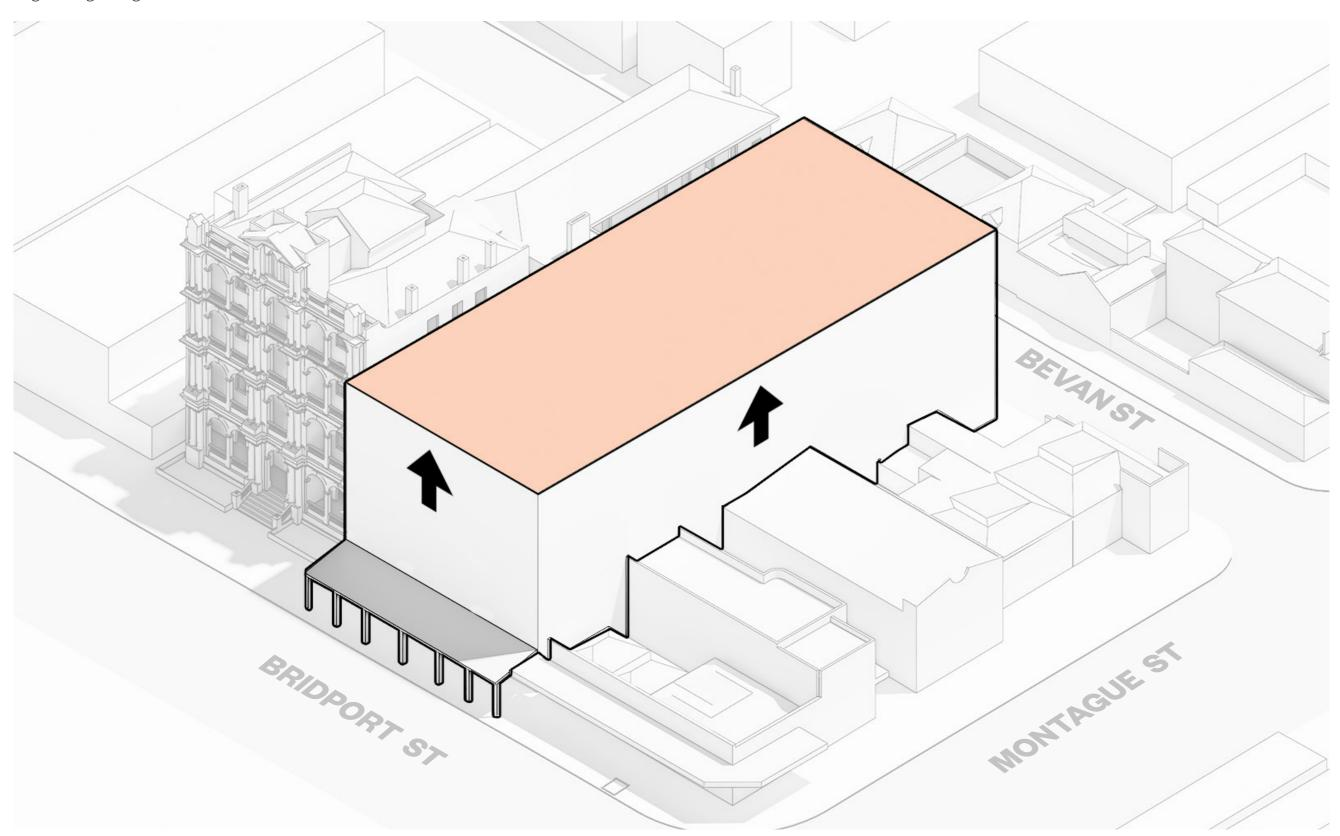


Withdrawal

Setbacks to the site boundary push the intervention further into the background, highlighting the heritage facade rather than detracting from it

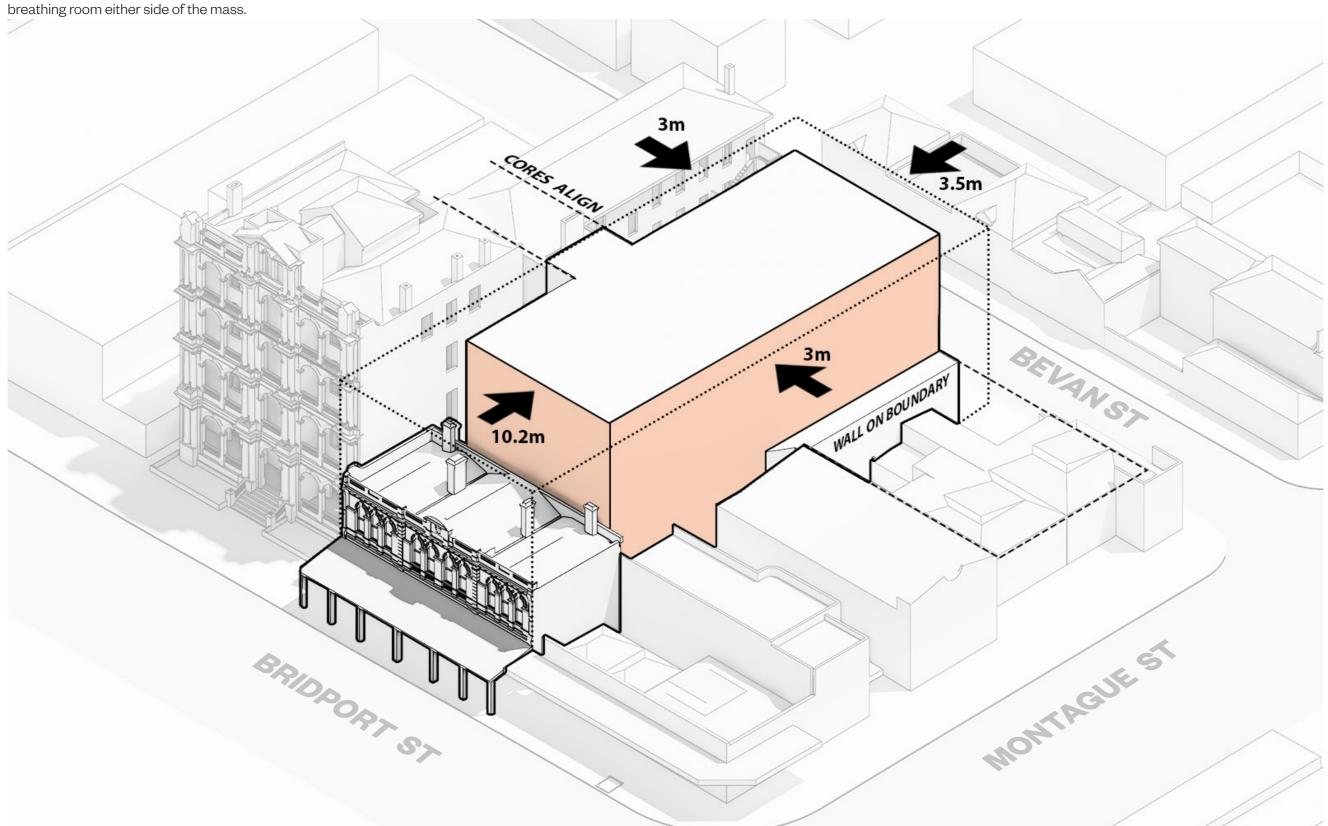
Initial Extrusion

Massing to align with existing heights along Bridport Street and not compete with neighbouring heritage structures



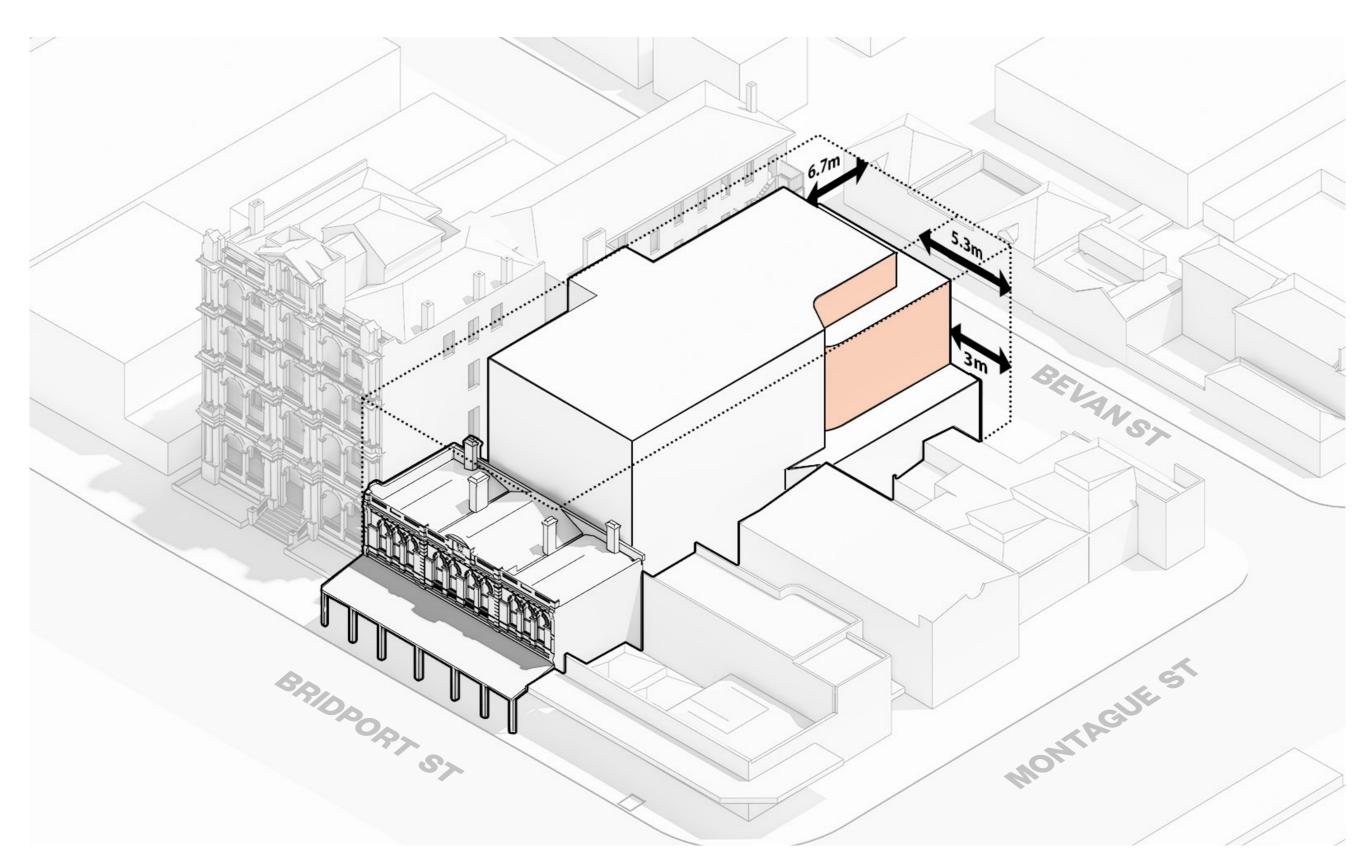
Heritage Setbacks

10.2 metre setback to Bridport Street to push proposed massing into background. 3m offsets from the east and west boundaries provide



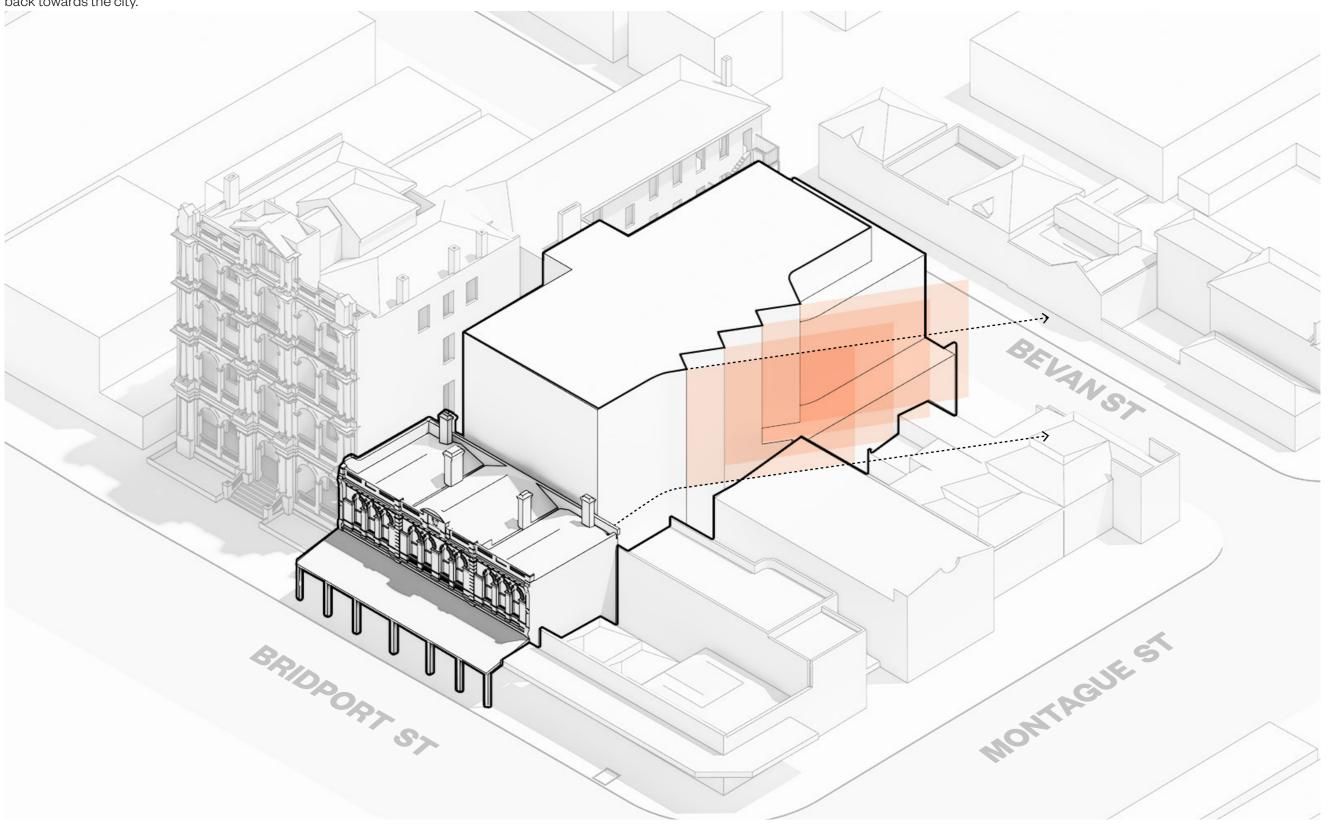
Upper Level Setbacks

Additional setbacks on the fourth level reduce the visible height from street level



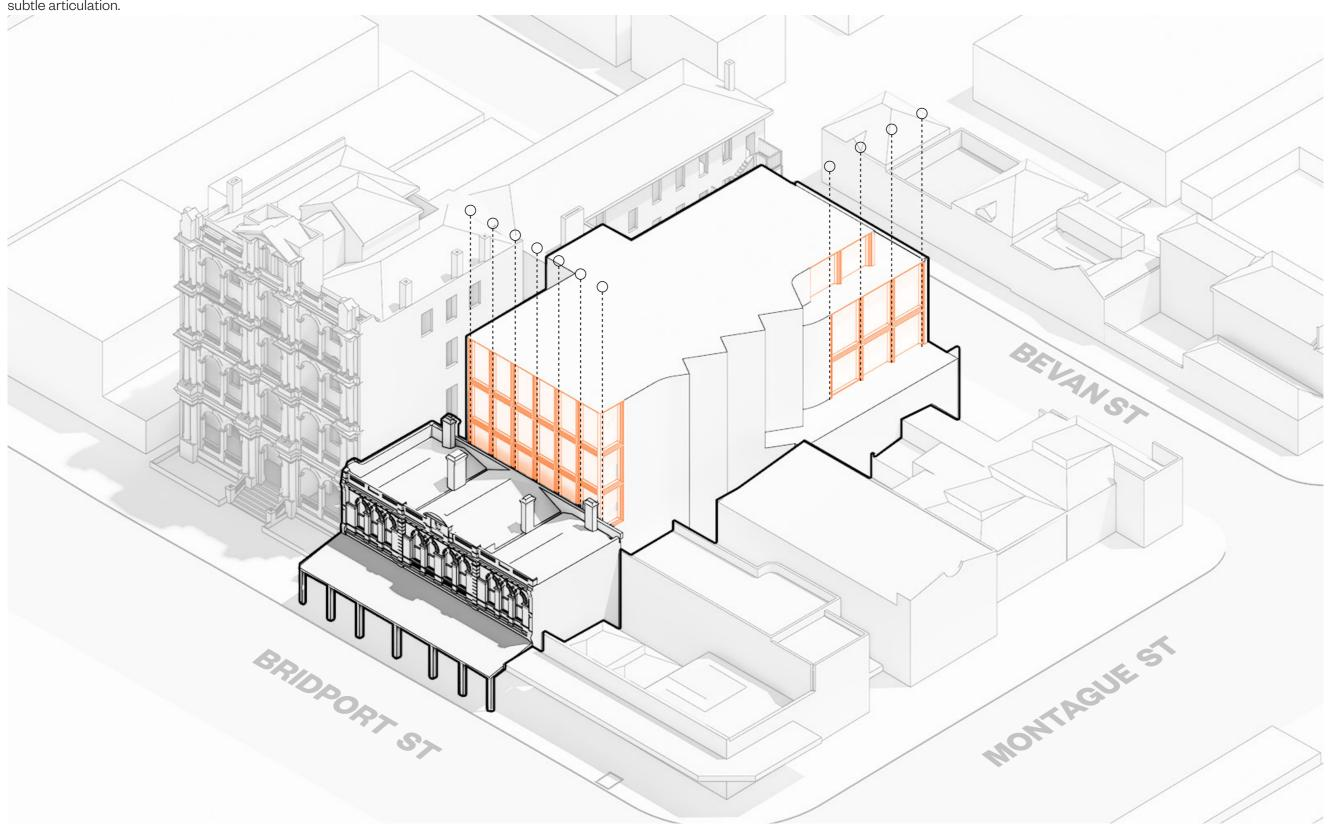
Introducing Sightlines

The eastern facade is reoriented towards the north, preventing overlooking of the neighbouring properties, and capitalising on northern views back towards the city.

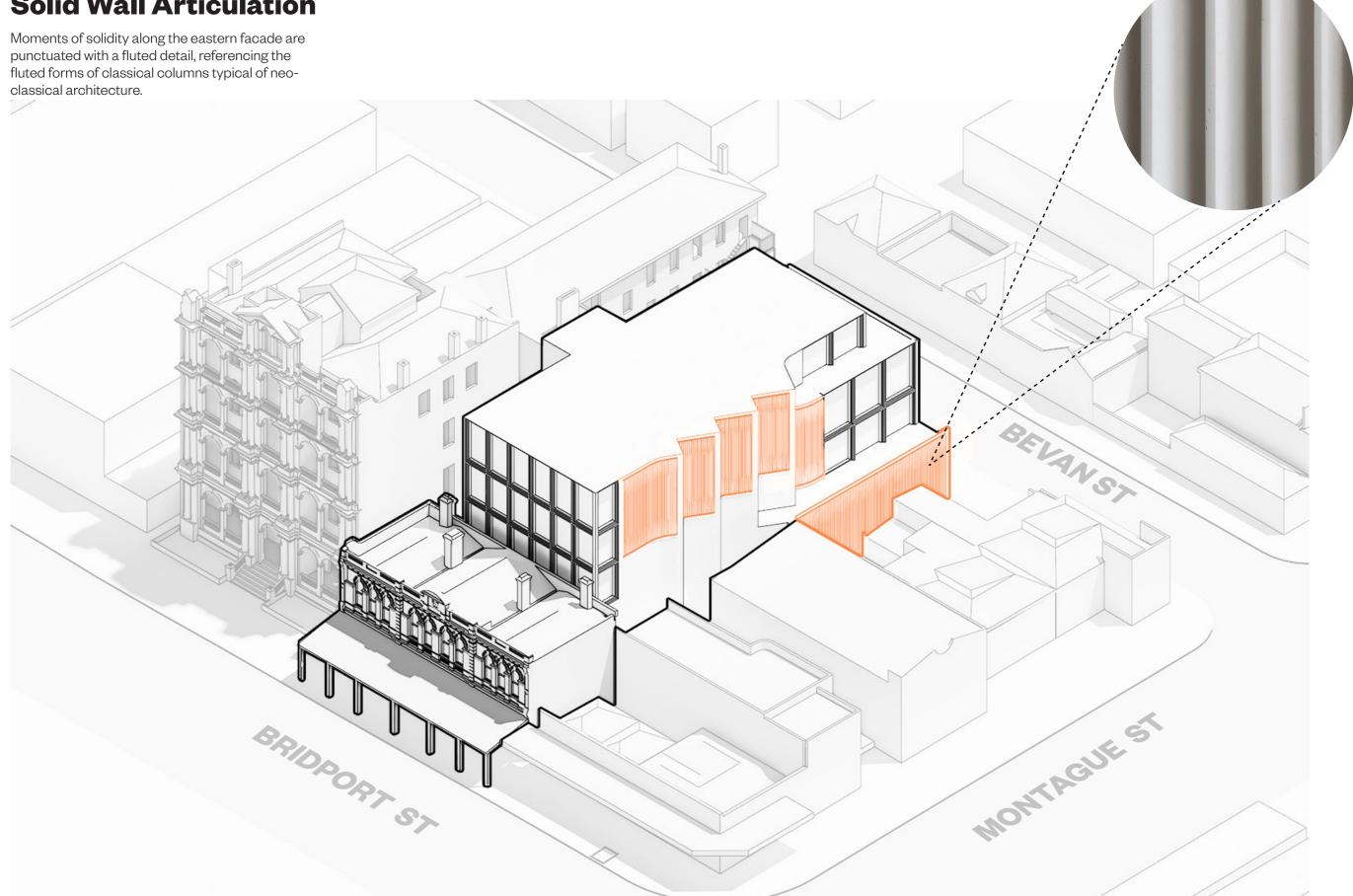


Classical Grid

The facade articulation takes cues from the classical proportions found along the streetscape, while introducing a contemporary feel with more subtle articulation.



Solid Wall Articulation



Landscaping

Landscaping is introduced along terraces to soften the rectilinear forms and provide further screening to the neighbouring buildings.





Facade Articulation

Fluted Facade

The facade takes inspiration from the fluted columns typical of the original heritage fabric in Albert Park. This motif is modernised in its application across the facade, providing textural intrigue and variation to the streetscape








A presentation from Cera Stribley

Page 22


Contemporary Articulation

Neoclassical Grid


The classic interiors of Melbourne's Boom era architecture was extremely ornate and textural. The contemporary reimagining begins with stripping back the applied ornamentation to a primary grid.



Highly Ornamental Coffered Ceiling



Stripping Back Applied Ornamentation



Primary Neo-Classical Grid

Visualisations