DRWG NO. DRWG TITLE  SITE - PROJECT NFORMATION  0008, PPA-A-01 DRAWING LIST  0008, PPA-A-01 NEIGHBOURHOOD + SITE DESCRIPTION  0008, PPA-A-02 NEIGHBOURHOOD + SITE ANALYSIS PLAN  0008, PPA-B-01 DESIGN RESPONSE  EXISTING DRAWINGS + DEMOLITION  0008, PPA-B-02 EXISTING GROUND FLOOR PLAN  0008, PPA-B-03 EXISTING FROM I (NORTH-WEST) ELEVATION  0008, PPA-B-04 EXISTING SIDE (SOUTH-WEST) ELEVATION  0008, PPA-B-05 EXISTING GROUND FLOOR PLAN  0008, PPA-B-06 EXISTING FROM I (NORTH-WEST) ELEVATION  0008, PPA-B-07 DEMOLITION  0008, PPA-B-08 DEMOLITION PLAN ROOP  0008, PPA-B-09 DEMOLITION PLAN ROOP  0008, PPA-B-01 DEMOLITION PLAN ROOP  0008, PPA-B-01 DEMOLITION PLAN ROOP  0008, PPA-B-01 PROPOSED SITE + ROOP PLAN  0008, PPA-D-01 PROPOSED SITE + ROOP PLAN  0008, PPA-D-03 PROPOSED SITE SITE ORD PLAN  0008, PPA-D-04 PROPOSED FROM I COOR PLAN  0008, PPA-D-05 PROPOSED FROM I COOR PLAN  0008, PPA-D-05 PROPOSED FROM I COOR PLAN  0008, PPA-D-06 PROPOSED FROM I COOR PLAN  0008, PPA-D-07 PROPOSED FROM I COOR PLAN  0008, PPA-D-08 PROPOSED FROM I COOR PLAN  0008, PPA-D-09 PROPOSED FROM I COOR	SCALE  NTS NTS 11:200@A3 11:200@A3 11:100@A3									
000E, PPA-A-01. NEIGHBOURH-OOD + SITE DESCRIPTION 000E, PPA-A-02. DESIGN RESPONSE  EXSTING DEAWINGS + DEMOLITION 000E, PPA-B-01. EXISTING SITE + ROOF PLAN 000E, PPA-B-01. EXISTING SITE + ROOF PLAN 000E, PPA-B-02. EXISTING FROM [NORTH-WEST] ELEVATION 000E, PPA-B-03. EXISTING FROM [NORTH-WEST] ELEVATION 000E, PPA-B-04. EXISTING SIDE [SOUTH-WEST] ELEVATION 000E, PPA-B-05. EXISTING SIDE [NORTH-EAST] ELEVATION 000E, PPA-B-06. EXISTING SIDE [NORTH-EAST] ELEVATION 000E, PPA-B-06. EXISTING SIDE [NORTH-EAST] ELEVATION 000E, PPA-B-07. DEMOLITION PLAN - ROOF 000E, PPA-B-08. DEMOLITION PLAN - GROUND FLOOR  PPA-D-01. PROPOSED SITE + ROOF PLAN 000E, PPA-D-01. PROPOSED SITE + ROOF PLAN 000E, PPA-D-01. PROPOSED SITE + ROOF PLAN 000E, PPA-D-01. PROPOSED SITE FLOOR PLAN 000E, PPA-D-	.NIS 11:200@A3 .11:200@A3 .11:00@A3 .11:100@A3									
COOR_PPADO: DRAWING LIST  COOR_PPAA-01: NEIGHBOURHOOD + SITE DESCRIPTION  COOR_PPADO: NEIGHBOURHOOD + SITE ANALYSIS PLAN  COOR_PPADO: DESIGN RESPONSE  EXISTING DRAWINGS + DEMOLITION  COOR_PPAB-01: EXISTING SITE + ROOF PLAN  COOR_PPAB-02: EXISTING GROUND FLOOR PLAN  COOR_PPAB-03: EXISTING SITE + ROOF PLAN  COOR_PPAB-03: EXISTING SITE + ROOF PLAN  COOR_PPAB-04: EXISTING SITE (SOUTH-ASIT) ELEVATION  COOR_PPAB-06: EXISTING SITE (SOUTH-ASIT) ELEVATION  COOR_PPAB-06: EXISTING SITE (SOUTH-FASI) ELEVATION  COOR_PPAB-01: PROPOSED SITE + ROOF PLAN  COOR_PPAD-01: PROPOSED SITE + ROOF PLAN  COOR_PPAD-02: PROPOSED SITE FLOOR PLAN  COOR_PPAD-04: PROPOSED SITE FLOOR PLAN  COOR_PPAD-04: PROPOSED SITE FLOOR PLAN  COOR_PPAD-04: PROPOSED SITE SITE OF PLAN  COOR_PPAD-04: PROPOSED WISH LAYOUT PLAN + STORM REPORT  COOR_PPAD-04: PROPOSED PRONIC (NORTH-WEST) ELEVATION	.NIS 11:200@A3 .11:200@A3 .11:00@A3 .11:100@A3									
COOR_PPA-A-01 NEIGHBOURHOOD + SITE DESCRIPTION COOR_PPA-A-02 DESIGN RESPONSE  EXISTING DRAWINGS + DEMOLITION COOR_PPA-B-01 EXISTING SITE + ROOF PLAN COOR_PPA-B-02 EXISTING FROM [NOTH-WEST] ELEVATION COOR_PPA-B-03 EXISTING FROM [NOSTH-WEST] ELEVATION COOR_PPA-B-03 EXISTING FROM [NOSTH-WEST] ELEVATION COOR_PPA-B-04 EXISTING SIDE [NOTH-EAST] ELEVATION COOR_PPA-B-05 EXISTING SIDE [NOTH-EAST] ELEVATION COOR_PPA-B-06 EXISTING SIDE [NOTH-EAST] ELEVATION COOR_PPA-B-07 EXISTING SIDE [NOTH-EAST] ELEVATION COOR_PPA-B-08 EXISTING SIDE [NOTH-EAST] ELEVATION COOR_PPA-B-01 DEMOLITION PLAN - GROUND FLOOR  FROPOSED DRAWINGS COOR_PPA-D-01 PROPOSED SITE + ROOF PLAN COOR_PPA-D-01 PROPOSED SITE + ROOF PLAN COOR_PPA-D-01 PROPOSED SITE + ROOF PLAN COOR_PPA-D-01 PROPOSED SITE FLOOR PLAN COOR_PPA-D-01 PROPOSED S	.NIS 11:200@A3 .11:200@A3 .11:00@A3 .11:100@A3									
COOR_PPA-B-01 EVERTING REPONSE  EXISTING DRAWINGS + DEMOUTION  COOR_PPA-B-01 EVESTING SITE + ROOF PLAN  COOR_PPA-B-02 EVESTING SITE + ROOF PLAN  COOR_PPA-B-03 EVESTING SITE + ROOF PLAN  COOR_PPA-B-04 EVESTING SITE + ROOF PLAN  COOR_PPA-B-04 EVESTING SITE + ROOF PLAN  COOR_PPA-B-05 EVESTING SITE + ROOF PLAN  COOR_PPA-B-06 EVESTING SITE   ROOF PLAN  COOR_PPA-B-07 EVESTING SITE   ROOF PLAN  COOR_PPA-B-08 EVESTING SITE   ROOF PLAN  COOR_PPA-B-09 EVESTING SITE   ROOF PLAN  COOR_PPA-B-01 DEMOLITION PLAN - GROUND FLOOR  PROPOSED DRAWINGS  COOR_PPA-D-01 PROPOSED SITE + ROOF PLAN  COOR_PPA-D-02 PROPOSED SITE + ROOF PLAN  COOR_PPA-D-03 PROPOSED SITE + ROOF PLAN  COOR_PPA-D-04 PROPOSED SITE + RO	11:00@A3 11:00@A3 11:100@A3									
EXISTING DRAWINGS + DEMOLITION  0008_PPA-8-01   EXISTING SITE + ROOF PLAN  0008_PPA-8-02   EXISTING GROUND FLOOR PLAN  0008_PPA-8-03   EXISTING GROUND FLOOR PLAN  0008_PPA-8-03   EXISTING GROUND FLOOR PLAN  0008_PPA-8-04   EXISTING FRONT (NORTH-WEST) ELEVATION  0008_PPA-8-05   EXISTING FROR (SOUTH-SEST) ELEVATION  0008_PPA-8-05   EXISTING FROR (SOUTH-SEST) ELEVATION  0008_PPA-8-10   DEMOLITION PLAN ROOF  0008_PPA-8-11   DEMOLITION PLAN GROUND FLOOR  PROPOSED DRAWINGS  0008_PPA-D-01   PROPOSED SITE + ROOF PLAN  0008_PPA-D-02   PROPOSED SITE ST FLOOR PLAN  0008_PPA-D-03   PROPOSED SITE ST FLOOR PLAN  0008_PPA-D-04   PROPOSED WIND LAYOUT PLAN STORM REPORT  0008_PPA-B-01   PROPOSED WIND LAYOUT PLAN STORM REPORT	1:100@A3									
COOR_PPA-B-01   EXISTING SITE + ROOF PLAN	1:100@A3									
COOR_PPA-B-01   EXISTING SITE + ROOF PLAN	11:00@A3 11:100@A3 11:100@A3 11:100@A3 11:100@A3 11:100@A3 11:100@A3 11:100@A3 11:100@A3 11:100@A3									
GOOR PPA-B-03 EXISTING GROUND FLOOR PLAN GOOR PPA-B-03 EXISTING FRONT (NORTH-WEST) ELEVATION GOOR PPA-B-04 EXISTING SIDE (SOUTH-WEST) ELEVATION GOOR PPA-B-05 EXISTING SIDE (SOUTH-WEST) ELEVATION GOOR PPA-B-06 EXISTING SIDE (NORTH-B-ST) ELEVATION GOOR PPA-B-07 DEMOLITION PLAN - ROOF GOOR PPA-B-01 DEMOLITION PLAN - GROUND FLOOR PROPOSED DRAWMIGS GOOR PPA-D-01 PROPOSED SITE + ROOF PLAN GOOR PPA-D-02 PROPOSED FRONT FLOOR PLAN GOOR PPA-D-03 PROPOSED FRONT FLOOR PLAN GOOR PPA-D-04 PROPOSED FRONT FLOOR PLAN GOOR PPA-D-04 PROPOSED FRONT FLOOR PLAN GOOR PPA-D-04 PROPOSED SITE + ROOF PLAN GOOR PPA-D-04 PROPOSED FRONT FLOOR PLAN GOOR PPA-D-05 PROPOSED FRONT FLOOR PLAN GOOR PPA-D-04 PROPOSED FRONT FLOOR PLAN GOOR PPA-D-04 PROPOSED FRONT FLOOR PLAN GOOR PPA-D-05 PROPOSED FRONT FLOOR PLAN GOOR PPA-D-06 PROPOSED FRONT FLOOR PLAN GOOR PPA-D-07 PROPOSED FRONT FLOOR PLAN GOOR PPA-D-01 PLAN G	11:00@A3 11:100@A3 11:100@A3 11:100@A3 11:100@A3 11:100@A3 11:100@A3 11:100@A3 11:100@A3 11:100@A3									
COOR_PPA-B-03 EXISTING FRONT [NORTH-WEST] ELEVATION  COOR_PPA-B-04 EXISTING SIDE [SOUTH-WEST] ELEVATION  COOR_PPA-B-05 EXISTING SIDE [SOUTH-WEST] ELEVATION  COOR_PPA-B-06 EXISTING SIDE [NORTH-REAST] ELEVATION  COOR_PPA-B-10 EXISTING SIDE [NORTH-REAST] ELEVATION  COOR_PPA-B-11 DEMOLITION PLAN - GROUND FLOOR  PROPOSED PRAWINGS  COOR_PPA-D-01 PROPOSED SITE + ROOF PLAN  COOR_PPA-D-02 PROPOSED GROUND FLOOR PLAN  COOR_PPA-D-03 PROPOSED SITE ST FLOOR PLAN  COOR_PPA-D-04 PROPOSED WILD FLOOR PLAN  COOR_PPA-D-04 PROPOSED WILD FAVOUT PLAN + STORM REPORT  COOR_PPA-D-01 PROPOSED WILD LAYOUT PLAN + STORM REPORT  COOR_PPA-D-01 PROPOSED WILD LAYOUT PLAN + STORM REPORT  COOR_PPA-D-01 PROPOSED WILD LAYOUT PLAN + STORM REPORT  COOR_PPA-D-01 PROPOSED FRONT [NORTH-WEST] ELEVATION	1:100@A3									
0008_PPA-B-04 EXISTING SIDE (SOUTH-MEST) ELEVATION 0008_PPA-B-05 EXISTING REAR (SOUTH-EAST) ELEVATION 0008_PPA-B-06 EXISTING SIDE (NORTH-EAST) ELEVATION 0008_PPA-B-10 DEMOLITION PLAN - ROOF 0008_PPA-B-11 DEMOLITION PLAN - GROUND FLOOR 0008_PPA-D-01 PROPOSED SITE + ROOF PLAN 0008_PPA-D-01 PROPOSED GROUND FLOOR PLAN 0008_PPA-D-02 PROPOSED GROUND FLOOR PLAN 0008_PPA-D-03 PROPOSED SITE ST FLOOP PLAN 0008_PPA-D-04 PROPOSED SITE ST FLOOP PLAN 0008_PPA-D-03 PROPOSED SITE ST FLOOP PLAN 0008_PPA-D-04 PROPOSED WIND LAYOUT PLAN + STORM REPORT	11:00@A3 11:100@A3 11:100@A3 11:100@A3 11:100@A3 11:100@A3 11:100@A3 11:100@A3									
0008_PPA-B-05 EXISTING REAR (SOUTH-EAST) ELEVATION 0008_PPA-B-06 EXISTING SIDE (NORTH-EAST) ELEVATION 0008_PPA-B-10 EXISTING SIDE (NORTH-EAST) ELEVATION 0008_PPA-B-11 DEMOLITION PLAN - GROUND FLOOR PROPOSED BRAWINGS 0008_PPA-D-01 - PROPOSED SITE - ROOF PLAN 0008_PPA-D-02 - PROPOSED GROUND FLOOR PLAN 0008_PPA-D-03 - PROPOSED GROUND FLOOR PLAN 0008_PPA-D-04 - PROPOSED WILD LAYOUT PLAN + STORM REPORT 0008_PPA-D-04 - PROPOSED WILD LAYOUT PLAN + STORM REPORT 0008_PPA-D-04 - PROPOSED WILD LAYOUT PLAN + STORM REPORT 0008_PPA-D-04 - PROPOSED WILD LAYOUT PLAN + STORM REPORT	1:100@A3 1:100@A3 1:100@A3 1:100@A3 1:100@A3 1:100@A3 1:100@A3 1:100@A3									
10008_PPA-B-06   EXISTING SIDE (NORTH-EAST) ELEVATION   10008_PPA-B-10   DEMOLITION PLAN - ROOF   10008_PPA-B-11   DEMOLITION PLAN - GROUND FLOOR   10008_PPA-D-01   PROPOSED SITE + ROOF PLAN   10008_PPA-D-02   PROPOSED GROUND FLOOR PLAN   10008_PPA-D-03   PROPOSED SITE ST FLOOR PLAN   10008_PPA-D-04   PROPOSED WISUD LAYOUT PLAN + STORM REPORT   10008_PPA-D-04   PROPOSED WISUD LAYOUT PLAN + STORM REPORT   10008_PPA-B-01   PROPOSED WISUD LAYOUT PLAN + STORM REPORT   10008_PPA-B-01   PROPOSED FRONT (NORTH-WEST) ELEVATION   10008_PPA-B-01   PROPOSED FRONT (NORTH-WEST)   10008_PPA-B-01   PROPOSED FR	1:100@A3 1:100@A3 1:100@A3 1:100@A3 1:100@A3 1:100@A3 1:100@A3									
0008_PPA-E-10 - DEMOLITION PLAN - ROOF 0008_PPA-B-11 - DEMOLITION PLAN - GROUND FLOOR PROPOSED DRAWINGS 0008_PPA-D-01 - PROPOSED SITE + ROOF PLAN 0008_PPA-D-02 - PROPOSED GROUND FLOOR PLAN 0008_PPA-D-03 - PROPOSED FRONT FLOOR PLAN 0008_PPA-D-04 - PROPOSED WSUD LAYOUT PLAN + STORM REPORT 0008_PPA-E-01 - PROPOSED WSUD LAYOUT PLAN + STORM REPORT	1:100@A3 1:100@A3 1:100@A3 1:100@A3 1:100@A3 1:100@A3									
PROPOSED DRAWINGS  O008_PPA-D-01 PROPOSED SITE + ROOF PLAN  O008_PPA-D-02 PROPOSED GROUND FLOOR PLAN  O008_PPA-D-03 PROPOSED GROUND FLOOR PLAN  O008_PPA-D-04 PROPOSED FIRST FLOOR PLAN  O008_PPA-D-04 PROPOSED WIND LAYOUT PLAN + STORM REPORT  O008_PPA-D-04 PROPOSED WIND LAYOUT PLAN + STORM REPORT  O008_PPA-D-01 PROPOSED FRONT (NORTH-WEST) ELEVATION	1:100@A3 1:100@A3 1:100@A3 1:100@A3 1:100@A3									
PROPOSED DRAWINGS  0008_PPA-D-01   PROPOSED SITE + ROOF PLAN 0008_PPA-D-02   PROPOSED GROUND I FLOOR PLAN 0008_PPA-D-03   PROPOSED HIST FLOOR PLAN 0008_PPA-D-04   PROPOSED HIST FLOOR PLAN 0008_PPA-D-04   PROPOSED WSUD LAYOUT PLAN + STORM REPORT 0008_PPA-E-01   PROPOSED FRONT (NORTH-WEST) ELEVATION	::100@A3 :::100@A3 :::100@A3 :::100@A3									
0008_PPA-D-01 PROPOSED SRIE + ROOF PLAN 0008_PPA-D-02 PROPOSED GROUND FLOOR PLAN 0008_PPA-D-03 PROPOSED FRST FLOOR PLAN 0008_PPA-D-04 PROPOSED WSUD LAYOUT PLAN + STORM REPORT 0008_PPA-E-01 PROPOSED FRONT (NORTH-WEST) ELEVATION	:1:100@A3 :1:100@A3 :1:100@A3 :1:100@A3								 	 
0008_PPA-E-01 PROPOSED GROUND FLOOR PLAN 0008_PPA-D-03 PROPOSED FRST FLOOR PLAN 0008_PPA-D-04 PROPOSED WSUD LAYOUT PLAN + STORM REPORT 0008_PPA-E-01 PROPOSED FRONT (NORTH-WEST) ELEVATION	1:100@A3 1:100@A3 1:100@A3 1:100@A3							 	 	 
0008_PPA-D-03 : PROPOSED FIRST FLOOR PLAN 0008_PPA-D-04 : PROPOSED WSUD LAYOUT PLAN + STORM REPORT 0008_PPA-E-01 : PROPOSED FRONT (NORTH-WEST) ELEVATION	1:100@A3 1:100@A3 1:100@A3							 	 	 
0008_PPA-D-04 PROPOSED WSUD LAYOUT PLAN + STORM REPORT 0008_PPA-E-01 PROPOSED FRONT (NORTH-WEST) ELEVATION	1:100@A3							 	 	 
0008_PPA-E-01 PROPOSED FRONT (NORTH-WEST) ELEVATION	1:100@A3	ir								
0008_PPA-E-01 PROPOSED FRONT (NORTH-WEST) ELEVATION	1:100@A3							 		 
0008_PPA-E-02 : PROPOSED SIDE (SOUTH-WEST) ELEVATION	11.1000.0							 	 	 
	[1:100@A3]			City of Poi Advertise	rt Phillip			 	 	 
0008_PPA-E-03 PROPOSED REAR (SOUTH-EAST) ELEVATION	1:100@A3			A divortico	d Dlan			 	 	 
0008_PPA-E-04 ; PROPOSED SIDE (NORTH-EAST) ELEVATION	1:100@A3			Auvertise	u Plair			 	 	 
l	1 1		Planning	Application N No. of Page	No. PDPL/00	0842/202	2	 	 	 
0008_PPA-F-01 : PROPOSED SECTION AA	1:100@A3			No. of Dago	e: 1 of 27			 	 	 
0008 PPA-S-01 SHADOW DIAGRAMS - 22nd SEPTEMBER - 9am + 1	0am 1:200@A3			IND. UI Faye	:SIUIZ			 	 	 
0008_PPA-S-02 SHADOW DIAGRAMS - 22nd SEPTEMBER - 11am +		· · · · · · · · · · · · · · · · · · ·						 	 	 
0008_PPA-S-03 :SHADOW DIAGRAMS - 22nd SEPTEMBER - 1pm + 2	pm 1:200@A3							 	 	 
0008_PPA-S-04 SHADOW DIAGRAMS - 22nd SEPTEMBER - 3pm	1:200@A3							 	 	 
0008_PPA-Z-01 DETAILED FRONT (NORTH-WEST) ELEVATION	1:25@A3							 	 	 
0008_PPA-Z-02 EXTERNAL FINISHES SCHEDULE	NTS							 	 	 
·····								 	 	 
;								 	 	 
ļ								 	 	 
······································								 	 	 
·····								 	 	 

DATE ISSUE REVISIONS
28.11.22 A FOR PLANNING PERMIT
23.01.23 B FOR PLANNING PERMIT - RFI

PROJECT	DRAWING	PROJECT NO.	DRAWN
126 ALBERT ST, PORT MELBOURNE FOR NICHOLE PROVATAS + NIFLS HEYVAERT	DRAWING UST	0008	GM
TORTHOHOLE ROTATION THEOTIC PACE		SCALE@A3	CHECKED
STUDIO ARKIVE	PRIOR TO THE COMMENCEMENT OF WORK, SURVEY AND VERIFY ALL GRIDWINS CHECK ALL DIMENSIONS ON SITE	NTS	GM
AUDIO ARKIVE Morrisotte NSW 2004 ph; [02] 9550 0184 ent: heliostauchostive.com Normonded Architect G McGowon NSW ARB #9784, VIC ARB #19677	USE REGIED DIMENSIONS CHILL DO NOT SCALE COMPLY WITH RELEVANT AUTHORIPS REQUIREMENTS COMPLY WITH ALL RELEVANT AUSTRALIAN COMPLY WITH ALL RELEVANT AUSTRALIAN SANDARDS COPPRIGHT N. ALL DOCUMENTS AND DRAWNING PREPARED BY STUDIO ARKINE	DWG NO. PPA-A-00	ISSUE B



144 + 140 ALBERT STREET.

A RESIDENTIAL DIVELIENS OF HERITAGE CHARACTER WITH A REAR TWO-STOREY EXTENSION ADJACENT TO A CONTEMPORRY TWO-STOREY DWELLING.



CORNER OF ALBERT ST + UNION ST.

A CONTEMPORARY 2-STOREY DEVELOPMENT THAT CONTRIBUTES TO THE DIVERSE CHARACTER OF THE STREETSCAPE.



49 + 51 ALFRED STREET.

A RESIDENTIAL DWELLING OF HERITAGE CHARACTER WITH A REAR TWO-STOREY EXTENSION ADJACENT TO A CONTEMPORARY TWO-STOREY DWELLING.







191 ALBERT STREET
A RESIDENTIAL DWELLING OF HERITAGE CHARACTER WITH A REAR HRST FLOOR ADDITION. A COMMON TYPOLOGY A LONG ALBERT STREET AND THE SURROUNDING NEIGHBOURHOOD.



8 CLAY STREET,
LOCATED AT THE BEAR OF THE SUBJECT STE. AN ECLECTIC SPICK + TLED TWO-STOREY DWELLINGWHICH CONTRIBUTES TO THE DIVERSE STREETSCAPE + NEIGHBOURHOOD. ITS NORTH-EAST PARAPET
WALL DEFINES HE REAR BOUNDARY OF THE SUBJECT STE.



CORNER OF UNION ST + ALFRED ST.

THE "PORT MEIBOURNE URBAN GREEN HOUSE, IS A UNIQUE DWELLING CONSTRUCTED FROM RAIN WATER TANKS AND LOCATED WITHIN CLOSE PROXIMITY TO THE SUBJECT SITE.

City of Port Phillip Advertised Plan Planning Application No. PDPL/00842/2022



	PROJECT	DRAWING	PROJECT I
	126 ALBERT ST, PORT MELBOURNE FOR NICHOLE PROVATAS + NIFLS HEYVAERT	NEIGHBOURHOOD + SITE DESCRIPTION	0000
1	FOR NICHOLE PROVATAS # NIELS RETVAERT		SCALE@A:
)	STUDIO ARKIVE	PRIOR TO THE COMMENCEMENT OF WORK, SURVEY AND VERIFY ALL GRIDUNES CHECK ALL DIMENSIONS ON SITE	NTS
_	Montekville NSW 2204 ptv 1021 9550 0184	USE RIGURED DIMENSIONS ONLY DO NOTSCALE COMPLY WITH RELEVANT AUTHORITIS REQUIREMENTS COMPLY WITH NOT. A BURNER CORD FOR AUSTRALIA	DWG NO.
	em: heliolistuctioaritye.com Nominated Architect G McGawan NSW ARB #9784 VIC ARB #19677	COMPLY WITH ALL RELEVANT AUSTRALIAN STANDARDS COPYRIGHT IN ALL DOCUMENTS AND DRAWINGS PRIPARED BY STUDIO ARKIVII	PPA-A-C





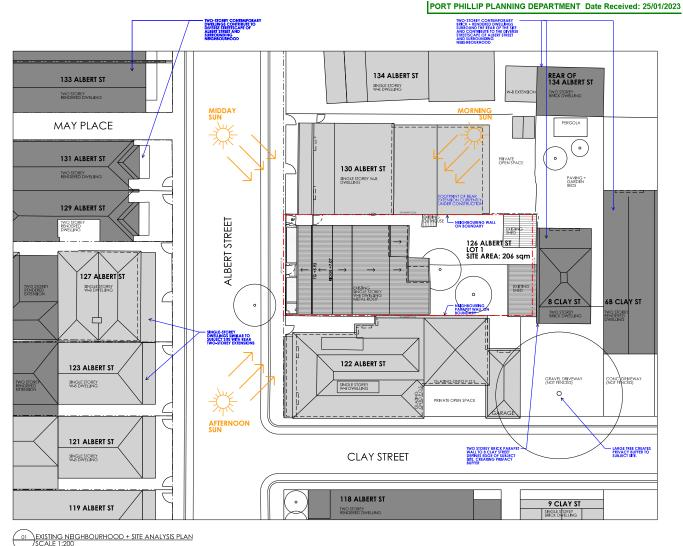


OPPOSITE THE SUBJECT SITE, TWO STOREY CONTEMPORARY RENDERED DWELLINGS WHIC



8 CLAY STREET.

8 CLAY STREET LOCATED AT THE REAR OF THE SUBJECT SITE. AN ECLECITIC BRICK + TILED THY CATORET LOCATED AT THE REAR OF THE SUBJECT SITE. AN ECLECITIC BRICK + TILED THY CATORET STREET CATE + NEIGHBOURHOOF THE STREET CATE + NEIGHBOURHOOF THE




DATE ISSUE REVISIONS 28.11.22 A FOR PLANNING PERMIT

City of Port Phillip
Advertised Plan
Planning Application No. PDPL/00842/2022
No. of Pages: 3 of 27





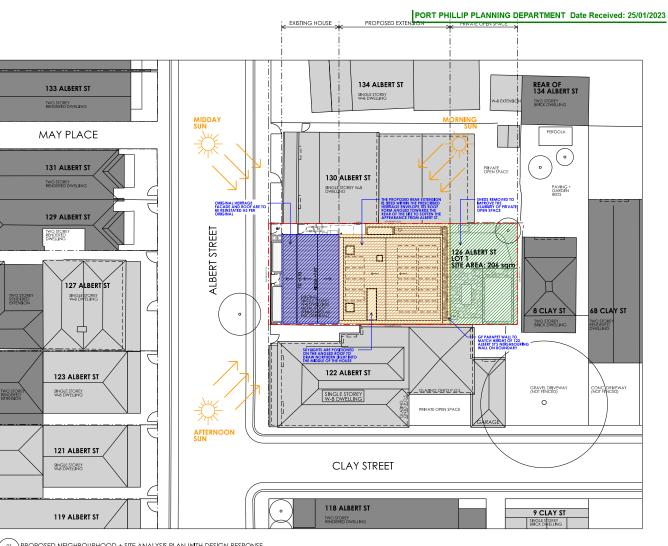
STREET ELEVATION - 126 ALBERT STREET



STREET ELEVATION - 126 + 130 ALBERT STREET



STREET ELEVATION - 126 + 122ALBERT STREET

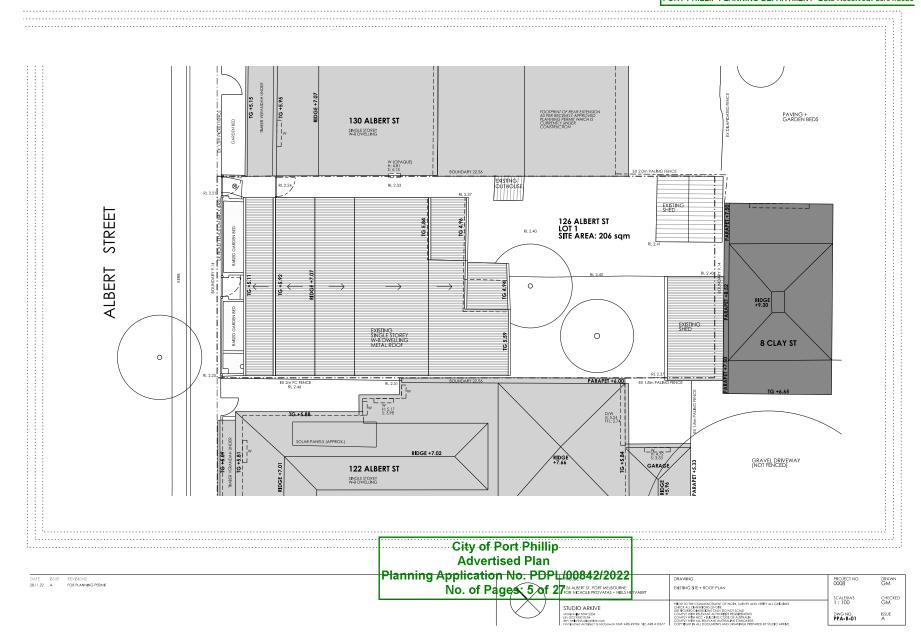


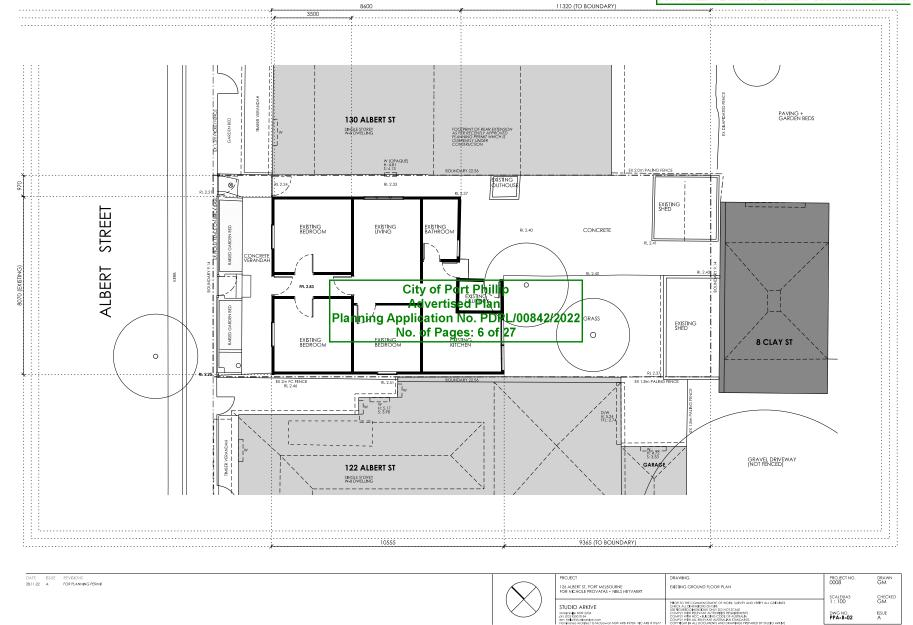
01 PROPOSED NEIGHBOURHOOD + SITE ANALYSIS PLAN WITH DESIGN RESPONSE SCALE 1:200

DATE ISSUE REVISIONS 28.11.22 A FOR PLANNING PERMIT


City of Port Phillip Advertised Plan Planning Application No. PDPL/00842/2022 No. of Pages: 4 of 27





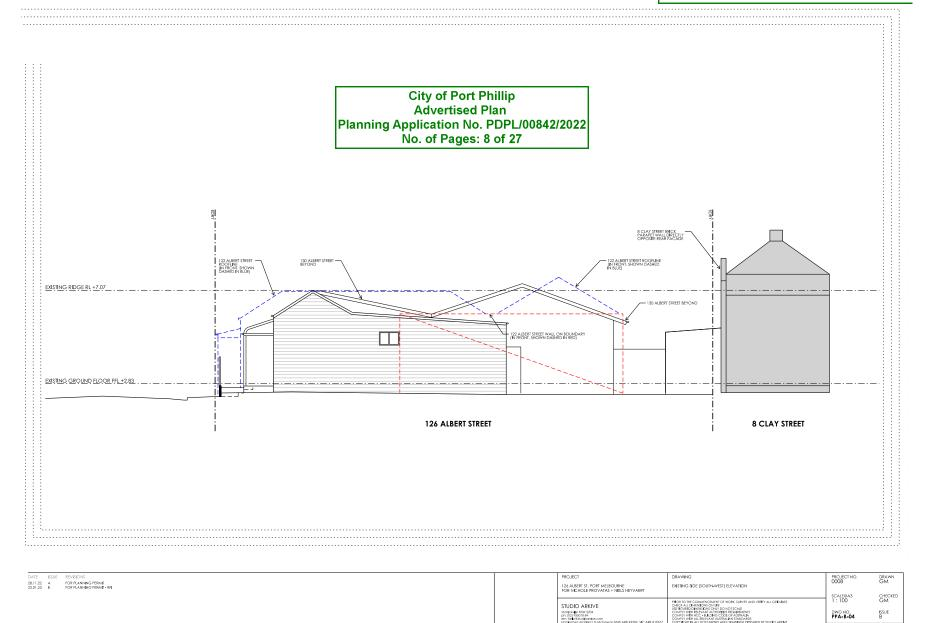


DWG NO. PPA-B-03




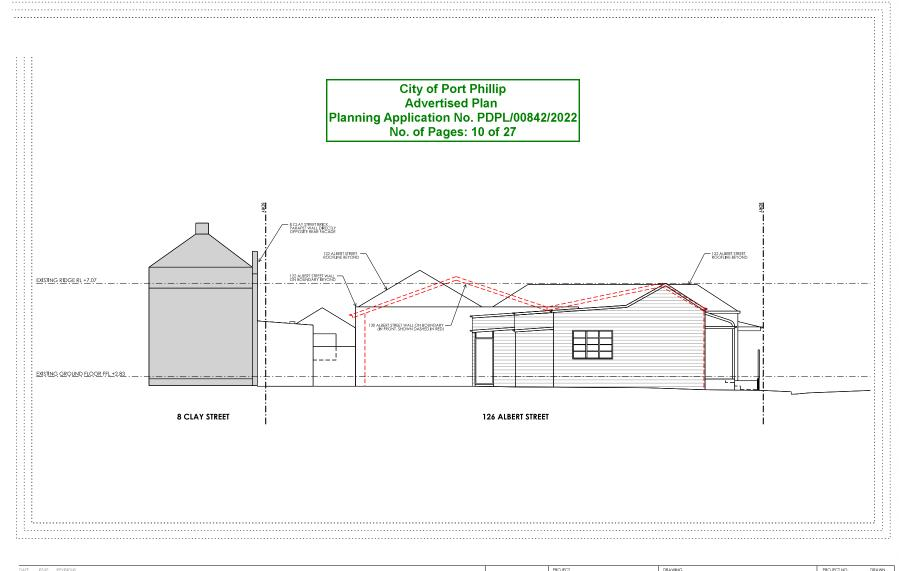
STUDIO ARKIVE Morrickyte NSW 2204 ph: (02) 9550 0184 em: helo@studoodfve.com Norringled Architect G McS

DWG NO. PPA-B-04

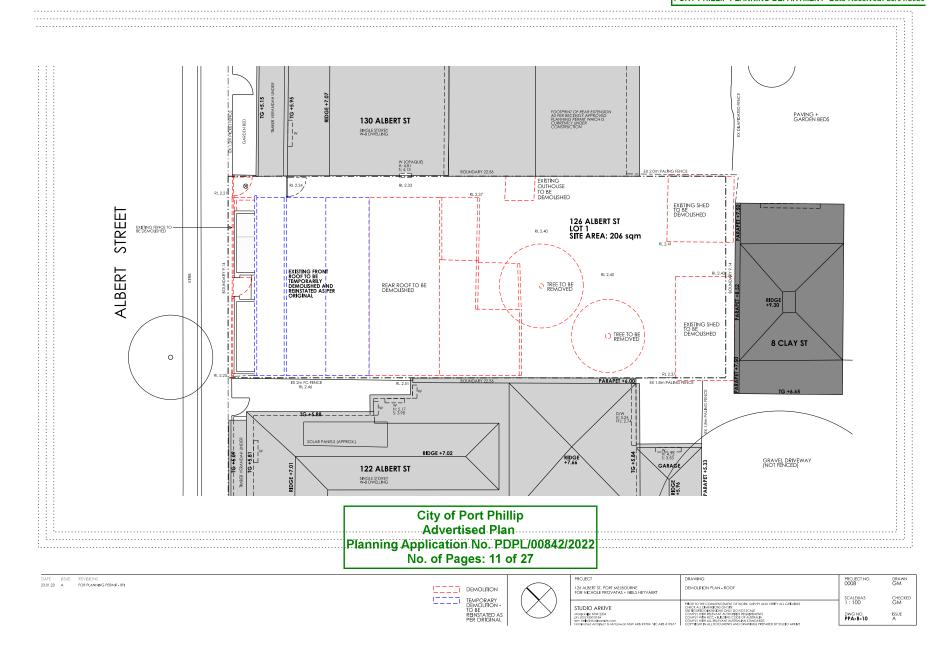


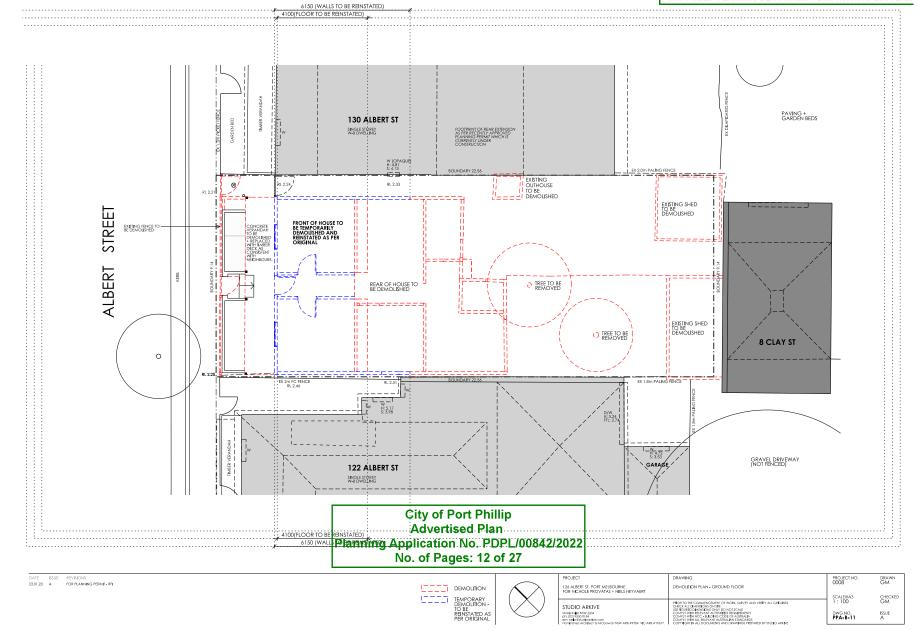
DWG NO. PPA-B-05



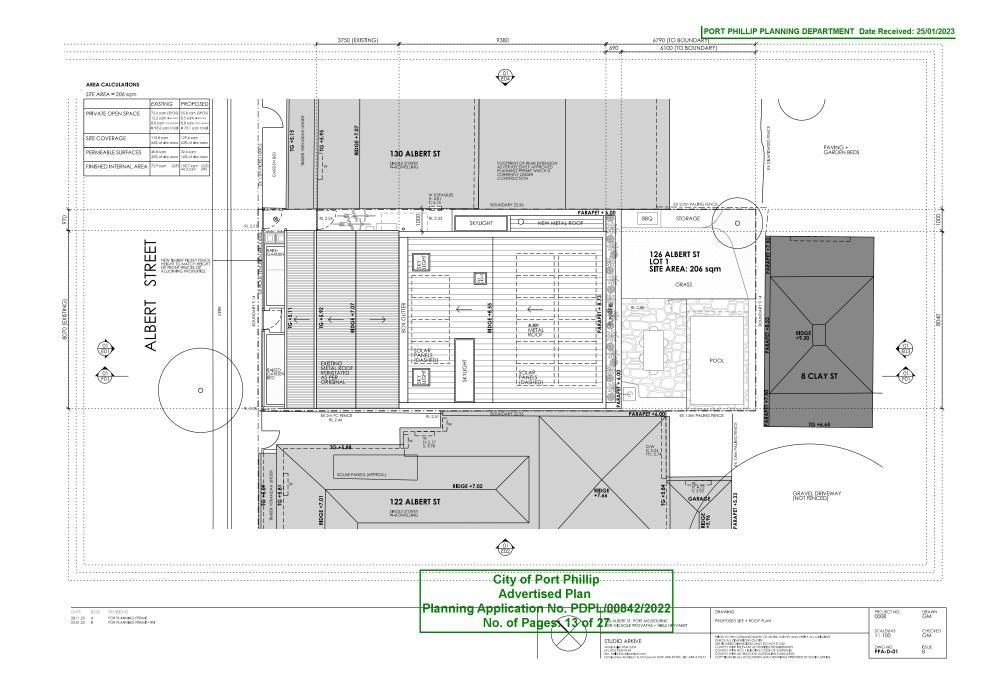


PROJECT NO. DRAWING PROJECT NO. DRAWING  126 ALERT ST, PORT MELBOURNE FOR NECHOLE PROVALAS = NIBLS HETVALET!  EDISTING SIDE (NORTH-EAST), ELEVATION  FOR NECHOLE PROVALAS = NIBLS HETVALET!	126 ALBERT ST, PORT MELBOURNE EXISTING SIDE (NORTH-EAST) ELEVATION 0008 GM
126 ALBERT SI, PORT MELBOURNE FOR NICHOLE PROVIATA'S + NIES INETVAERT  EXISTING SIDE (NORTH-EAST) ELEVATION	126 ALBERTS I PORT MEIBOURNE FOR NICHOLE PROVATAS + NIELS HEYVAERT  ENDING SIDE (NORTH-EAST) ELEVATION  SCALEBAS CHECKED  MOR TO BE COMMINISHED OF MORE SUPPLY AND VIBIT ALL DEBINE  1: 100 GM.
	PRIOR TO THE COMMENCEMENT OF WORK SURVEY AND VERIFY ALL CRIDINES 1:100 GM

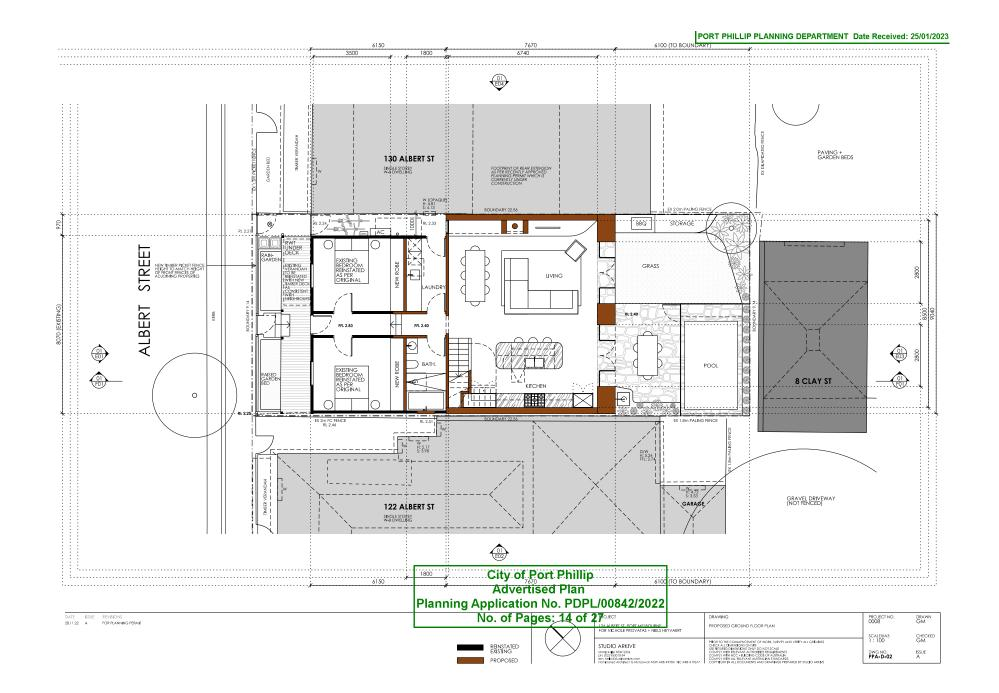




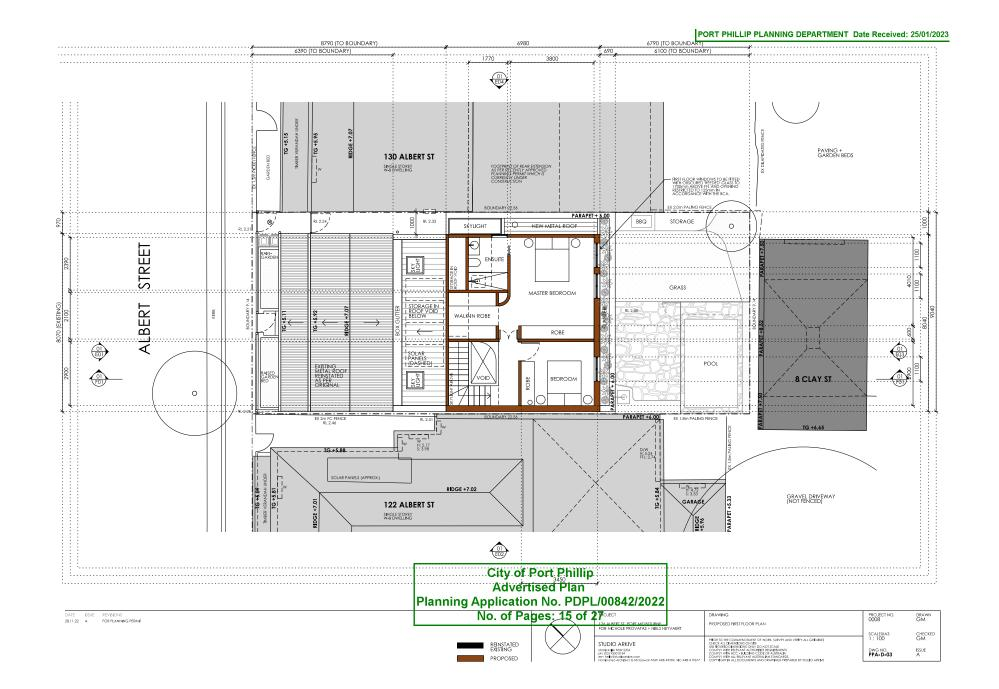




Plans



Plans



## Nelbourne STORM Rating Report

TransactionID: 1492938

Municipality: PORT PHILLIP

Rainfall Station: PORT PHILLIP

Address: 126 Albert St

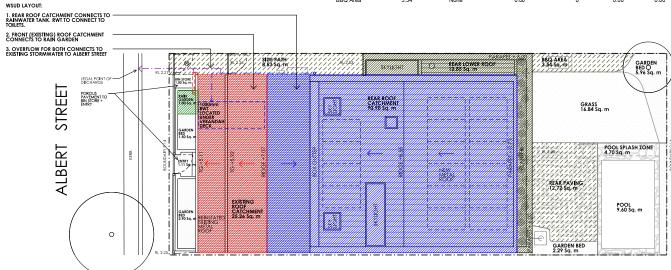
Port Melbourne

Assessor: Georgia McGowan

Development Type: Residential - Dwelling

Allotment Site (m2): 206.00 STORM Rating %: 100

Description	Impervious Area (m2)	Treatment Type	Treatment Area/Volume (m2 or L)	Occupants / Number Of Bedrooms	Treatment %	Tank Water Supply Reliability (%)
Existing Roof	25.26	Raingarden 100mm	1.00	0	133.00	0.00
Rear Roof	90.90	Rainwater Tank	1,000.00	4	131.60	62.00
Rear Lower Roof	12.85	None	0.00	0	0.00	0.00
Rear Paving	12.72	None	0.00	Ö	0.00	0.00
Side Path	8.53	None	0.00	0	0.00	0.00
BBQ Area	3.54	None	0.00	0	0.00	0.00



DATE	ISSUE	REVISIONS
28.11.22	A	FOR PLANNING PERMIT
23.01.23	В	FOR PLANNING PERMIT

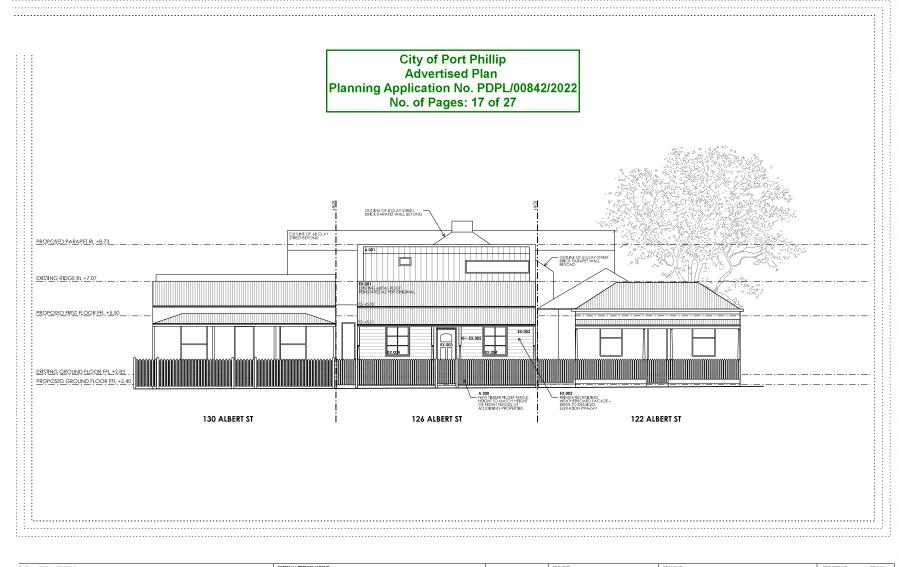
City of Port Phillip Advertised Plan

Planning Application No. PDPL/00842/2022

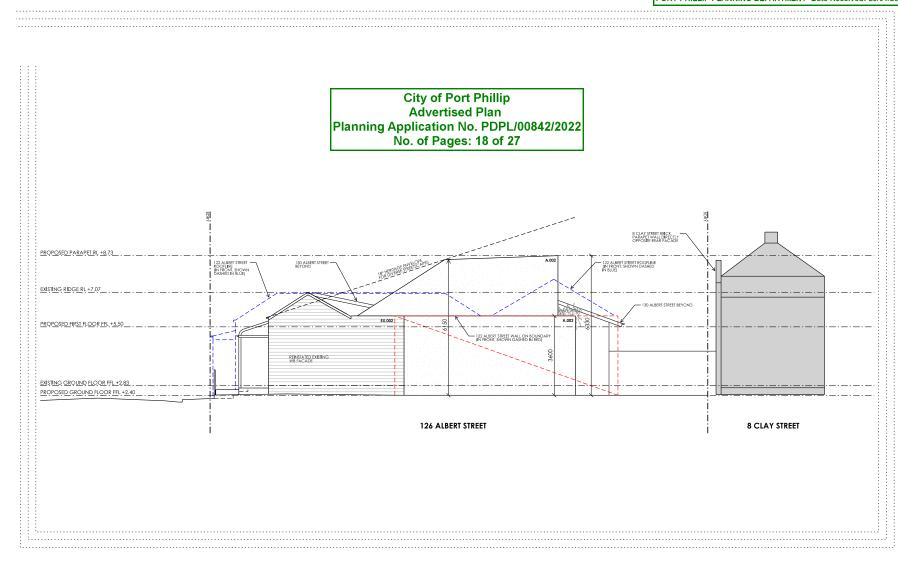
No. of Pages: 16 of 27



PROJECT	DRAWING	PROJECT NO. 0008	DRAWN GM
126 ALBERT ST, PORT MELBOURNE	PROPOSED WSUD LAYOUT PLAN + STORM REPORT	0000	GM
FOR NICHOLE PROVATAS + NIELS HEYVAERT		SCALE@A3	CHECKED
STUDIO ARKIVE	PRIOR TO THE COMMENCEMENT OF WORK, SURVEY AND VERIFY ALL GRIDUNES CHECK ALL DIMENSIONS ON SITE	1:100	GM
Morrickville NSW 2204 ptv 021 9550 0184	USE REGURED DIMENSIONS ONLY DO NOT SCALE COMPLY WITH RELEVANT AUTHORITIES REQUIREMENTS COMPLY WITH NOT. BY LIDING CORE OF A INTENTIAL IA	DWG NO. PPA-D-04	ISSUE
em: heliolistudiografive.com Nominated Architect G McGowan NSW ARE #9784 VIC ARE #19677	COMPLY WITH ALL RELEVANT AUSTRALIAN STANDARDS COMPLY WITH ALL DOCUMENTS AND DRAWNICS PRIPARED BY STUDIO ARKING	PPA-D-04	ь



EXTERNAL FINISHES LEGEND  EX.001 CORRECATED RON PROOF SHEETING  EX.002 WEATHERBOARD CLADDING  EX.003 ENSISTATED TIMESE DOOR WITH TOPLIGHT  A.001 TEXTURED RENDER WALL FINISH 01  EX.003 ENSISTATED TIMESE ROOR WITH TOPLIGHT  A.000 TIMESE ROCKET FENCE.	PROJECT  126 ALBERT ST, PORT MELBOURNE FOR NICHOLE PROVATAS + NIELS HEYVAERT	DRAWING PROPOSED FRONT (NORTH-WEST) ELEVATION	PROJECT NO. 0008 SCALEBA3	DRAWN GM CHECKED
EX.004   REPASTATED ORIGINAL WINDOWS   A.301 INBRER DECKING	STUDIO ARKIVE  Mortick-th-NSW 2304 pix (22) 550 0164 pix (22) 550 0164 Nortical-th-NSW 260 0164 Nortical-th-Artifact & NoCowon NSW ARB #2784 VIC ARB #19677	HIGH TO THE COMMINISTRATE OF WORK, SHEVEY AND VERIFY ALL GRIDINES CHECK ALL IDENTIFIES ON THE CHECK ALL IDENTIFIES OF THE CHECK OF THE	1:100 DWG NO. PPA-E-01	GM ISSUE B



A.001 TEXTURED RENDER WALL FINISH 01
A.002 TEXTURED RENDER WALL FINISH 02
A.300 TIMERE PICKET FINISH
A.301 TIMERE DECKING
A.301 LONGINE METAL ROOF SHEETING
A.302 STEEL DOLORS
A.303 STEEL WINDOWS WITH OBSCURED GLASS

PROJECT

STUDIO ARKIVE

DRAWING

PROPOSED SIDE (SOUTH-WEST) ELEVATION

DRAWN GM

CHECKED GM

DWG NO. PPA-E-02

EXTERNAL FINISHES LEGEND

EXTERNAL HINSHES LEGEND

EX.001 CORREGATED RON ROOF SHEETING

EX.002 WEATHERBOARD CLADDING

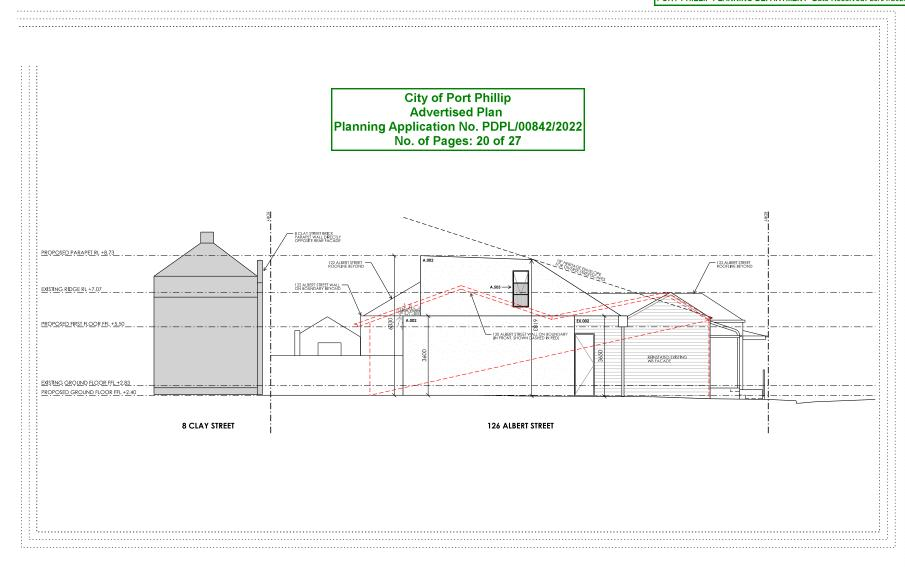
EX.003 RENSTATED TIMBER DOOR WITH TOPLIGHT

EX.004 REPISTATED ORIGINAL WINDOWS

EX.005 RENSTATED TIMBER VERANDAH POSTS

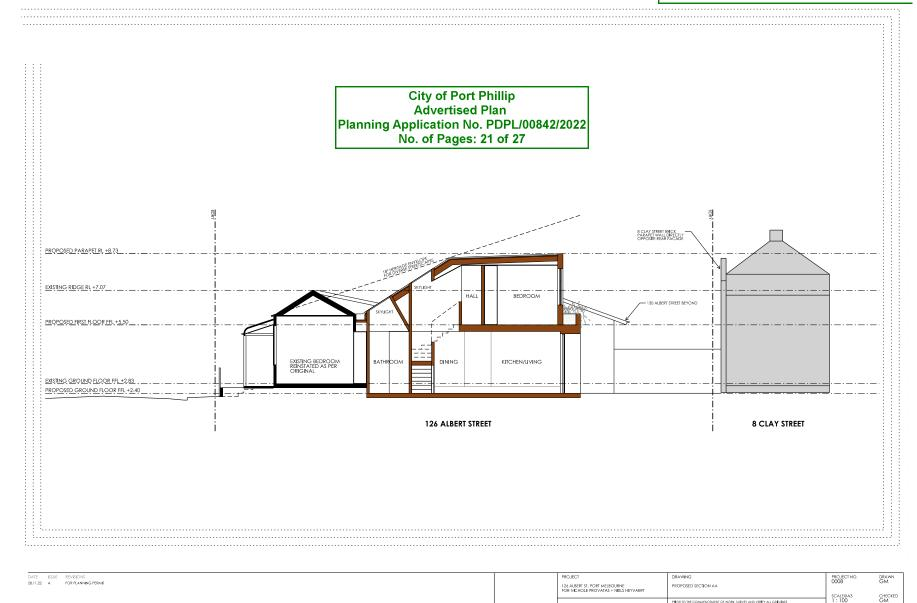


DATE ISSUE REVISIONS	EXTERNAL FINISHES LEGEND		PROJECT	DRAWING	PROJECT NO.	DRAWN
28.11.22 A FOR PLANNING PERMIT 23.01.23 B FOR PLANNING PERMIT - RFI		A.001 TEXTURED RENDER WALL FINISH 01 A.002 TEXTURED RENDER WALL FINISH 02 A.300 TIMBER PICKET FENCE	126 ALBERT ST, PORT MELBOURNE FOR NICHOLE PROVATAS + NIELS HEYVAERT	PROPOSED REAR (SOUTH-EAST) ELEVATION	0008 SCALEØA3	CHECKED
	EX.004 REINSTATED ORIGINAL WINDOWS EX.005 REINSTATED TIMBER VERANDAH POSTS	A.301 IMBER DECKING A.501 LONGLINE METAL ROOF SHEETING STEEL DOORS A.503 STEEL WINDOWS WITH OBSCURED GLASS	STUDIO ARKIVE Montecide New 2294 Montecide New 2394 ent liberation of the Common New ARR #7784 VIC ARR #19677 Normanded Architect G Montecide New ARR #7784 VIC ARR #19677	PHOR TO THE COMMINISTANT OF WORK, SURVEY AND VISHEY ALL CREDITIES  CHECK ALL TURNED OF HOME TO NOT SCALE  COMMITTY WITH ALL SELECTION AND ADMITTANT ALL CREDITIES  COMMITTY WITH ALL SELECTION ALL ALL SELECTION ALL	1:100 DWG NO. PPA-E-03	GM ISSUE B

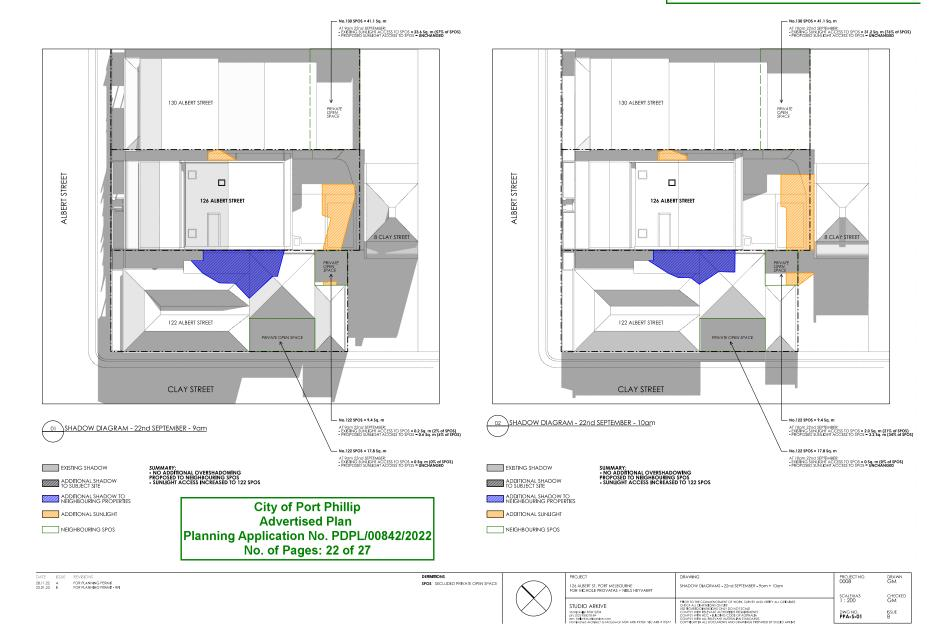


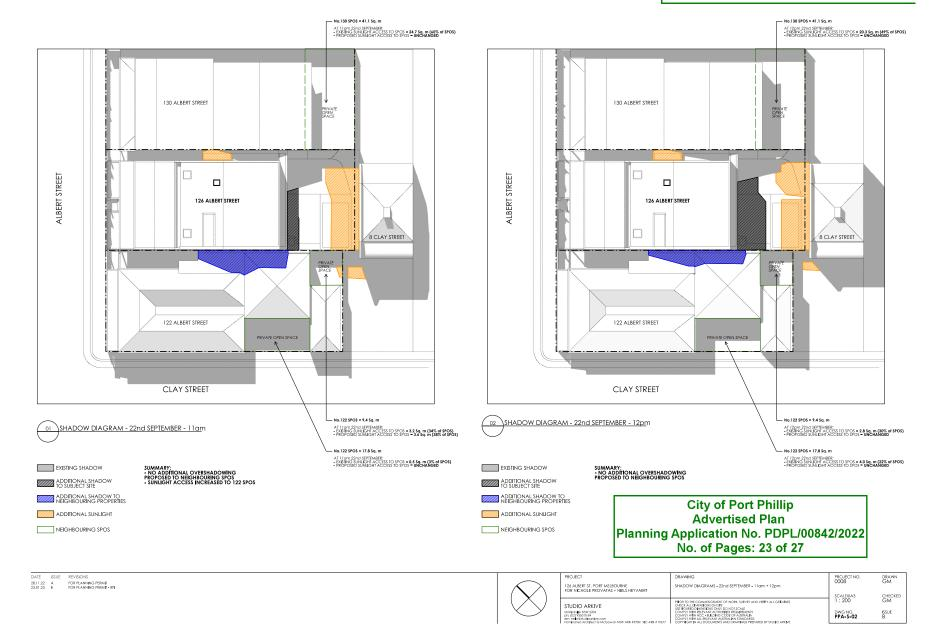
DATE ISSUE REVISIONS	EXTERNAL FINISHES LEGEND		PROJECT	DRAWING	PROJECT NO.	DRAWN
28.11.22 A FOR PLANNING PERMIT 23.01.23 B FOR PLANNING PERMIT - RH	EX.001 CORREGATED IRON ROOF SHEETING A.001 TEXTURED RENDER WALL FINISH 01 EX.002 WEATHERBOARD CLADDING A.002 TEXTURED RENDER WALL FINISH 02 EX.003 RENSTATED TIMBER DOOR WITH TOPUGHT A.300 TIMBER PICKET FENCE		126 ALBERT ST, PORT MELBOURNE FOR NICHOLE PROVATAS + NIELS HEYVAERT	PROPOSED SIDE (NORTH-EAST) ELEVATION	0008 SCALE®A3	CHECKED
	EX.004 RENSTATED OFICINAL WINDOWS   A.301 INVESTED ECKING	is	STUDIO ARKIVE Moniscrije NOW 2204 Moniscrije NOW 2204 em: Nebolištikobodive.com nominolod Artiflect G Nocijevan NSW ARB #2784, VIC ARB #19677	PHOR TO THE COMMINISTANT OF WORK, SURVEY AND VEHEY ALL CRIDINES CHECK ALL LICHOROUS ON THE USE HOUSERD DIMPOSIONS ONLY DO NOT SCALE COMMITTY WITH A UNIT CONTINUE OF THE COMMITTY OF THE COMMITTY OF THE COMMITTY WITH A UNIT CONTINUE OF THE COMMITTY WITH A USED VANIAL ADDISABLES STATEMENT OF THE COMMITTY WITH A USED VANIAL ADDISABLES STATEMENT OF THE COMMITTY OF THE	1 : 100 DWG NO. PPA-E-04	GM ISSUE B

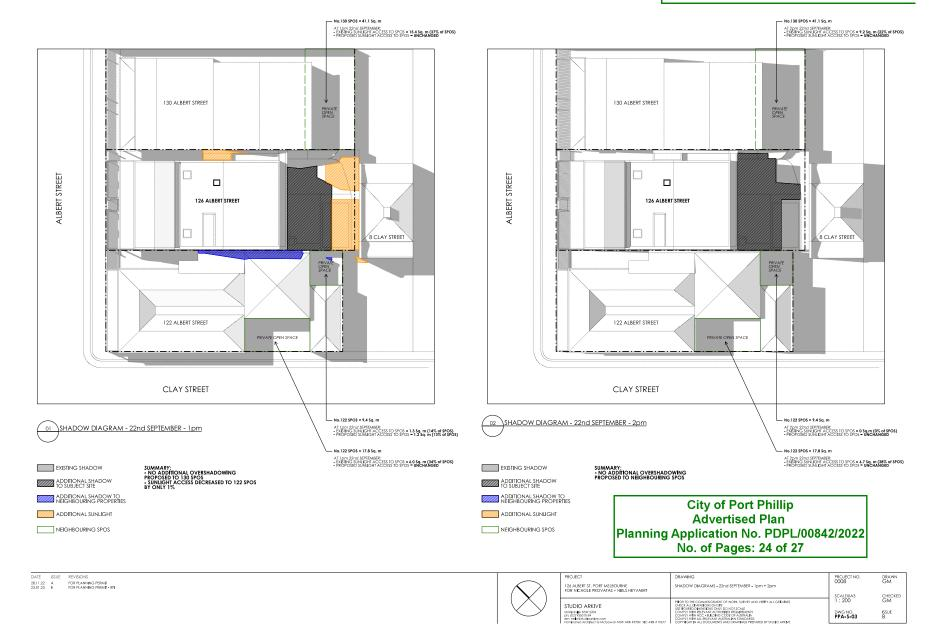
DWG NO. PPA-F-01

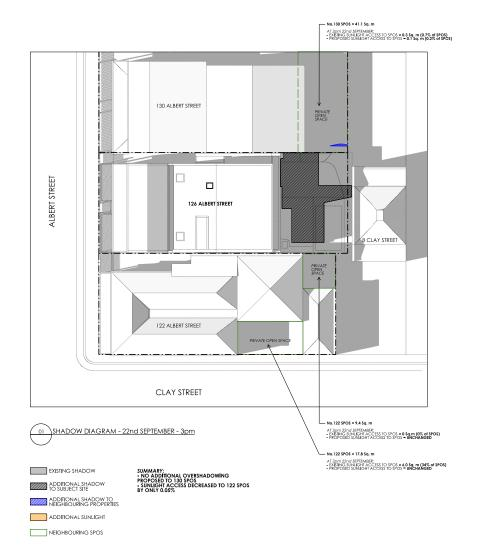


STUDIO ARKIVE Morrickyte NSW 2204 ph: (02) 9550 0184 em: helo@studoodfve.com Norringled Architect G McS









City of Port Phillip Advertised Plan Planning Application No. PDPL/00842/2022 No. of Pages: 25 of 27

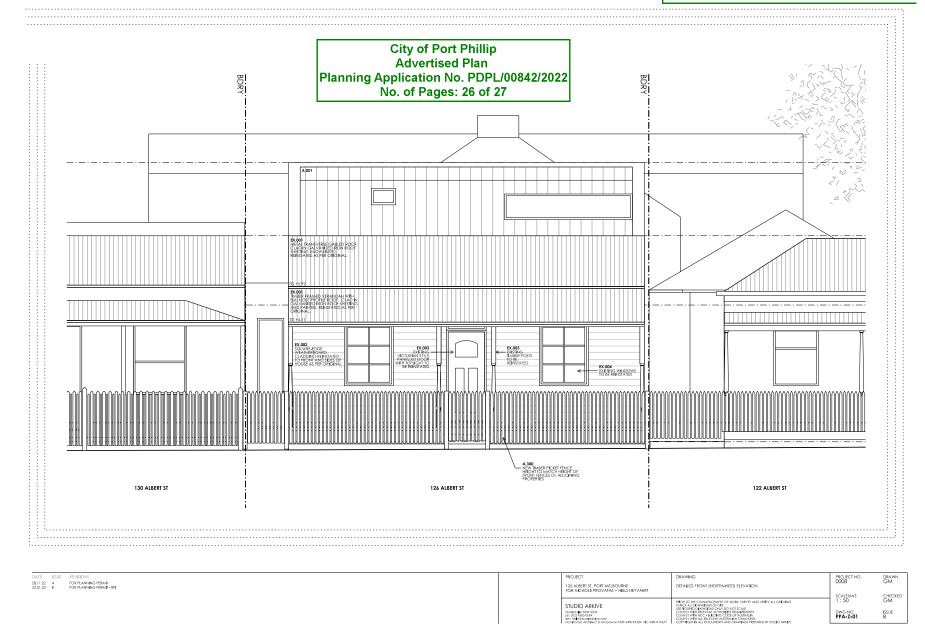
DATE ISSUE REVISIONS

28.11.22 A FOR PLANNING PERMIT

23.01.23 B FOR PLANNING PERMIT - RFI



PROJECT	DRAWING	PROJECT NO. 0008	DRAWN GM
126 ALBERT ST, PORT MELBOURNE FOR NICHOLE PROVATAS + NIELS HEYVAERT	SHADOW DIAGRAMS - 22nd SEPTEMBER - 3pm	0000	GM
FOR NICHOLE PROVALAS + NIELS HET VAERI		SCALE@A3	CHECKED
STUDIO ARKIVE	PRIOR TO THE COMMENCEMENT OF WORK, SURVEY AND VERIFY ALL GRIDLINES CHECK ALL DIMENSIONS ON SITE	1:200	GM
Monitorial NSV 2004 phy (201950 0184 em: heloistuchoeffve.com Normanded Architect G McGowon NSW ARE #2784 VIC ARE #19677	USE RIGURD DIMENSIONS ONLY DO NOT SCALE COMPLY WITH RELEVANT AUTHORITIES RISCHIERHAMS COMPLY WITH NOC. SELECTING COCIE OF AUSTRUATS COPPLIENT HE ALL DOCUMENTS AND DRAWNIGS PREPARED BY SILICIO ARKIVE	DWG NO. PPA-S-04	ISSUE B



## EXISTING FRONT FACADE



EX.001 GALVANISED IRON ROOF SHEETING (AS PER ORIGINAL)
FINISH: PAINTED DARK GREY AS PER ORIGINAL
LOCATION: FRONT TRANSVERSE GABLED ROOF + VERANDAH BULLNOSE ROOF



EX.003 REINSTATED ORIGINAL VICTORIAN STYLE PANELLED DOOR WITH TOPLIGHT FINISH, PAINTED AS PER ORIGINAL LOCATION, PROVIT PACAGO



EX.005 REINSTATED TIMBER VERANDAH POSTS FINISH: PAINTED AS PER ORIGINAL LOCATION: FRONT FACADE VERANDAH



A.301
TIMBER DECKING
FINISH: NATURAL TIMBER
LOCATION: FRONT VERANDAH DECKING





WEATHERBOARD CLADDING (SQUARE-EDGED)

REINSTATED ORIGINAL WINDOWS WITH SIMPLE ARCHITRAVE SURROUND FINISH, PAINTED AS PER ORIGINAL LOCATION, PROMI FACAGO

FINISH: PAINTED AS PER ORIGINAL LOCATION: FRONT FACADE WALLS + SIDE FACADE WALLS AT EXISTING PORTION OF HOUSE



TIMBER PICKET FENCE FINISH: PAINTED AS PER ORIGINAL LOCATION: FRONT FENCE

## PROPOSED REAR FACADE



TEXTURED RENDER WALL FINISH 01 FINISH: OFF-WHITE BEIGE COLOUR LOCATION: REAR FACADE AT GROUND FLOOR



A.502 STEEL DOORS FINISH: BLACK STEEL FRAMES, CLEAR GLASS LOCATION: REAR FACADE AT GROUND FLOOR





TEXTURED RENDER WALL FINISH 02
FINISH: OFF-WHITE BEIGE COLOUR
LOCATION: REAR FACADE AT BRST FLOOR, SIDE WALLS AT GF FACADE



LONGLINE METAL ROOF SHEETING FINISH: SURFMIST LOCATION: REAR ROOF EXTENSION

City of Port Phillip **Advertised Plan** Planning Application No. PDPL/00842/2022 No. of Pages: 27 of 27

PROJECT  126 ALBERT ST, PORT MELBOURNE FOR NICHOLF PROVATAS + NIELS HEYVAFRT	DRAWING EXTERNAL FINISHES SCHEDULE	PROJECT NO. 0008	drawn GM
STUDIO ARKIVE	PRIOR TO THE COMMERCEMENT OF WORK, SURVEY AND VERIFY ALL CRIDINES CHECK ALL DIMENSIONS ON THE	SCALE@A3 NTS	CHECKED GM
AUDIO ARKIVE Morrisotte NSW 2004 ph; [22] 9350 0184 em: helodisulcloafive.com Normonded Architect G McGowon NSW ARB #9784 VIC ARB #19677	USE REGIED DIMENSIONS ONLY DO NOT SCALE COMPLY WITH RELEVANT AUTHORITIE REGURENANTS COMPLY WITH ALL RELEVANT AUSTRALIAN STANDARDS COMPLY WITH ALL RELEVANT AUSTRALIAN STANDARDS COPPRIGHT IN ALL DOCUMENTS AND DRAWINGS PREPARED BY STUDIO ARKIVE	DWG NO. PPA-Z-02	ISSUE B