

Report

Environmental Engineering Science & Management Consultants



Melbourne

222 Kings Way South Melbourne VIC 3205 Telephone +61 3 9690 0522 Facsimile +61 3 9690 0585

Sydney

3/538 Gardeners Road Alexandria NSW 2015 Telephone +61 2 8338 1655 Facsimile +61 2 8338 1755





Authors

Primary Authors: Mr Roddy McQuade, Senior Consultant

Senior Review: Mr Andrew Green, Associate

Distribution Record

Recipient	Report Status	Date Issued
Asset Management & Property Team City of Port Phillip St Kilda Town Hall 99a Carlisle Street ST KILDA VIC 3182	Draft (Rev.A) Final (Rev.00)	5 June 2020 16 June 2020
Peter J Ramsay & Associates Internal Copy	Draft (Rev.A) Final (Rev.00)	5 June 2020 16 June 2020



TABLE OF CONTENTS

		Page
US	SE OF REPORT	i
	SCLAIMER	i
	MITATIONS	i i
	PORTANT INFORMATION RELATING TO THIS REPORT	
		i
	ECUTIVE SUMMARY	ii
LIS	ST OF ABBREVIATIONS	iv
1.		1
	1.1 Requirement for DSI	1
	1.2 Proposed Development1.3 Scope	2 2
^	·	
2.	SITE DESCRIPTION	3
	2.1 Site Details2.2 Potential Sources of Contamination	3 4
	2.2.1 Above Ground Storage Tanks	4
	2.2.2 Underground Petroleum Storage Systems	5
	2.2.3 Other Facilities and Installations	5
	2.2.4 Storage Areas	5
	2.2.5 Staining and Spillages	5
	2.3 Geology	5
	2.3.1 Natural Soil	5
	2.3.2 Fill 2.3.3 Acid Sulfate Soil Potential	6 7
	2.4 Hydrogeology	7
	2.5 Flora and Fauna	8
3.	SITE HISTORY	8
٥.	3.1 Information Sources	8
	3.2 Search of Publicly Available EPA Records	9
	3.2.1 EPA Priority Sites Register	10
	3.2.2 EPA List of Certificates and Statements	10
	3.2.3 EPA Groundwater Quality Restricted Use Zones	10
	3.2.4 Waste Management Facilities and Legacy Landfills 3.3 Review of Historical Sources	12 12
	3.3.1 Aerial Photographs	12
	3.3.2 Royal Historical Society of Victoria	14
	3.3.3 Internet search	14
	3.3.4 Historical Maps	15
	3.3.5 Energy Safe Victoria	15
	3.3.6 WorkSafe Victoria	15
	3.3.7 Dial Before You Dig	15
	3.3.8 City of Port Phillip 3.3.9 Historical Titles	16 16
	3.3.10 Interview with Previous Site Occupants	16
	3.4 Previous Environmental Assessments	17
	3.4.1 City of Port Philip's Due Diligence Investigation, May 2011	17
	3.4.2 City of Port Philip's Soil Remediation Plan, August 2011	18
	3.4.3 Golder's Due Diligence Contamination and Geotechnical Desktop Assessment, N	ovember
	2017	19
	3.5 Summary of Site History	19
4.	CONCEPTUAL SITE MODEL	21
	4.1 Summary of Site Characteristics	21
	4.2 Potential Sources, Mechanisms of Contamination and Contaminants of Concern	22
	4.3 Human and Ecological Receptors4.4 Potential Exposure Pathways	26 26
	T.T I Otomiai Exposure i attiways	20



5.	DATA QUA	LITY OBJECTIVES FOR ASSESSMENT	27		
6.		AND ANALYSIS QUALITY PLAN FOR ASSESSMENT	31		
		il Sampling Program	31 34		
7.		oundwater Sampling Program AND INTERPRETATION	37		
1.		Sampling Program	37		
	7.1.1	Analytical Results of Soil Sampling Program	37		
	7.2 Gro	oundwater Sampling Program Monitoring for Light Non-Aqueous Phase Liquid	39 39		
	7.2.1	· ·	40		
	7.2.3		40		
8.		SIFICATION FOR OFF-SITE DISPOSAL	41		
		mmary of Soil Domains	41		
		il Classification Sampling Frequency alytical Results of Soil Classification Sampling Program	42 43		
	8.3.1	Statistical Analysis	45		
	8.3.2	Soil Classification	46		
^	8.3.3	Recommendations for Off-Site Disposal of Soil	47		
		ON OF DATA QUALITY ASSURANCE	47		
		MENT FOR SECTION 53X ENVIRONMENTAL AUDIT OF LAND IONS AND RECOMMENDATIONS	48 50		
11.		nclusions	50		
		commendations	52		
12.	REFEREN	CES	54		
		LIST OF FIGURES			
Fig	ure 1	Site Geology	6		
Fig	ure F1	Site Locality Map			
Fig	ure F2	Site Layout Plan			
Figure F3 Site Plan Showing Sample Locations and Proposed Basement Outline		Site Plan Showing Sample Locations and Proposed Basement Outline			
Figure F4a Site Plan Showing Soil Domains – Fill Layer (Upper Soil Profile)		Site Plan Showing Soil Domains – Fill Layer (Upper Soil Profile)			
Fig	ure F4b	Site Plan Showing Soil Domains – Natural Soil (Lower Soil Profile)			
Fig	ure F5	Site Plan Showing Groundwater Monitoring Well Locations and Potentiometric Contou	rs		
		LIST OF TABLES			
Tab	ole 1	Summary of Site Details and Features	3		
	ole 2	Site Hydrogeology	7		
	ole 3	Summary of Relevant Surrounding Environmental Audits	11		
	ole 4	Review of Historical Aerial Photographs	12		
	ole 5	Site History Summary	20		
	ole 6	Potential Sources and Mechanisms of Contamination and Contaminants of Concern	23		
		Data Quality Objectives	27		
Tab	ole 8	Description of the Soil Sampling and Analytical Program	31		



Table 9	Description of the Groundwater Sampling and Analytical Program	34
Table 10	Summary of Soil Domains	41
Table 11	Summary of Soil Classification Sample Frequencies	42
Table 12	Summary of Exceedances of Screening Criteria	43
Table 13	Statistical Analysis	45
Table 14	Summary of Soil Classification	46
Table R1	Summary of Analytical Results for Soil Samples – Human Health and Ecological Criteria	
Table R2	Summary of Analytical Results for Groundwater Samples	
Table R3	Summary of Analytical Results for Soil Samples – Classification Criteria	
Table R4	Summary of Analytical Results for Leachate Samples – Classification Criteria	
Table R5	Results of Quality Control – Split/Blind Replicate Soil Samples	
Table R6	Results of Quality Control – Split/Blind Replicate Groundwater Samples	
Table R7	Results of Quality Control - Blind Leachate Samples	
Table R8	Results of Quality Control – Blank Samples (Soil)	
Table R9	Results of Quality Control – Blank Samples (Groundwater)	
	APPENDICES	
Appondix A	Nation of Decision and Development Plans	
Appendix A	Notice of Decision and Development Plans	
Appendix C	Site Photographs	
Appendix D	Lotsearch Report	
Appendix D	Key Site History Documentation City of Part Phillip Pue Pilipanes Papert (CaPP 2011a)	
Appendix E	City of Port Phillip Due Diligence Report (CoPP 2011a)	
Appendix C	City of Port Phillip Soil Remediation Plan Report (CoPP 2011b)	4
Appendix U	Golder Associates Due Diligence Contamination and Geotechnical Assessment Report	1
Appendix I	Sampling Quality Assurance Plan Sail Brefile Lage and Croundwater Well Construction Lag	
Appendix I	Soil Profile Logs and Groundwater Well Construction Log	
Appendix J	Chain of Custody Documentation	
Appendix K	Bore Construction Licence	
Appendix L	Groundwater Monitoring Sheets	
Appendix M	Equipment Calibration Certificates	
Appendix N	NATA Endorsed Analytical Results and Analytical Methods	
Appendix O	Statistical Analysis Output Sheets	

Appendix P

Data Validation



USE OF REPORT

The preparation of this report has been undertaken for the purpose of providing the results of a Detailed Site Investigation of land at 46-58 Marlborough Street, Balaclava, Victoria, and this report cannot be used for any other purpose.

This report is prepared solely for the benefit of City of Port Phillip and is provided on the condition that it or any part of it will not be made available to, or relied upon by, any other party for any purpose except with the prior written consent of Peter J Ramsay & Associates Pty Ltd (whose consent may or may not be given at its discretion). Peter J Ramsay & Associates Pty Ltd consents to City of Port Phillip, making this report available to other parties for the purpose of showing the scope of, and the recommendations provided in, this report, however those third parties cannot rely on the contents of this report.

DISCLAIMER

This report is provided on the condition that Peter J Ramsay & Associates Pty Ltd disclaims all liability to any person other than City of Port Phillip in respect of the actions, errors or omissions of any such person in reliance, whether in whole or in part, upon the contents of this report.

LIMITATIONS

Peter J Ramsay & Associates Pty Ltd has undertaken this Detailed Site Investigation in accordance with Environment Protection Authority Victoria and National guidelines. The nature of a Detailed Site Investigation is influenced by factors such as professional judgement, selective testing of representative samples from the site and the reliability of the information relating to the site which was obtained by the methodology described in this report. Reasonable care has been taken to verify the accuracy of the data and information available to Peter J Ramsay & Associates Pty Ltd.

Our findings presented in this report are based on the information available to us during this Detailed Site Investigation, and some of those findings could vary if the information upon which they are based is determined to be false, inaccurate, or incomplete. Peter J Ramsay & Associates Pty Ltd disclaims all liability to any person for events taking place after the time during which the Detailed Site Investigation was undertaken.

IMPORTANT INFORMATION RELATING TO THIS REPORT

A section titled 'Important Information Relating to this Report' is provided at the end of this report. The information presented within this section is intended to inform the reader of the proper use of this report. It is important that the reader understands the qualifications set out in this section.



EXECUTIVE SUMMARY

A Detailed Site Investigation (DSI) was performed at 46-58 Marlborough Street, Balaclava, Victoria (the 'site') for the City of Port Phillip Council (CoPP). The purpose of the DSI was to evaluate the environmental condition of the site by identifying potential sources of contamination which may represent a significant environmental liability should the site be redeveloped for a high-density residential land use by Council. The DSI is expected to be required as a condition of the Planning Permit issued by CoPP.

As outlined in the development plans, the site is proposed to be redeveloped for a high-density residential land use, comprising a single level basement carpark, ground floor apartments and commercial space and five levels of residential units. The development plans indicate that soil in the eastern and southern portions of the site (where mature trees are present) is to be retained on-site for the development. Soil within the footprint of the proposed basement is to be excavated and disposed of off-site.

The DSI included site inspections, a review of the site history together with available information on the site and a soil and groundwater sampling and analytical program. The investigation was performed in accordance with Environment Protection Authority Victoria (EPA) and National Guidelines for the assessment and management of site contamination.

The site is approximately 1,800 m² and is occupied by a public car park, which is positioned in the central and eastern portions of the site, with a vacant lot comprising the western portion of the site. Apart from minor staining on the paved surface of the car park and minor quantities of anthropogenic materials in soils, no evidence of contamination was observed on-site during the inspections for the DSI.

Historically, the site is indicated to have been occupied by seven residential properties from at least 1895 until circa 1979. By 1979, the two residential buildings in the easternmost portion of the site were demolished and replaced by a public car park. With the exception of the lot at 48 Marlborough Street (western portion of the site), by 1987, all residential buildings at the site had been demolished and replaced by a public car park (eastern portion of site) or were vacant (westernmost portion of site). By mid-2013, the residential buildings located the lot at 48 Marlborough Street (western portion of the site) had been demolished. Between mid-2013 and 2015, the site was used by Metro Trains as a staging area for the redevelopment of Balaclava Railway Station. Previous environmental investigations were completed at the site by CoPP in 2011, the data from which were considered in the DSI.

The analytical results for the soil samples retrieved from the site for the DSI (in areas which will not be subject to excavation for the basement and will therefore remain on-site following redevelopment) showed heavy metals and polycyclic aromatic hydrocarbon (PAH) concentrations variably above the relevant ecological and health-based criteria. In particular, significantly contaminated fill was identified in the eastern portion of the site (Soil Domain 3, associated with soil borehole BH8) at levels above the ecological health-based guidelines applicable for a high-density residential land use. The soil in this area should be further assessed (by way of risk assessment) and/or remediated, with the resultant excavation validated. These works should be performed and reported by a suitably qualified environmental consultant to the satisfaction of CoPP.

In view of the exceedances of ecological based criteria in soil at the site, existing soil in any areas of accessible soil (i.e. garden beds or where the ground is not otherwise fully sealed), should be replaced with a layer of 500 mm of soil which is demonstrated to be suitable for the site and consistent with EPA Publication IWRG621 as 'Fill Material'. This layer should be maintained as necessary.

Due to the historical presence of buildings and structures at the site, there is the potential for asbestos containing material and hazardous building materials to be present in the soil at the site. If encountered during future development or use of the site, any encountered asbestos containing material or hazardous building materials should be assessed, handled and disposed of in accordance with regulatory requirements.



The results of the direct groundwater investigation performed for the DSI showed elevated nitrate, nitrogen and heavy metal concentrations variably above the criteria for water dependent ecosystems and species and agriculture and irrigation (irrigation). However, in view of the distance to the receiving water body (Port Phillip Bay, approximately 1.7 km south-west of the site) and as the beneficial uses of agriculture and irrigation (irrigation) are unlikely to be realised at the site, the risk posed by these concentrations is considered to be low. Further, based on the results of the groundwater analysis, there is not considered to be an unacceptable risk to human health due to vapour intrusion (i.e. from groundwater contamination).

Reduced standing water levels obtained from groundwater monitoring wells during the direct groundwater investigation performed for the DSI indicate that the groundwater at the site is positioned just below the base of the proposed excavation for the basement. In view of this, it is recommended that advice be sought from a suitably qualified engineer on specific design and engineering controls necessary in view of the potential interaction of the basement with groundwater. The potential for temporal and spatial fluctuations in groundwater levels should be considered. Further, should groundwater at the site be proposed to be extracted for any reason in the future, advice should be sought from a suitably qualified person to ensure that it is of suitable quality for its intended use.

A soil classification programme was performed for the DSI in accordance with the requirements of EPA Publication IWRG621 for the purposes of off-site disposal. Six soil domains were identified during the soil classification programme. Soil within the fill layer (upper soil profile), is variably classified as Category A or C Contaminated Soil in accordance with EPA Publication IWRG621 for the purposes of off-site disposal. With the exception of soil in the vicinity of soil borehole BH13, natural soil (associated with the lower soil profile as represented by Soil Domain 4a) is classified as Fill Material for the purposes of off-site disposal. During off-site disposal, the earthworks contractor must take all reasonable measures to identify and separate soil domains during the soil remediation works such that the soil is appropriately disposed of off-site/reused on-site, according to its classification. All works associated with the excavation and off-site disposal of the soil must be performed in accordance with relevant environmental and occupational health & safety regulatory requirements.

For the off-site disposal of the contaminated soils, a copy of this report should be provided to the waste receiver to facilitate disposal. In addition, EPA Waste Transport Certificates should be obtained to verify that the soil was transported and disposed of in accordance with EPA guidelines and regulations.

Providing that the strategies and recommendations relating to the management of contamination as provided in this report are implemented, it is considered that a Section 53X Environmental Audit under the *Environment Protection Act 1970* is not necessary for the proposed high-density residential development.



LIST OF ABBREVIATIONS

AGST Above Ground Storage Tank

ASC NEPM National Environment Protection (Assessment of Site Contamination) Measure 1999 (as

amended 2013)

ASLP Australian Standard Leaching Procedure

B(a)P Benzo(a)pyrene

B(a)P TEQ Benzo(a)pyrene Toxicity Equivalence Quotient

BGL Below Ground Level

COC Chain of Custody

CPS Cathodic Protection System

CSM Conceptual Site Model

DBYD Dial Before You Dig

DELWP Department of Environment, Land, Water & Planning

DQO Data Quality Objective

DSI Detailed Site Investigation

EPA Environment Protection Authority Victoria

ESV Energy Safe Victoria

GME Groundwater Monitoring Event

GPN General Practice Note

GQRUZ Groundwater Quality Restricted Use Zones

IWRG Industrial Waste Resource Guidelines

MAH Monocyclic Aromatic Hydrocarbons

MMBW Melbourne Metropolitan Board of Works

NATA National Association of Testing Authorities

NEPM National Environment Protection Measure

PAH Polycyclic Aromatic Hydrocarbon

PCB Polychlorinated Biphenyl

PEA Preliminary Environmental Assessment

PID Photoionisation Detector



PJRA Peter J Ramsay & Associates Pty Ltd

PSI Preliminary Site Investigation

QA Quality Assurance

QC Quality Control

RFI Request For Information

RHSV Royal Historical Society of Victoria

RPD Relative Percentage Difference

SEPP State Environment Protection Policy

SQAP Sampling Quality Assurance Plan

TRH Total Recoverable Hydrocarbons

UCL Upper Confidence Limit

UPSS Underground Petroleum Storage System

VCAT Victorian Civil & Administrative Tribunal

VOC Volatile Organic Compound



1. INTRODUCTION

On 12 May 2020, City of Port Phillip (CoPP) engaged Peter J Ramsay & Associates Pty Ltd (PJRA) to undertake a Detailed Site Investigation (DSI) at 46-58 Marlborough Street, Balaclava, Victoria (the 'site'). The location of the site is shown in **Figure F1**.

The purpose of the DSI was to evaluate the environmental condition of the site by identifying any potential sources of contamination which may represent a significant environmental liability should the site be redeveloped for a high-density residential land use by CoPP. As described in **Section 1.1** below, the DSI is expected to be required as a condition of the Planning Permit issued by CoPP.

The DSI involved a review of the site history of the land, the development of a conceptual site model (CSM) and completion of a soil and groundwater sampling and analytical program. The DSI was performed in accordance with the *National Environment Protection* (Assessment of Site Contamination) Measure 1999 (ASC NEPM) and National guidelines. Our conclusions and recommendations are presented in **Section 5** of this report.

1.1 Requirement for DSI

The DSI has been prepared in response to an expected condition of a Planning Permit anticipated to be issued by CoPP for the development. In particular, it is expected that it will be a requirement of the Planning Permit that:

"Before the development commences, excluding demolition and excluding remediation works necessary to facilitate the testing, the applicant must carry out a Preliminary Environmental Assessment (PEA) of the site to determine if it is suitable for the intended uses. The PEA must be undertaken by a suitably qualified professional. This PEA must be submitted to the Responsible Authority prior to the commencement of the development. The PEA should include:

- a) Details of the nature of the land uses previously occupying the site and the activities associated with these land uses, including the filling of the site. This should include details of how long the uses occupied the site.
- b) A review of any previous assessments of the site and surrounding sites including details of the anticipated sources of any contaminated materials.
- c) A recommendation as to whether any further investigative or remedial work is required to accommodate the intended uses.

Any recommendations of the PEA must be implemented to the satisfaction of the Responsible Authority, before the commencement of the development (unless otherwise specified in the PEA).



If the PEA recommends that a Certificate or Statement of Environmental Audit is required:

- i. An appointed auditor must be engaged pursuant to Section 53U of the Environment Protection Act 1970 to perform an environmental audit of the land.
- ii. An environmental audit report must be produced in accordance with Section 53X of the Environment Protection Act 1970 must be provided to the Responsible Authority and
- iii. A Certificate or Statement of Environmental Audit must be provided to the Responsible Authority.

A copy of CoPP's Notice of Decision to issue a Planning Permit for the development at the Site is provided in **Appendix A** of this report, together with the proposed development plans. It is assumed that the 'PEA' (expected to be required as a condition of the Planning Permit, as described above) has the same meaning as a Preliminary Site Investigation (PSI) in accordance with the ASC NEPM¹.

1.2 Proposed Development

As shown in the development plans (provided in **Appendix A** of this report), the site is proposed to be redeveloped for a high-density residential land use, comprising a single level basement carpark, ground floor apartments and commercial tenancy and five levels of residential units. The development plans indicate that soil in the eastern and southern portions of the site (where mature trees are present) is to be retained on-site for the development. Soil within the footprint of the proposed basement is to be excavated and disposed of off-site.

1.3 Scope

The scope of the DSI included:

- Review of relevant documentation relating to the site, including Land Title Certificates and site plans (where available);
- Site history enquiries;
- Inspections of the site and immediate surrounds (undertaken on 19 May 2020 and 20 May 2020);
- Development of a CSM, including an assessment of the potential for historical site use and surrounding land uses to impact the site;
- Soil sampling at 12 locations across the site (to supplement CoPP's previous investigation locations);
- Soil vapour survey for volatile organic compounds (VOCs) using a photoionisation detector (PID);
- Installation and development of three groundwater monitoring wells at the site;
- One groundwater monitoring event (GME), including groundwater gauging and sampling;

¹ It is noted that at proposal stage, CoPP requested that a soil and groundwater sampling and analytical program be performed as part of the investigation in order to provide greater certainty regarding the contamination status of the site. On this basis, it was recommended in our proposal that a DSI be completed (as opposed to a PSI, which would satisfy the expected requirement for a 'PEA').



- Laboratory analysis of soil and groundwater samples for a comprehensive suite of organic and inorganic contaminants to supplement the sampling and analytical program previously completed by CoPP at the site;
- Implementation of a quality assurance (QA) and quality control (QC) program in accordance with Environment Protection Authority Victoria (EPA) guidelines;
- Interpretation and tabulation of analytical data and QA/QC data;
- Classification of soil for off-site disposal in accordance with EPA Publications IWRG702 and IWRG621;
- Recommendations for the site in accordance with guidelines for the assessment and management of site contamination and EPA requirements, including any further investigation or remediation that may be required and a recommendation on whether an Environmental Audit is required at the site for the proposed development; and
- Preparation of a report summarising the findings from the DSI (this report).

2. SITE DESCRIPTION

The site subject to this DSI is located in the inner south eastern Melbourne suburb of Balaclava. The site location is shown in **Figure F1**. Key features of the site are presented in **Figure F2** and are described in the sections below.

2.1 Site Details

The site was inspected by qualified PJRA staff on 19 May 2020 and 20 May 2020. The purpose of the site inspections was to observe the condition of the site and identify any potential sources of contamination to the land or groundwater. Photographs of the site taken during the site inspections are presented in **Appendix B**. The findings of the inspections and information obtained in relation to the land are summarised in the following sections. The details and features of the site are summarised in **Table 1** below. Key features of the site which were observed during the site inspections are shown in **Figure F2**.

Table 1 Summary of Site Details and Features

Address:	46-58 Marlborough Street, Balaclava, Victoria
Occupiers:	City of Port Phillip
Current Use:	Car Park
Owner:	City of Port Phillip
Area:	Approximately 1,817 m ²



Lots 1 of the following Plans: TP700921N; TP895352J; TP329426S; TP697841W; Certificate of Title: TP903892L; TP219094F; and TP592703U Title documentation is provided as part of the City of Port Phillip Due Diligence Investigation Report (CoPP 2011a) (Appendix E). **Local Government Administration:** City of Port Phillip Zoning: Mixed Use Zone (MUZ) **Environmental Audit Overlay:** There is not an Environmental Audit Overlay on the site Dianella Lane, then retail and commercial properties along Carlisle Street South: Marlborough Street, then residential properties **Adjacent Land Uses:** East: Balaclava Rail Station, then commercial and residential properties West: Residential properties The site is generally flat and level. Regional topography grades very gently to the south-west towards Port Phillip Bay. The Balaclava Rail Station Topography: (located to the direct east of the site) is positioned on raised ground (approximately 4 metres above surrounding ground level). The site comprises a public car park which occupies the central and eastern portions of the site, and a vacant lot of land which is covered by grass and woodchips in the western portion of the site. The vacant lot is fenced off **Buildings and structures:** from the remainder of the site and is accessed via a locked gate on Marlborough Street. There are no aboveground buildings or structures onsite other than fencing and lamp posts. The central and eastern portions of the site is almost entirely covered in paving ('monoblocking') associated with the car park, with the exception of **Surface Conditions:** several garden beds which have exposed soil. The western portion of the site (vacant lot) is largely covered in grass, with an area covered in woodchips. Surface drainage was observed to be satisfactory during the site inspections **Surface Drainage:** with no obvious ponding of water across the site. Garden beds were present in the central, southern and eastern portion of the site which comprised soft landscaping of vegetation and mature trees, which appeared to be in healthy condition. Vegetation: The grass in the western portion of the site (vacant lot) also appeared to be healthy.

2.2 Potential Sources of Contamination

2.2.1 Above Ground Storage Tanks

Above ground storage tanks (AGSTs) were not observed on the site during the site inspections, nor was there evidence of AGSTs being formerly present.



2.2.2 Underground Petroleum Storage Systems

No indicators of underground petroleum storage tanks (UPSSs) were observed on the site during the site inspections, nor was there evidence of UPSSs being formerly present.

2.2.3 Other Facilities and Installations

No facilities or installations of note were identified during the site inspections.

2.2.4 Storage Areas

No waste or chemical storage areas were observed during the site inspections.

2.2.5 Staining and Spillages

Minor areas of oil/grease staining were observed within several parking bays of the car park on-site. This staining was associated with minor leakage of lubricants/oil from parked vehicles. No other areas of significant staining of spillages were observed during the site inspections.

2.3 Geology

2.3.1 Natural Soil

The geology map from State Government Victoria - Department of Environment, Land, Water & Planning (DELWP) 1:50,000 indicates that the site is entirely underlain by Miocene to Pliocene age Red Bluff Sandstone. The unit comprises sandstone and conglomerate. The site geology is shown in **Figure 1** below.



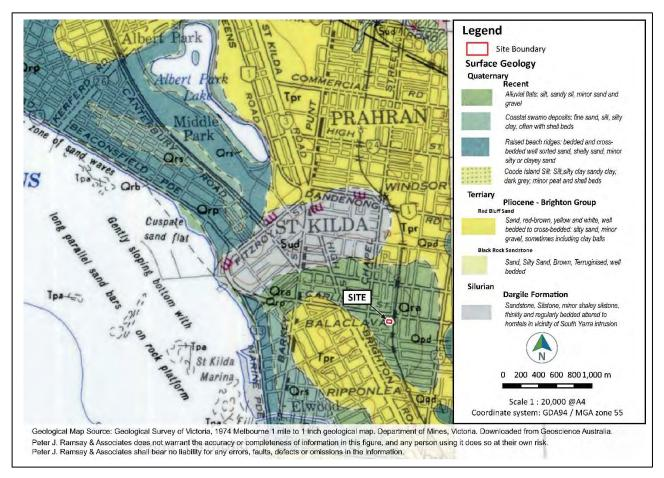


Figure 1 Site Geology

CoPP (2011a, 2011b) report that natural soil was encountered at 0.3 - 0.8 m below ground level (BGL) across the site. CoPP (2011a, 2011b) report that the natural soil comprised light brown to grey sand and grey and orange mottled silty clay. Natural soil encountered by PJRA during the DSI was generally consistent with conditions encountered by CoPP.

2.3.2 Fill

The site and surrounding areas are generally flat and level, with the regional topography grading south-west towards Port Phillip Bay.

CoPP (2011a, 2011b) report that fill ranged in thickness from 0.3 m BGL to 0.8 m BGL across the site. CoPP (2011a, 2011b) report that the fill generally comprised crushed rock, sand and brown sandy silt with roots and minor rock, charcoal, ash, coke, brick and rock fragments. Fill encountered by PJRA during the DSI was generally consistent with conditions encountered by CoPP.



2.3.3 Acid Sulfate Soil Potential

A search of CSIRO's Atlas of Australian Acid Sulfate Soils was performed as part of the searches completed by Lotsearch Pty Ltd (Lotsearch). The results of the search are provided on page 121 of the Lotsearch report (refer to **Appendix C**). The site is denoted as probability Category C with extremely low probability (1% to 5%) of occurrence of acid sulfate soils in 'small localised areas'. Therefore, in accordance with EPA Publication 655.1, *Acid Sulfate Soil and Rock*, July 2009, there is considered to be an extremely low potential for acid sulfate soils to be present on the site.

2.4 Hydrogeology

A direct groundwater investigation was undertaken involving sampling three groundwater monitoring wells installed on the site for the DSI. The locations of the groundwater monitoring wells installed at the site are shown in **Figure F3**.

A summary of the hydrogeological conditions encountered at the site is presented in **Table 2**.

Table 2 Site Hydrogeology

Depth to Groundwater:	Depth to groundwater at the site was measured at the time of sampling between 3.64 m to 3.67 m from the top of the PVC casing.
Water Table Aquifer:	The aquifer lithology comprises sandstone associated with the Red Bluff Sandstone.
Expected Aquifer Characteristics ^(a) :	Fractured or fissured, extensive aquifers of low to moderate productivity.
Groundwater Flow Direction:	Reduced standing water levels for the groundwater monitoring wells installed at the site indicate a shallow groundwater gradient flow to the south-west towards Port Phillip Bay (located approximately 1.7 km from the site). The regional groundwater flow is understood to flow south-west. Please refer to Figure F5 for a site plan showing the inferred groundwater flow direction.
Groundwater Salinity ^{(a)(b)} :	During the GME for the DSI, total dissolved solids values for groundwater beneath the site ranged between 1,000 mg/L and 1,300 mg/L. Therefore, in accordance with the State Environment Protection Policy (SEPP) (Waters), the groundwater would be classified as Segment A2-B.
Beneficial Uses of Groundwater to be Protected ^(b) :	Water dependent ecosystems and species; Potable water supply (acceptable); Potable mineral water supply; Agriculture and irrigation (irrigation); Agriculture and irrigation (stock watering); Industrial and commercial; Water-based recreation (primary contact recreation); Traditional Owner cultural values;



	Cultural and spiritual values; Buildings and structures; and Geothermal properties.
Surrounding Groundwater Users ^{(a)(c)} :	 260 groundwater bores located within 2,000 m: 30 Domestic & Stock; 35 Groundwater Investigation; 23 Domestic; 26 Sec Bores (unidentified); 11 Non-Groundwater; 11 Investigation; 1 Not Known; 50 Observation; 5 Irrigation; 1 Commercial; and 67 use not described.

Notes:

- a) As provided on Pages 73 to 91 of Lotsearch's report (Appendix C).
- b) Under the State Environment Protection Policy (Waters).
- c) The results of the search of surrounding groundwater bores are within a radius of 2,000 m.

2.5 Flora and Fauna

According to the SEPP (Prevention and Management of Contamination of Land), Maintenance of Ecosystems is a beneficial use that is to be protected for the site. In particular, as the land is almost entirely used as a public use zone (with the exception of the western portion of the site being a grass covered plot of land which is gated off from the public), the relevant ecosystems that must be protected are Modified and Highly Modified Ecosystems.

Vegetation was observed on the site during the site inspections. It is considered that the conservation value of the vegetation present at the site is low as it is predominantly comprised of introduced grasses, trees and shrubs. Therefore, a quantitative flora and fauna study was not performed for the DSI. The Planning Authority would need to determine if a qualitative flora and fauna study is necessary at the site.

3. SITE HISTORY

3.1 Information Sources

The site history of the land subject to the DSI was reviewed by PJRA in order to identify the potential for soil contamination to be present on the site resulting from historical activities. The site history information reviewed for the DSI is presented below. A request for information (RFI) was provided to CoPP at the commencement of the DSI for any available information which may be relevant to the environmental condition of the site (i.e. previous environmental assessments, historical maps etc.). In response, CoPP provided copies of the current



land title, proposed development plans, previous environmental assessments and a notice of decision to grant a Planning Permit (CoPP Reference 773/2018).

The site history was compiled from information obtained from the following sources:

- Publicly available EPA records;
- Aerial photographs of the site and surrounds held by the DELWP (as provided by Lotsearch from Page 47 to Page 57 of their report; refer to Appendix C) and Nearmap;
- Royal Historical Society of Victoria (RHSV) as provided as part of a previous environmental assessment;
- Internet search;
- Energy Safe Victoria (ESV);
- WorkSafe Victoria;
- Dial Before You Dig (DBYD);
- CoPP;
- Historical title searches (as provided by CoPP);
- Interview with previous site occupants (Metro Trains); and
- Previous environmental reports prepared for the site.

Three environmental assessments have been completed previously at the site between 2011 and 2017. The reports prepared for the previous environmental assessments are entitled:

- CoPP 2011a, 46-58 Marlborough Street, Balaclava Due Diligence Investigation, prepared by City of Port Phillip, May 2011;
- CoPP 2011b, 46-58 Marlborough Street, Balaclava Soil Remediation Plan, prepared by City of Port Phillip, 31 August 2011; and
- Golder 2017, Due Diligence Contamination and Geotechnical Desktop Assessment, prepared by Golder Associates Pty Ltd for Port Phillip Housing Association, 15 November 2017.

Copies of the aforementioned previous environmental assessments are provided in **Appendix E** to **Appendix G** of this report.

3.2 Search of Publicly Available EPA Records

The EPA compiles information including databases and documents related to contaminated sites or other sites known to the EPA. In particular, the key sources of information relating to potentially contaminated land are the EPA Priority Sites Register database, the list of properties for which a *Certificate* or *Statement of Environmental Audit* has been issued, and the map of groundwater quality restricted use zones (GQRUZs). The results of a search of these databases are provided below.



3.2.1 EPA Priority Sites Register

A search of the EPA Priority Sites Register, conducted on 15 May 2020 by Lotsearch, indicated that the site is not listed on and is not in the vicinity of a property currently listed on, the Priority Sites Register at the date last notified by the EPA. The results of the search are shown in the plan provided on page 7 of the Lotsearch report (**Appendix C**). In addition, no properties were listed on the Priority Sites Register in the suburb of Balaclava at the time of the DSI.

3.2.2 EPA List of Certificates and Statements

A search of EPA's listing of properties for which a *Certificate* or *Statement of Environmental Audit* has been issued, conducted on 3 April 2020 by Lotsearch, identified 30 properties within 1,000 m of the site where a *Certificate* or *Statement of Environmental Audit* has been issued. The results of the search are shown on the plan provided on Page 10 of the Lotsearch report (**Appendix C**), with full search results provided on Pages 11 and 12.

A detailed review of the Environmental Audit Reports for the majority of properties within 0.5 km issued with Statements was not considered necessary as the properties were located cross or down hydraulic gradient of the site and are, therefore, not considered to be potential sources of off-site contamination.

However, in August 2016, a *Statement of Environmental Audit* was issued for the property at 308 Carlisle Street, Balaclava, located approximately 110 metres north-east to the site (up inferred hydraulic gradient of the site). The review of the review of the Environmental Audit Report prepared for this property is presented in **Table 3** below. On the basis of the results of the Environmental Audit Report and in view of the relatively close proximity of the property to site (up inferred hydraulic gradient), this property is considered to present a potential off-site source of groundwater contamination at the site.

3.2.3 EPA Groundwater Quality Restricted Use Zones

The review of EPA's map of GQRUZs in Victoria, conducted on 3 April 2020 by Lotsearch, indicated that there are five properties located within 1,000 m of the site that had been declared a GQRUZ at the time of the DSI. The results of the search are shown in the plan provided on Page 13 of the Lotsearch report (**Appendix C**). The properties for which a GQRUZ has been declared are located either cross or down inferred hydraulic gradient of the site with the exception of the property located at 308 Carlisle Street, Balaclava (the Environmental Audit Report for which is reviewed in **Table 3** below and described in **Section 3.2.2** above). This property is considered to present a potential off-site source of groundwater contamination at the site.



 Table 3
 Summary of Relevant Surrounding Environmental Audits

Address, CARMs and Date of Completion	Distance and Direction from Site (Approximate)	Groundwater Monitoring Wells Installed	Groundwater Flow Direction and Aquifer	Groundwater Polluted	Beneficial Uses of Groundwater Precluded	Audit Outcome
308 Carlisle Street, Balaclava, Victoria, 3183 (73636-1) 05/08/2016	110 m north-east (up inferred hydraulic gradient of the site)	11 on-site groundwater monitoring wells and one off-site groundwater monitoring well targeting the regional aquifer and 8 monitoring wells targeting the perched water in the vicinity of UPSSs	Variable, noting groundwater mounding in the vicinity of each of the on-site UPSS pits Regionally, groundwater was assessed to flow west to south-west towards Port Phillip Bay	Yes. Concentrations of TRH, benzene, PAHs, heavy metals, sulphate, chloride, sodium, fluoride, nitrate, nitrite and total nitrogen were shown to exceed the adopted assessment criteria for the protection of beneficial uses. Concentrations of copper, zinc were considered to be naturally occurring. Concentrations of sulphate, chloride, sodium, fluoride, nitrate, nitrite and total nitrogen were considered to be representative of regional concentrations.	Maintenance of Ecosystems; Agriculture, Parks and Gardens; Stock Watering; Primary Contact Recreation; and Industrial Water Use ^{1.}	Statement of Environmental Audit issued. Beneficial uses of land at the Audit property were precluded due to PAH, TRH and heavy metal contamination identified during the Audit. The property was considered to be suitable for a high-density residential land use provided that the areas of soil with elevated contaminant concentrations were sealed with topsoil or concrete and any that exposed areas of soil with elevated contaminant concentrations were subject to remediation.

Note:

This table is based on the conclusions of the Auditor undertaking the Environmental Audit at each property. Criteria and raw data for each Audit have not been analysed.

PAH = Polycyclic Aromatic Hydrocarbon

TRH = Total Recoverable Hydrocarbon



^{1.} It is noted that at the time of the completion of the Environmental Audit Report, the SEPP (Waters of Victoria) applied. This has since been replaced by SEPP (Waters), in which different beneficial uses and groundwater segments are referred to.

3.2.4 Waste Management Facilities and Legacy Landfills

The results of a search of various databases for waste management facilities and legacy landfill sites within a 1 km radius of the site are presented on pages 15 to 17 of the Lotsearch report (**Appendix C**). Several waste transport facilities were identified by Lotsearch at properties within this zone, however, the nearest facilities located up inferred hydraulic gradient of the site are approximately 550 m away from the site and are not considered to present a potential off-site source of contamination at the site.

As shown on pages 15 to 17 of the Lotsearch report (**Appendix C**) the site is indicated to be located within a 'former waste disposal area' which was used from 1859 to 1888 (indicating filling with 'municipal wastes'). In particular, as described on Page 17 of the Lotsearch report, the original levels of the land on the property were "approximately 3 feet lower" (indicating subsequent filling). Further review of the Lotsearch report shows that property subject to filling is located at the 'St Kilda Town Hall' property, which is located approximately 400 metres west of the site, and therefore is not considered to present a potential off-site source of contamination at the site².

3.3 Review of Historical Sources

Previous land uses at the site have been determined from historical aerial photographs and site history information as reviewed for the DSI. A summary of the site history is provided in the following sections.

3.3.1 Aerial Photographs

As part of its report (**Appendix C**), Lotsearch obtained historical aerial photographs of the site for the years 1931, 1942, 1951, 1963, 1966, 1966, 1977, 1987, 1989, 2001, 2009 and 2019. The historical aerial photographs are presented on Pages 47 to 57 of the Lotsearch report. In addition, Google Earth and Nearmap (2020) images were examined to identify previous land uses on the site. A review of the historical aerial photographs is provided in **Table 4** Review of Historical Aerial Photographs.

Table 4 Review of Historical Aerial Photographs

Date and Origin	Description of Land Use/Occupant	Surrounding Land Use
1931 (Lotsearch)	The site, which comprises at least six plots of land, is occupied by several buildings (inferred residential) fronting Marlborough Street. Further detail cannot be made out due to the low resolution of the image.	Two roads and a railway appear to be present surrounding the site, consistent with the present-day configuration of Dianella Lane (north of site), Marlborough Street (south of site), and Sandringham Railway Line (east of site). Structures consistent with the present day surrounding residential dwellings and commercial

² Broad 'Melway' map references have been used to identify former waste disposal sites in the Lotsearch database. The reasoning for the identification of the site in the database as a 'former waste disposal site' is that the large area of the Melway grid which encompassed the actual 'waste disposal site' (the St Kilda Town Hall) also encompasses the site.



Date and Origin	Description of Land Use/Occupant	Surrounding Land Use
		buildings in the Carlisle Street shopping area appear to be positioned to the properties in the vicinity of the site and broader surrounding area.
1942 (Lotsearch)	The site appears essentially unchanged from the 1931 aerial photograph. However, given the clearer imagery, the individual buildings present on the site are more clearly defined and are indicated to be consistent with residential buildings. The largest of the buildings is present in the eastern portion of the site.	The surrounding land uses appear essentially unchanged from the 1931 aerial photograph.
1951 (Lotsearch)	The site appears essentially unchanged from the 1942 aerial photograph.	The surrounding land uses appear essentially unchanged from the 1942 aerial photograph.
1963 (Lotsearch)	The site appears essentially unchanged from the 1951 aerial photograph.	Apart from additional commercial/industrial development, the surrounding land uses appear essentially unchanged from the 1951 aerial photograph.
1966 (Lotsearch)	The site appears essentially unchanged from the 1963 aerial photograph.	Apart from additional commercial/industrial development, the surrounding land uses appear essentially unchanged from the 1963 aerial photograph.
1977 (Lotsearch)	The site features are difficult to make out due to the poor resolution of the image. However, the building in the eastern portion of the site appears to have been demolished.	Substantial commercial/residential redevelopment has commenced on the surrounding land since the 1966 aerial photograph. In particular, large commercial buildings and car parks have been constructed to the north and east of the site.
1987 (Lotsearch)	With the exception of one residential property in the western portion of the site, the majority of the on-site structures have been demolished and replaced by a public car park (eastern portion of the site) and a vacant lot (westernmost portion of the site).	The surrounding land appear essentially unchanged from the 1977 aerial photograph.
1989 (Lotsearch)	The site appears essentially unchanged from the 1987 aerial photograph.	The surrounding land appear essentially unchanged from the 1987 aerial photograph.
2001 (Lotsearch)	The site appears essentially unchanged from the 1989 aerial photograph.	The surrounding land appears essentially unchanged from the 1989 aerial photograph with the exception of further commercial/industrial development of the properties on the surrounding land.
2009 (Lotsearch)	The site appears essentially unchanged from the 2001 aerial photograph.	The surrounding land appears essentially unchanged from the 2001 aerial photograph with the exception of further commercial/industrial development of the properties in the surrounding land.



Date and Origin	Description of Land Use/Occupant	Surrounding Land Use
2013 (Nearmap)	The building previously present in the western portion of the site has been demolished by April 2013. By May 2013, the site is indicated to be being used as a staging area for construction activities (the redevelopment of the Balaclava Railway Station, as described in Section 3.3.10 below).	The surrounding land uses appear essentially unchanged from the 2009 aerial photograph with the exception of further minor residential/commercial development.
2015 (Nearmap)	The staging area has been removed. The land in the western portion of the site is vacant and the remainder of the site appears to be being used as a public car park (consistent with the present-day land use/configuration).	The surrounding land uses appear essentially unchanged from the 2013 aerial photograph with the exception of further minor residential/commercial development.
2019 (Lotsearch)	The site appears essentially unchanged from the 2015 aerial photograph.	The surrounding land appears essentially unchanged from the 2015 aerial photograph with the exception of further commercial/industrial development of the properties in the surrounding land.
2020 (Nearmap)	The site appears essentially unchanged from the 2019 aerial photograph.	The surrounding land uses appear essentially unchanged from the 2019 aerial photograph.

3.3.2 Royal Historical Society of Victoria

An enquiry was lodged by CoPP (2011a) with the RHSV to provide information regarding the history of the site. No information relating specifically to the site was provided by RHSV. The RHSV reports that from Sands & McDougall Directories of Victoria published between the 1860's and 1974, four private residential house were listed on the northern side of Marlborough Street with street numbers assigned in the 1890s as 46 to 60. A copy of RHSV's report is included in on Page 27 to 28 of CoPP's report (2011a) which is included as **Appendix E** of this report.

3.3.3 Internet search

A search of the Victorian Places website³ revealed the following information about the suburb of Balaclava:

- The train line from Melbourne to Brighton (which is located to the direct east of the site) was established in 1859;
- The suburb is served by trams which were first established in Chapel Street in 1886 (located ~200 metres to the west of the site); and
- By 1913, the Carlisle Street tram line was established (located ~40 metres to the north of the site).

PETER J RAMSAY & ASSOCIATES

³ https://www.victorianplaces.com.au/

A Google search for the site address did not identify any additional relevant information apart from details of the proposed redevelopment of the site as provided on CoPP's website4.

3.3.4 Historical Maps

Several georeferenced historical maps are included in the Lotsearch report (Appendix C). A compiled historical map produced by the Melbourne Metropolitan Board of Works (MMBW) between 1895 and 1897 is provided on Page 65 of the Lotsearch report. The MMBW plan shows that between 1895 and 1897 the site was occupied by seven buildings consistent with a residential land use. The surrounding properties appear to be largely residential in nature, with commercial properties fronting Carlisle Street to the north, a fire station to the north-east and Balaclava Railway Station located immediately to the east of the site.

Lotsearch also includes several historical business directories from the surrounding area. No businesses were listed previously on-site. A photograph developer/printer, electrical repair, chemist, electrical engineer, bootmakers, butcher, hairdressers, undertaker, jewellers, drapers, paint and varnish manufacturer, plumber, sheet metal works, dry cleaners, coal & wood yard, several motor garages and service stations are listed for properties in the vicinity of the site in business directories published between 1896 and 1991. These business activities are considered to pose a direct risk of soil or groundwater contamination at the site.

With respect to nearby 'features of interest' a gas pipeline is shown in the Lotsearch report to be present approximately 390 m south-east of the site. The gas pipeline is down inferred hydraulic gradient of the site and is not considered to pose a direct risk of soil or groundwater contamination at the site.

3.3.5 **Energy Safe Victoria**

ESV maintains a register of cathodic protection systems (CPSs), which are installed to protect UPSSs. ESV found no record of a CPS installed or having been installed at the site. ESV's response is provided in Appendix D.

3.3.6 WorkSafe Victoria

WorkSafe Victoria maintains a Dangerous Goods Licence database for properties which are, or have been, licensed to store dangerous goods. WorkSafe Victoria found no record of dangerous goods being licensed to be stored at the site. WorkSafe Victoria's response is provided in **Appendix D**.

3.3.7 Dial Before You Dig

A review of underground service plans provided by asset owners through DBYD revealed no evidence of underground services within the site, other than services that would normally be expected in a



⁴ http://www.portphillip.vic.gov.au/46-58-marlborough-street.htm

commercial/residential area. A copy of the search results is provided in **Appendix D**. It is noted that several street lights are present on-site, which are expected to be serviced by underground powerlines (which are not shown on the DBYD service plans).

3.3.8 City of Port Phillip

A search of the CoPP's Online Planning Register on 1 June 2020 did not identify any current planning applications relating to the site, other than the Notice of Decision (773/2018) which was provided by CoPP with the RFI and is included in **Appendix A** of this report.

3.3.9 Historical Titles

Historical titles relating to the site were reviewed by CoPP (2011a) as part of their Due Diligence Investigation (CoPP 2011a, provided in **Appendix E**). The historical title information relates to the seven separate titles which relate to the site. Legible text provided on the historical titles indicates lots were owned by individuals whose occupations (where listed), included: a brass finisher, labourer, accountant, company director, engineer and solicitor. It is noted that whilst the historic titles often provide an indication of a property owner's occupation, they do not necessarily indicate that the practices of the owner's occupation were undertaken at a property. Titles for the lots were transferred to The Mayor Councillors and Citizens of the City of St Kilda (CoPP's predecessor) between 1970 and 1988, which corresponds with the time in which the lots in the eastern portion of the site were developed as a car park.

3.3.10 Interview with Previous Site Occupants

We were advised by CoPP that from 2013 to 2015, 48 Marlborough Street was used by Metro Trains as a staging area for the renovation of Balaclava Railway Station. Mr Kenton Hall, Project Manager, Metro Trains was interviewed for the DSI on 3 June 2020 to ascertain Metro Trains' activities at the site during their occupancy and whether any potentially contaminating activities were undertaken on-site during this time.

Mr Hall advised that the car park and 48 Marlborough Street (westernmost portion of the site) were used as a staging and storage area for the renovation of Balaclava Railway Station. In particular, the car park was used to store plant and machinery and all associated fluids, fuels, oils and/or lubricants. Mr Hall said that he was not aware of any incidents or spillages of potentially contaminating substances that could have caused contamination at the site.

Regarding ground disturbance on-site during Metro Trains' occupancy, Mr Hall advised that 'clean fill' was imported onto site and stored in the car park to be utilised for the construction of the present day elevated walkway which provides access to Balaclava Railway Station (located to the direct east of the site). Mr Hall also stated that he was unaware of any fill material being imported and used on-site. Mr Hall noted that some material was removed from the Balaclava Railway Station property to the direct east of the site, with the excavation encroaching into the easternmost boundary of the site. Mr Hall said that this material was identified



to contain elevated concentrations of PAH's (in particular benzo(a)pyrene (B(a)P)) and was classified for offsite disposal as Category A contaminated soil. It is noted that this classification is consistent with the findings of CoPP's 2011 assessments (2011a; 2011b).

3.4 Previous Environmental Assessments

As described in **Section 3.1** above, three environmental assessments have been previously completed at the site. These are described in **Sections 3.4.1** to **3.4.3** below. Copies of the previous environmental assessments are provided in **Appendix E** to **Appendix G** of this report. Sample locations from the previous environmental assessments are shown on **Figure F3** of this report.

3.4.1 City of Port Philip's Due Diligence Investigation, May 2011

The results of a due diligence investigation completed on-site are provided in CoPP's report of 10 May 2011 (CoPP 2011a, **Appendix E**). Pertinent aspects of CoPP's report (2011a) are summarised as follows:

- The report and associated field works were completed by CoPP's 'in-house' Site Contamination Advisor, Mr Darren Pendergast;
- The due diligence investigation included site history enquiries, a site inspection and a soil sampling and analytical program;
- CoPP reported that site was used for residential purposes from the late 1800s up until 1978 and 1979, when the easternmost portion of the site was acquired by CoPP and developed for a carpark;
- At the time of the investigation 46 Marlborough Street (westernmost portion of the site) was vacant, a
 residential dwelling (including a weatherboard house with a sheet metal roof, a sheet metal shed and
 concrete paths) occupied 48 Marlborough Street (western portion of the site) and a car park occupied
 50-58 Marlborough Street;
- No potentially contaminating above or below ground infrastructure was identified on-site by CoPP during the investigation;
- The soil sampling program comprised drilling of seven boreholes using a hand auger on a systematic grid (labelled BH1 to BH7) across the site. These works were completed internally by the site contamination advisor within CoPP;
- Near surface fill was observed at all sample locations to comprise sandy topsoil with regular brick, basalt rocks, charcoal and ash. Wood chips mulch and toppings were also described as present in the near surface of garden bed areas;
- Natural soil was observed underlying the fill material at the majority of sample locations and was observed to comprise silty clay with sand;
- Soil samples were analysed for a broad range of organic and inorganic contaminants (including the EPA Publication IWRG621 'screen');



- The results of chemical analysis showed elevated concentrations of heavy metals, B(a)P and total PAHs exceeding various health-based criteria and threshold concentrations for soil hazard categories (for off-site disposal) as provided in EPA Publication IWRG621; and
- CoPP concluded that the majority of the fill layer at the site (upper soil profile) was classified as Category C Contaminated Soil if it were to be disposed of off-site.

It is noted that the boreholes drilled by CoPP for the investigation (2011a) were 65 mm in diameter, however the ASC NEPM indicates that bores must be 150 mm in diameter (i.e. to readily allow identification of asbestos containing material in the soil). Furthermore, a PID was not used by CoPP for the soil sampling program to screen soil samples for ionisable vapours. Notwithstanding this, the data collected by CoPP (2011a) as part of the investigation are considered to be suitable and the results of CoPP's investigation (2011a) have been considered in this DSI (as described in **Section 7** below).

3.4.2 City of Port Philip's Soil Remediation Plan, August 2011

The results of a limited soil remediation plan completed on-site are provided in CoPP's report of 31 August 2011 (CoPP 2011b, **Appendix F**). Pertinent aspects of CoPP's report (2011b) are summarised as follows:

- The report and associated field works were completed by CoPP's 'in-house' Site Contamination Advisor, Mr Pendergast (as per CoPP 2011a);
- The limited soil remediation plan included review of the due diligence investigation (CoPP 2011a), a site inspection and a soil sampling and analytical program;
- The soil sampling program comprised drilling of twelve additional boreholes using a hand auger on a systematic pattern (labelled BH8 to BH19) in order to augment the boreholes from the previous investigation (CoPP 2011a) and provide sufficient data for the classification of the soil for off-site disposal;
- Near surface fill was observed at all sample locations to comprise sandy silt, sand and crushed rock;
- Natural soil was observed underlying the fill material at the majority of sample locations and comprised silty clay with sand;
- Results of chemical analysis showed elevated concentrations of heavy metals, B(a)P and total PAHs
 exceeding various health-based criteria and threshold concentrations for soil hazard categories (for offsite disposal) as provided in EPA Publication IWRG621; and
- In accordance with EPA Publication IWRG621, CoPP concluded that the majority of the fill material (upper soil profile) was classified as Category C Contaminated Soil for off-site disposal purposes, with isolated areas of Category A and B Contaminated Soil. With the exception of the natural soil at BH13 in the northern portion of 48 Marlborough Street, CoPP concluded that natural soil material at the site was classified as Fill Material in accordance with EPA Publication IWRG621.

The same minor non-conformances with respect to guidance provided in the ASC NEPM (i.e. use of a PID and borehole diameter) as described in **Section 3.4.1** above in relation to the due diligence investigation



(CoPP 2011a) are noted to have occurred for the limited soil remediation plan (CoPP 2011b). Notwithstanding, this, the data collected by CoPP (2011b) for the soil remediation plan are considered to be suitable and the results of CoPP's sampling (2011b) have been considered in this DSI (as described in **Section 7** below).

3.4.3 Golder's Due Diligence Contamination and Geotechnical Desktop Assessment, November 2017

The results of a desktop assessment are provided in Golder's report of 15 November 2017 (Golder 2017, **Appendix G**). Pertinent aspects of Golder's report (2017), are summarised as follows:

- The report was prepared for due diligence and included consideration of contamination and geotechnical aspects relating to the site;
- CoPP's investigation reports (2011a; 2011b) were reviewed by Golder as part of their assessment;
- Golder did not report any shortcomings associated with the previous investigations performed by CoPP (2011a; 2011b);
- Golder utilised the data obtained from the previous investigations performed by CoPP (2011a; 2011b)
 to provide cost estimates for the off-site disposal of soil at the site for the proposed redevelopment
 (principally the basement excavation);
- Prior to acquisition of the site, Golder recommended that the 'environmental sign off requirements' is confirmed with the Responsible Planning Authority; and
- Based on the available information and the identified risks, the contamination management strategy for the site was recommended by Golder as follows:
 - o Confirm the environmental sign off requirements for the site (if any).
 - If an Audit is required, appoint an Auditor and confirm any soil or groundwater assessment requirements.
 - Based on the further assessment, a Soil Management Plan should be developed to support the site excavation for development.
 - Following completion of the soil removal and assessment of groundwater (if required by audit), a
 contamination validation report would be prepared verifying the condition of the site and to support
 an Environmental Audit (should this be triggered).

3.5 Summary of Site History

The site history is summarised in **Table 5** below.



Table 5 Site History Summary

Approximate Date Range	Description
1895 - 1977	The site appears to have been occupied by seven individual residential properties (buildings fronting Marlborough Street) with associated gardens at the rear (fronting Dianella Lane). By 1979, two residential buildings in the easternmost portion of the site had been demolished and replaced by a car park. The properties surrounding the site during this time are indicated to have been used for residential and commercial/retail purposes (including commercial activities (i.e. dry cleaning and a service station) which have the potential to cause groundwater contamination which may impact the site). From 1859, the Sandringham Railway Line has been present immediately east of the site.
1977 - 2013	With the exception of the lot at 48 Marlborough Street (western portion of the site) by 1987, all residential buildings at the on-site had been demolished and replaced by a public car park (eastern portion of site) or were vacant (westernmost portion of site). During this time properties surrounding the site are indicated to have been used predominantly for residential and retail/commercial purposes (including commercial activities (i.e. dry cleaning) which have the potential to cause groundwater contamination which may impact the site).
2013 - 2015	By mid-2013, the residential buildings located the lot at 48 Marlborough Street (western portion of the site) had been demolished. Between 2013 and 2015, the site was used by Metro Trains as a staging area for the redevelopment of Balaclava Railway Station. During this time properties surrounding the site are indicated to have been used predominantly for residential and retail/commercial purposes (including commercial activities (i.e. a service station) which have the potential to cause groundwater contamination which may impact the site).
2015 – 2020 (Present)	The western portion of the site remains vacant and the central and eastern portions of the site continue to be used as a public car park. The properties surrounding the site are indicated to be used predominantly for residential and retail/commercial purposes. A service station previously located at a nearby property on Carlisle Street (to the north of the site) was decommissioned in circa 2016, with residual groundwater pollution present which may impact the site.



4. CONCEPTUAL SITE MODEL

Based on a review of the site history, site description and site inspections, a CSM has been developed in order to evaluate the potential on-site and off-site contamination sources, exposure pathways and receptors. The CSM is also used to identify any data gaps which may require further investigation.

4.1 Summary of Site Characteristics

The site characteristics are described in detail in **Section 3** and summarised in this section as part of the CSM.

The site is located in a predominantly commercial and residential area. The topography at the site and in the surrounding area is generally flat and level. The site is indicated to have been occupied by seven residential properties from at least 1895 until circa 1979. By 1979, the two residential buildings in the easternmost portion of the site were demolished and replaced by a public car park. With the exception of the lot at 48 Marlborough Street (western portion of the site) by 1987, all residential buildings at the on-site had been demolished and replaced by a public car park (eastern portion of site) or were vacant (westernmost portion of site). By mid-2013, the residential buildings located the lot at 48 Marlborough Street (western portion of the site) had been demolished. Between mid-2013 and 2015, the site was used by Metro Trains as a staging area for the redevelopment of Balaclava Railway Station. At the time of this DSI, the western portion of the site was vacant and unoccupied. The remainder of the site continued to be used as a public car park. The ground surface of the present-day car park was observed to be in fair to good condition with several cracks, but no obvious staining observed on the ground surface during the inspections for the DSI.

Review of plans available from asset owners did not identify any underground facilities located at the site other than services that would normally be expected in an urban residential or light commercial area.

The site is underlain by gravel, sand, and silt associated with the Pleistocene to Holocene alluvium deposits. These beds typically comprise gravel, sand and silt, variably sorted and rounded, generally unconsolidated, including deposits of low terraces and floodplain deposits.

Groundwater has been encountered less than 5 m BGL and is indicated to be migrating in south-westerly direction towards Port Phillip Bay which is located approximately 1.5 km from the site. The nearest extractive groundwater use is located approximately 590 metres west of the site (Bore ID WRK046975, registered for domestic & stock).



4.2 Potential Sources, Mechanisms of Contamination and Contaminants of Concern

The potential sources of soil and groundwater contamination, mechanism(s) of contamination and contaminants of concern identified during the DSI are summarised in **Table 6**.



Table 6 Potential Sources and Mechanisms of Contamination and Contaminants of Concern

Potential Sources of Contamination	Mechanisms of Contamination	Contaminants of Concern	Risk Rating ¹
On-site Sources:			
Hazardous building materials (e.g. potential lead paint, galvanised iron and asbestos cement sheet) associated with the historical buildings.	Mobilisation during historical construction, demolition, and/or renovation activities, or through deterioration of the buildings over time, causing contamination of the near surface soil. Redundant services which may have been constructed from hazardous materials (i.e. asbestos pipes etc.). Asbestos material used in the construction of the on-site buildings.	Heavy metals (e.g. lead, zinc) and asbestos.	Low
Contaminated fill which may have been historically imported onto the site.	Distributed in an area where fill may have been spread on-site. Downward migration of leachable contaminants.	A broad range of organic and inorganic contaminants depending on source, but often comprising heavy metals, PAHs, cyanide and asbestos.	Moderate to High
Oil and lubricant spills associated with leakages from vehicles at the site during its use as a car park.	Downward migration from the surface through the soil profile where there are joints and cracks in the surface asphalt. Contaminants can be localised in the vicinity of drains of areas where there are cracks or joints in sealed surfaces.	TRHs, MAHs, PAHs and VOCs.	Low
Oil, fuel and lubricant spills associated with the storage of plant machinery during the sites use as a staging area for the renovation of Balaclava railway station.	Downward migration from the surface through the soil profile where there are joints and cracks in the surface asphalt. Contaminants can be localised in the vicinity of drains of areas where there are cracks or joints in sealed surfaces.	TRHs, MAHs, PAHs and VOCs	Low
Wastes which may be dumped at the site by member of the public (particularly on the boundaries of the site (ornamental garden beds) and in the vicinity of the clothing recycle bins located in the south-west portion of the site and a municipal waste bins ('wheelie bins') in the southern and eastern portions of the site)	Downward migration from the surface through the soil profile in unsealed areas of the site.	A broad range of organic and inorganic contaminants depending on waste, but often comprising heavy metals, TRHs, PAHs and asbestos.	Low
Use of chemicals for the control of pests and weeds during former residential use of site.	Downward migration from the surface through the soil profile in unsealed areas of the site.	Herbicides and pesticides including heavy metals, OCPs and OPPs.	Low



Potential Sources of Contamination	Mechanisms of Contamination	Contaminants of Concern	Risk Rating ¹
Off-site Sources:			
Commercial and industrial land uses within the surrounding area including a motor garage and dry cleaners.	Downward and lateral migration of contaminants from the surface through cracks and joints in the flooring into the soil profile and groundwater. Any defect in the concrete slab on-site may provide a preferential pathway for the migration of vapour contamination onto the site from off-site sources	A wide range of organic and inorganic contaminants including heavy metals, TRHs, MAHs, PAHs, VOCs and phenols.	Low to Moderate
Contaminated soils associated with the construction of the railway line immediately to the east of the site.	Downward migration from the surface through the soil profile in unsealed areas of the site.	Heavy metals, PAHs	Low to Moderate

Notes:

MAH = Monocyclic Aromatic Hydrocarbon

PAH = Polycyclic Aromatic Hydrocarbon

PCB = Polychlorinated Biphenyl

OCP = Organochlorine Pesticide

OPP = Organophosphate Pesticide

TRH = Total Recoverable Hydrocarbon

VOC = Volatile Organic Compound

1. Risk ratings are qualitative only and are based on the likelihood of contamination being present that would present a significant financial liability for the site. In most instances further investigation would be necessary to quantify the liability.



Soil Contamination

The potential for soil contamination to have occurred at the site due to on-site sources is considered to be low on the basis of the nature of historical site activities. The historical residential properties were constructed prior to 1895 and therefore, it is considered unlikely that the fabric of the buildings or associated services on-site contained significant quantities of hazardous building materials which may have caused significant soil contamination at the site. In view of the relatively flat nature of the site, it is considered that only minor (if any) fill material would have been used in the construction of the historical buildings at the site.

Based on historical plans and field observations, there is the potential that limited fill may have been imported onto the site for site levelling purposes. As imported fill may contain elevated leachable contaminant concentrations and asbestos containing materials, the potential for contamination to have occurred across the site due to the impacts of fill is considered to be moderate.

There is considered to be low to moderate potential for soil contamination to have occurred from off-site sources as there was no surface evidence of potential contamination resulting from leachates or wastes entering the site from adjacent properties observed during the site inspections. Historical sources of potential contamination have been identified up-gradient of the site including a former garage and dry cleaners. However, there was no obvious evidence of contamination associated with these sources identified during the site investigation. In addition, due to the topography of the site and surrounds, sediment and surface water drainage from adjacent properties is unlikely to have impacted the site historically. Elevated contaminant concentrations have previously been identified in soil in the eastern portion of the site (CoPP 2011a; 2011b), these concentrations are likely associated with the construction and/or operation of the adjacent Sandringham Railway Line.

On the basis of the CSM, a soil sampling and analytical program was completed for this DSI to augment the investigations previously completed by CoPP (2011a; 2011b).

Groundwater Contamination

Geology beneath the site and its immediate surrounds is understood to comprise layers of silt, sand and gravel which is likely to allow the downward migration of contaminants into the groundwater beneath the site. It is considered that there is a potential for groundwater at the site to be contaminated from the leakage of lubricants/oils from vehicles parked at the site and from any leachable contaminants which may be present in the soil at the site. Off-site sources in the surrounding area, including dry cleaners and a motor garage represent a potential source of contamination.

Based on the depth of groundwater being approximately less than 5 metres BGL and on the basis of the commercial use of neighbouring properties (including those located up/cross inferred hydraulic gradient of the site), there is considered to be a moderate potential for groundwater contamination to have occurred from off-



site sources. In view of this, and on the basis that the proposed development includes a basement, a direct groundwater investigation was performed as part of this DSI.

Soil Vapour/Ground Gas Contamination

There is considered to be a low potential for soil vapour impacts to occur based on potential sources identified within the immediate area surrounding the site. Overall, the risk of ground gas (e.g. methane and carbon dioxide) impacts on the site is considered to be low on the basis of the low potential for any fill at the site to have contained significant quantities of organic materials (which may give rise to ground gas generation) and the likely low volume of any such fill.

4.3 Human and Ecological Receptors

Based on the proposed use of the site for mixed land use (commercial and high-density residential) with potentially accessible soil, the following potential receptors are relevant:

- Child and adult residents of the proposed development living within the potential dwellings;
- Child and adult visitors to the proposed development;
- Adult occupants of the proposed development, working within commercial areas;
- Maintenance and construction workers,
- Current and future users of groundwater on site and in the immediate vicinity of the site;
- Human and ecological receptors within off-site and down-gradient receiving environments;
- Ecological receptors (excluding poultry) associated with areas of garden/accessible soil;
- Child and adult residents/visitors of the proposed development consuming produce grown at the site;
 and
- Child and adult residents/visitors of the proposed development playing, working etc. in areas of garden/accessible soil, including in private gardens and public open space.

4.4 Potential Exposure Pathways

In view of the results of the site history review and site inspections, the following potential exposure pathways would be expected to occur for mixed land use with potentially accessible soil:

- Exposure to contaminants by adult and child residents and adult commercial workers, who may come into contact with contaminated soil;
- Exposure to contaminants in soil by adult and child residents who may consume produce grown at the site;
- Exposure to contaminants in soil, soil vapour and groundwater by maintenance and construction workers involved in sub-surface excavations at the site or on surrounding properties;
- Exposure to ecological receptors in areas of garden/accessible soil and down-gradient receiving environments; and
- Exposure to potential contaminants by groundwater users.



Based on the current CSM, there is considered to be an overall low risk of a complete exposure pathway associated with exposure to elevated concentrations of volatile soil vapours or ground gasses. As such, the need for a direct soil vapour/ground gas investigation at the site should be determined on the basis of the results of the recommended soil sampling program.

5. DATA QUALITY OBJECTIVES FOR ASSESSMENT

The ASC NEPM and Australian Standard (AS) 4482.1-2005 recommend that data quality objectives (DQOs) be implemented during the investigation of potentially contaminated sites. The DQO process is a systematic planning process used to define the objectives of a site assessment and to allow an appropriate sampling and analysis plan to be developed to achieve those objectives. This is necessary to ensure that an investigation is performed in a systematic, structured and efficient manner. The process involves seven distinct steps:

- Step 1. State the problem;
- Step 2. Identify the decision/goal of the study;
- Step 3. Identify the information inputs;
- Step 4. Define the boundaries of the study;
- Step 5. Develop the analytical approach;
- Step 6. Specify performance or acceptance criteria; and
- Step 7. Develop the plan for obtaining data.

DQOs regarding the amount, nature and quality of data have been established for this investigation. The DQOs have been chosen to ensure that the data obtained during the program are sufficient to adequately characterise the contamination on the site so that an appropriate assessment of health and environmental risks resulting from any contamination present on the site can be made for its current or proposed land use. The DQOs established for this investigation are provided in **Table 7**.

Table 7 Data Quality Objectives

DQO Step	DQO Adopted
Step 1: State the Problem	
Objective	Provide a screen of the site for potential contamination and allow the magnitude and extent of contamination to be identified so that appropriate risk-based management strategies can be developed.
Contamination issue(s) to be addressed	Various on-site and off-site sources as outlined in the CSM.
Reason for investigation	To classify on-site soil for disposal and investigate the potential on-site and off-site contaminative issues outlined in the CSM.
Project team	Mr Peter Ramsay and expert support team including suitably qualified environmental scientists and engineers employed by Peter J Ramsay & Associates.
Community concern issues	None identified.
Regulatory authorities	EPA.
Local government	City of Port Phillip.



DO	QO Step	DQO Adopted		
Ste	Step 2: Identify the Decision/Goal of the Study			
•	Identify Decision	Are the contaminant concentrations above the acceptance criteria for the DSI, including ecological and human health criteria, and aesthetic based considerations?		
		Are there unacceptable human health or ecological risks posed by the current condition of the site?		
•	Goal of the Study	Characterisation of the natural background and anthropogenic concentrations of contaminants at the site.		
		Classification of natural and anthropogenic soils at the site for off-site disposal.		
•	Alternative actions	The contaminant concentrations pose an unacceptable risk to either human health or ecological receptors that may occupy the site in the future and therefore will require further remediation or management.		
		The contaminant concentrations do not pose an unacceptable risk to either human health or ecological receptors that may occupy the site in the future and therefore there is no requirement for further remediation or management.		
Ste	p 3: Identify the Information Inputs			
•	Media to be collected	Measurement of the concentrations of the contaminants of potential concern in soil and groundwater samples.		
•	Environmental parameters to be measured	Potential contaminants in the soil and groundwater indicated by the site history review, CSM and site inspections, and EPA and ASC NEPM guidelines.		
•	Site criteria	Natural background levels and acceptable guideline values.		
•	Analytical methods	National Association of Testing Authorities (NATA) approved methods and methods endorsed in the ASC NEPM.		
•	Field screening	Presence/absence of fill or debris, use of a PID, and visual and olfactory observations.		
•	Additional information to be considered	The results of previous investigations and monitoring undertaken at the site (where available) including:		
		Previous and existing site features;		
		Expected subsurface soil profile; Data gaps identified from previous investigations; and		
		Findings from Environmental Audits of nearby properties.		
Ste	p 4: Define the Boundaries of the Study			
•	Geographic Area of the Investigation	Undertake the investigation within the geographic boundary of the site.		
•	Definition of Sampling Unit	The laboratory supplied bottle/jar.		
•	Smallest Unit on which Decisions or Estimates will be Made	An appropriately assessed, collected, logged and field screened sample.		
•	Population of Interest	The top 3 m of the soil profile in relation to potential human health and aesthetic risks.		
		The top 2 m of the soil profile in relation to potential ecological risks. The unsaturated zone in relation to potential risks to groundwater.		
•	Separation of Populations	The site may be divided into different populations based on strata encountered during the investigation works (Domains).		
•	Temporal Boundaries	The timeframe of the sampling program.		
•	Practical Constraints	The use of non-destructive drilling techniques for soil in the top 1 m of the soil profile, which may compromise data from those samples. Access and health and safety restrictions.		



DQO Step DQO Adopted Step 5: Develop the Analytical Approach (or Decision Rule) Soil samples: The true mean of the contaminant concentrations, to be Statistical parameter(s) of interest estimated by determining the 95% upper confidence limit (UCL) of the mean. In addition, the standard deviation and maximum will be determined. Where there are insufficient data to calculate the 95% UCL, the maximum will be used. The maximum concentration will be used to evaluate potential acute risks to human health and the environment. Tier 1 screening criteria for a residential land use with areas of open Screening level accessible soil including the relevant Ecological Investigation Levels (EILs)/Ecological Screening Levels (ESLs), Health Investigation Levels (HILs)/Health Screening Levels (HSLs) and Total Petroleum Hydrocarbon (TPH) management limits as specified in the ASC NEPM. Where there are no criteria for certain analytes specified in the ASC NEPM, the Canadian SQGs for the Protection of Environmental and Human Health and United States Environment Protection Agency (USEPA) ecological soil screening levels (Eco-SSLs) will be considered. For groundwater, criteria relevant to the proposed land use (per the ASC NEPM) and the groundwater TDS (per protected beneficial uses as provided in the SEPP (Waters)) will be considered. Decision rules Contaminant concentrations above natural background are not considered to be significant for all land uses, unless those naturally elevated contaminants may present an unacceptable risk to the environment (e.g. naturally occurring asbestos deposits). The 95% UCL of the mean should not be above the relevant ecological and health-based guideline values. In addition, the standard deviation must not be greater than 50% of the guideline and no single value should be greater than 250% of the guideline values. Individual contaminant concentrations should not be above the guideline values protective of risks to groundwater, explosive hazards, buildings and structures, and maintenance workers in subsurface trenches. Where the above conditions are not met, the soil must be demonstrated by risk assessment to not present an unacceptable risk for the proposed land use. The soil should not contain anthropogenic materials, staining or odour that would be offensive to the senses of human beings in the context of the applicable land use. The soil should not be corrosive to buildings and structures. Underground facilities that are potential sources of contamination should be identified and, where appropriate, removed. Where contaminant concentrations are above the acceptable guideline Alternative actions values and are not attributed to natural background, the following will be employed: Utilisation of statistics and comparison to acceptable guideline values to evaluate potential risks. Site specific risk assessments. Evaluation of risk to other media including groundwater, surface water and air. Evaluation of need for further investigation and/or remediation or management. The laboratory limits of reporting must be below the adopted criteria Appropriate measurement levels wherever practicable.



DO	QO Step	DQO Adopted
•	Acceptable error limits	
	- Blanks	Contaminants of concern should not be detected or should not be present above background concentrations.
	 Recovery of spikes 	Recovery should range between 70% and 130%.
	 Relative Percent Differences (RPDs) for field QC samples 	RPDs >30% should be investigation to determine the cause of the discrepancy (as per ASC NEPM).
		RPDs >50% may compromise the data for inorganic analytes as per AS 4482.1.
		AS 4482.1-2005 also states that the variation can be expected to be higher for organic analytes than for inorganics, and for low concentrations of analytes. Based on Peter J Ramsay & Associates experience, RPDs up to 70% are considered to be acceptable for organic species.
		Where the duplicate results are lower than five times the detection limit, the USEPA methodology indicates that the results are valid if the difference between the results for the duplicate soil sample is equal to or less than twice the detection limit.
		The level of error must be considered when interpreting the data set relevant to the RPDs.
	 RPDs for laboratory QC sample 	Method blanks should not return any positives on analysis.
		RPDs >35% may compromise the data for duplicate soil samples.
		Control samples should generally give a recovery of 70-130%, depending on the chemical and medium.
•	Summary "Ifthenelse" decision rule	If the contaminant concentrations are above the applicable criteria then remediation or management will be necessary, or else if the contaminant concentrations are below the applicable criteria, then remediation or management will not be necessary.
Ste	ep 6: Specify Performance or Acceptance	e Criteria
•	Null hypothesis	Sampled soils and groundwater are contaminated above the relevant criteria values.
•	Consequences of making incorrect decisions from the test	Contaminated soil and groundwater that may present an unacceptable risk to human health and the environment remains at the site.
		Contravening the relevant legislation.
		Removal of uncontaminated soil unnecessarily, resulting in increased costs and time delays for the project, or compromising other beneficial uses.
•	Decision errors	The use of conservative acceptance criteria will ensure that the site is not considered to be uncontaminated when in fact it is.
•	Acceptable limits on the likelihood of making decision errors - alpha (α) and beta (β) values	α = 0.05 (represents the probability of determining that soil is classified as uncontaminated when it is in fact contaminated (Type I error). β = 0.2 (represents probability of determining that the soil is
C+-	p 7: Develop the Plan for Obtaining Data	contaminated when it is in fact uncontaminated (Type II error).
316		Refer to Section 6 .
•	Sampling and analysis design	
•	Quality assurance procedures Operational details and theoretical	Refer to Section 6 . The samples are representative of soil and groundwater in the vicinity
	assumptions	of the sample location.



6. SAMPLING AND ANALYSIS QUALITY PLAN FOR ASSESSMENT

The field activities undertaken as part of the assessment for the DSI comprised soil sampling at twelve (12) grid-based sampling locations and the installation and development of three (3) groundwater monitoring wells on 19 and 20 May 2020, and the sampling of three (3) groundwater monitoring wells on 26 May 2020. The results of the assessment for the DSI are discussed in **Section 7**.

The assessment was performed according to:

- EPA guidelines;
- ASC NEPM;
- Australian and New Zealand Guidelines for the Assessment and Management of Contaminated Sites (ANZECC/NHMRC 1992);
- Australian Standard AS 4482.2 1999, Guide to the Sampling and Investigation of Potentially Contaminated Soil, Part 2: Volatile Substances, 5 September 1999, Standards Australia; and
- Australian Standard AS4482.1-2005: Guide to the Investigation and Sampling of Sites with Potentially Contaminated Soil - Part 1: Non-volatile and Semi-volatile Compounds, 2 November 2005, Standards Australia.

6.1 Soil Sampling Program

Details regarding the soil sampling and analytical program are described in Table 8 below.

Table 8 Description of the Soil Sampling and Analytical Program

Item	Description
Sample Design and Frequency	Soil samples were retrieved from a total of soil sample locations (labelled SB01 to SB12) drilled on-site to augment the locations previously sampled by CoPP (2011a; 2011b). The PJRA soil bores, together with CoPP's previous locations provide a suitable grid based sampling program for the site in accordance with AS448.1-2005 and to adequately classify on-site soils for off-site disposal (per EPA Publication IWRG702). The sample locations are shown on the site plan in Figure F3 .
	Sample locations were referenced to existing ground features and positioned subject to on-site services, subsurface conditions and other constraints which were encountered during fieldwork activities.
Staffing	Qualified and experienced environmental consultants performed the sampling activities under my direction. Relevant staff initials are noted on documentation.
Underground Service Clearance	Prior to drilling, DBYD Plans and site plans were reviewed to identify the locations of over-head and underground utilities. An underground services locator also engaged to clear to soil sampling locations and identify any detectable underground infrastructure.
Drilling Method	The paving block surface at SB05 and SB07 were penetrated using a crowbar.



Item	Description
	Boreholes were drilled using a post hole digger to the maximum depth of fill material into the top of natural soil (where conditions permitted). The boreholes were a minimum of 150 mm in diameter. Once natural soil had been reached, the bore was completed using a 100 mm diameter stainless steel hand auger. Boreholes were backfilled following soil sampling activities with soil placed back into the boreholes in the order in which it was extracted
	and the paving blocks (at locations SB05 and SB07) reinstated using traffic grade concrete.
Sample Procedures - Initial Assessment	Representative soil samples were retrieved directly from the near surface or post hole digger/hand auger using a clean (decontaminated) trowel and/or a gloved hand.
	Soil samples were generally collected from 0.1 m, 0.5 m and 1.0 m BGL, or where there was a change in lithology or where evidence of contamination was identified.
	For each soil sample, one 250 mL laboratory supplied glass jar sealed with a Teflon-lined lid was used.
	Samples were immediately transferred to the sample containers. The jars were filled with soil to minimise the headspace present above the soil sample in each jar. This method of sampling ensures that the loss of volatiles during sample storage is minimised.
	Further detail regarding the sampling procedures is provided in Peter J Ramsay & Associates' Sampling Quality Assurance Plan (SQAP), which is presented in Appendix H .
Field Testing	A sub-sample was placed in a zip lock bag for field testing using a PID in order to provide an initial qualitative screening of the degree of contamination of the soil with volatile organic compounds. Further detail regarding the methodology for the headspace soil vapour survey is presented in the SQAP.
	The PID used was a 10.6 eV MiniRae 2000 PID calibrated to read "isobutylene equivalent v/v" (ppm).
	The PID is regularly calibrated following procedures in the SQAP. The PID readings are presented on the Soil Profile Logs (Appendix I).
Decontamination procedures	
Decontamination procedures	All equipment in contact with contaminated soil was decontaminated between samples and sample locations utilising the following procedures:
	Removal of encrusted material;
	Scrubbing using laboratory grade phosphate free detergent;
	Rinsing with water of potable quality; and Final rinsing with deignised water.
Campling Namanalatura	Final rinsing with deionised water. Fach comple container was labelled with a comple number which.
Sampling Nomenclature	Each sample container was labelled with a sample number which consists of the site identifier, sample location number, and date of sample collection.
	The labelling system identifies the origin of each soil sample collected, e.g. 991/SB01_0.0_0.1 as follows:
	• 991 = The site identifier
	SB01 = Borehole Name O 0 0 1= Pefers to the depth at which the sample was taken.
	 0.0_0.1= Refers to the depth at which the sample was taken The sample numbering convention is not followed where it is necessary to conceal the identity of duplicate samples. In such cases, a fictitious sample location number is used. For example, DUP01 etc (see below).
Sampling Storage, Transport and Tracking	Only clean, laboratory supplied containers with appropriate preservatives (if necessary) were used. Samples were stored in chilled and insulated containers whilst on-site,
	prior to delivery to the laboratories.



Item	Description		
	Chain of Custody (COC) documentation detailing the required analyst accompanied the samples to the laboratory (Appendix J). Samples were delivered to the laboratory within applicable holding times.		(Appendix J).
Field Records	Specific field proforma were filled in for each borehole describing the characteristics of the soil profile including observations of odour and staining, and results of field tests.		
Analytical Suite – Initial Assessment	Heavy Metals; TRHs; MAHs; PAHs; Phenols; PCBs; Organochlorine Pesticides Chlorinated hydrocarbons; Halogenated benzenes;	(OCPs);	Halogenated hydrocarbons; Organophosphate Pesticides (OPPs); Asbestos; pH; and Cation Exchange Capacity (CEC).
Laboratories	Primary Laboratory: Eurofin Secondary Laboratory: ALS		
NATA Accreditation	Each laboratory is NATA accredited for the analyses and the laboratory reports contain a NATA accreditation stamp with its accreditation number and site number.		
Quality Assurance Procedures	 The QA procedures, actions, checks and decisions implemented during this investigation included: The utilisation of appropriate sampling methods in accordance with the EPA and ASC NEPM guidelines, and Peter J Ramsay & Associates' SQAP (Appendix H); Calibration of field instruments; Use of standardised field forms including a site inspection proforma, soil profile logs and COC documentation; Appropriate sample handling and transportation; Comparison of laboratory analytical results against field observations and instrument measurements; The collection of QC samples; Implementation of internal laboratory QC analyses; and The use of NATA registered laboratories (primary and secondary) and methods. 		
QC Testing – rinsate and trip blank samples	Rinsate and trip blanks were collected on each day that soil sampling was performed. Rinsate blanks are samples of deionised water collected from the field equipment after decontamination. They are used to determine the effectiveness of the decontamination procedures. The trip blank is carried through the sampling program, transported with the samples to the laboratory and stored with the samples. They are used to identify laboratory errors or to identify sources of contamination due to sample storage and handling.		
Blank Sample Nomenclature	Sample Date	Rinsate ID	Trip ID
	19/05/2020	991/RB01	991/TB01
	20/05/2020	991/RB02	991/TB02
QC Testing – field duplicate frequency	Field split duplicate soil s approximately 5% of the		ollected at a frequency of analysed at the primary



Item	Description		
	laboratory. These were sent to a secondary laboratory for analysis as a check on the accuracy of the sampling and analytical procedures. Field blind replicate samples were collected at a frequency of approximately 5% of the total number of primary samples. These were sent for analysis to the primary laboratory as a check on the precision of the analyses. The blind replicate samples were labelled with a sample identification number different to its primary sample number in order to conceal its identity.		
	Samples were split in the field to form the primary sample, split duplicate sample and blind replicate sample. Sample splitting was undertaken without mixing to avoid loss of volatiles (if present).		le. Sample splitting was
Field Duplicate Nomenclature	Split Duplicate ID	Blind Replicate ID	Corresponding Primary Sample
	991/GW02_0.1_0.2	DUP01	991/GW02_0.1_0.2
	991/SB06_0.1_0.2	DUP02	991/SB06_0.1_0.2
	991/SB04_0.0_0.1	DUP03	991/SB04_0.0_0.1
QC Testing – field duplicate results	The analytical results of the split/inter-laboratory and blind replicate/intra-laboratory analyses are compared using the RPD (refer to Section 9).		
Laboratory QA/QC procedures	Laboratory QC has been as following: Condition of samples at Holding times; Laboratory QC sample: Matrix spikes; and Surrogate spikes. (Refer to Section 9)	t time of receipt;	ring QC data for the
Laboratory detection limits	Laboratory detection limits value of the Tier 1 criteria for each contains		

6.2 Groundwater Sampling Program

Details regarding the groundwater sampling program are described in **Table 9** below.

 Table 9
 Description of the Groundwater Sampling and Analytical Program

Item	Description
Purpose	Screen for potential groundwater contamination at the site.
Sample Design and Frequency	Three (3) groundwater monitoring wells were installed to depths of between 6.3 m and 6.5 m BGL and screened in the natural alluvial deposits.
	The wells were installed and developed in accordance with Southern Rural Water Licensing requirements for groundwater wells, and procedures contained in the SQAP (Appendix H).
	The Bore Construction Licence (No. WLE078429) for the wells is presented in Appendix K.
	Groundwater samples were collected from the groundwater monitoring wells during a GME on 26 May 2020. The location of the groundwater monitoring well is shown in Figure F3 .



Item	Description
Staffing	Qualified and experienced personnel of PJRA, performed the groundwater sampling activities under my direction. Relevant staff initials are noted on documentation.
Drilling Method	The boreholes for the groundwater monitoring wells were drilled using a Geoprobe drill rig and solid flight augers. The groundwater monitoring wells were constructed from 50 mm PVC casing. A pack of washed gravel was installed over the entire screened length and was capped by a bentonite seal. The well heads were covered by a metal Gatic cover installed flush with the surrounding ground surface. Installation details for the groundwater monitoring well are presented in on the Soil Profile Logs (Appendix I). The Bore Construction Licence (No. WLE078429) for the groundwater monitoring wells is presented in Appendix K. The groundwater monitoring wells were developed on the day of installation in accordance with the requirements of Southern Rural Water and procedures contained in the SQAP. The groundwater monitoring wells were left to recover for a minimum of seven (7) days prior to sampling in accordance with EPA requirements.
Sample Procedures	The groundwater was gauged prior to sampling using an interface meter and it was confirmed that non-aqueous phase liquid was not present in the groundwater monitoring wells. The depth to groundwater was identified between 3.64 m and 3.67 m below the top of the well casing (BTOC) in the groundwater monitoring well network.
	The groundwater monitoring wells were purged prior to sampling. The volume of groundwater purged from the well prior to sampling and the well purging parameters measured in the field (drawdown, pump rate, pH, electrical conductivity (EC), redox potential (Eh), temperature and dissolved oxygen (DO)) are presented in the groundwater monitoring well sampling logs provided in Appendix L . Groundwater samples were removed by the use of a micro-purge pump using low-flow/minimum drawdown methods in accordance with the procedures as described in the SQAP and EPA Publication 669 Groundwater Sampling Guidelines April 2000.
	Groundwater samples (primary sample and QA/QC samples) were stored in insulated containers whilst on site, prior to delivery to the laboratories.
Decontamination procedures	Sampling equipment in contact with groundwater samples was decontaminated prior to sampling each groundwater monitoring well in accordance with the SQAP and EPA guidelines.
Sampling Nomenclature	Each sample bottle was labelled with a sample number which consists of the site identifier, sample location number, monitoring round and date of sample collection.
	The labelling system identifies the origin of each groundwater sample collected, e.g. 991/GW01 as follows: • 991= The site identifier • GW01 = Groundwater monitoring well identifier The sample numbering convention is not followed where it is necessary to conceal the identity of duplicate samples. In such cases, a fictitious sample location number is used. For example, GWDUP01, GWDUP02 etc. (see below).
Sampling Storage, Transport and Tracking	Only clean, laboratory supplied bottles with appropriate preservatives (if necessary) were used.
	Samples were stored in chilled and insulated containers whilst on-site, prior to delivery to the laboratories.
	COC documentation detailing the required analyses accompanied the samples to the laboratory (Appendix J). Samples were delivered to the laboratory within applicable holding times.
	Samples were delivered to the laboratory within applicable floiding titles.



Item	Description		
Field Records	A specific field proforma was fil describing the characteristics Groundwater monitoring field record	of the groundwate	r encountered.
Analytical Suite	Heavy metals; TRHs; MAHs; PAHs; Phenols; Ammonia Nitrate	PCBs; OCPs; OPPs; Halogenated Ber Halogenated hyd VOCs; and Solvents	
Laboratories	Primary Laboratory: Eurofins Labo Secondary Laboratory: ALS Enviro		
NATA Accreditation	Each laboratory is NATA accredite reports contain a NATA accreditation and site number.		
Quality Assurance Procedures	 The QA procedures, actions, checks and decisions implemented during this investigation included: The utilisation of appropriate sampling methods in accordance with the EPA and ASC NEPM guidelines, and Peter J Ramsay & Associates' SQAP (Appendix H); Calibration of field instruments (Appendix M); Use of standardised field forms including a site inspection proforma, soil profile logs, groundwater construction logs and COC documentation; Appropriate sample handling and transportation; Comparison of laboratory analytical results against field observations and instrument measurements; The collection of QC samples; Implementation of internal laboratory QC analyses; and The use of NATA registered laboratories (primary and secondary) and methods. 		
QC Testing – trip blank sample	Rinsate and trip blanks were collected on each day that groundwater sampling was performed. Rinsate blanks are samples of deionised water collected from the field equipment after decontamination. They are used to determine the effectiveness of the decontamination procedures. The trip blank is carried through the sampling program, transported with the samples to the laboratory and stored with the samples. They are used to identify laboratory errors or to identify sources of contamination due to sample storage and handling.		
Blank Sample Nomenclature	Sample Date	Rinsate ID	Trip ID
	26/05/2020	991/RB01	991/TB01



Item	Description		
QC Testing – field duplicate frequency	Field blind replicate samples were collected at a frequency of approximately 5% of the total number of primary samples. These were sent for analysis to the primary laboratory as a check on the precision of the analyses. The blind replicate samples were labelled with a sample identification number different to its primary sample number in order to conceal its identity. As only one groundwater well was sampled, one blind replicate was collected. Field split duplicate groundwater samples were collected at a frequency of approximately 5% of the primary samples analysed at the secondary laboratory. These were sent to a secondary laboratory for analysis as a check on the accuracy of the sampling and analytical procedures. As only one groundwater well was sampled, one split duplicate was collected. Samples were split in the field to form the primary sample, split duplicate sample and blind replicate sample. Sample splitting was undertaken without mixing to avoid loss of volatiles (if present).		
Field Duplicate Nomenclature	Split Duplicate	Blind	Corresponding
·	ID	Replicate ID	Primary Sample
	991/GW02	991/DUP01	991/GW02
QC Testing – field duplicate results			ratory and blind replicate/intrane RPD (refer to Section 9).
Laboratory QA/QC procedures	Laboratory QC has been assessed by reviewing QC data for the following: Condition of samples at time of receipt; Holding times; Laboratory QC samples; Matrix spikes; and Surrogate spikes. (Refer to Section 8.3)		
Laboratory detection limits		limits were selected so n contaminant where	so as to be lower than the possible.

7. RESULTS AND INTERPRETATION

The results of the soil and groundwater sampling programs conducted as part of the DSI have been interpreted, compared and combined with results obtained during previous investigations performed by CoPP (2011a; 2011b). Interpretation of the soil and groundwater sampling program results is provided in **Sections 7.1** and **7.2** respectively. Results of soil classification (for off-site disposal) are provided in **Section 8** below.

7.1 Soil Sampling Program

7.1.1 Analytical Results of Soil Sampling Program

The analytical results for the soil samples from the soil sampling program performed by PJRA for this DSI are presented in the NATA endorsed laboratory results included in **Appendix N** and summarised in **Table R1** (Summary of Analytical Results for Soil Samples) of this report together with results obtained during previous investigations performed by CoPP (2011a; 2011b). The soil analytical results have been compared with the ASC NEPM health investigation levels (HILs), the ASC NEPM ecological investigation levels (EILs) and the



USEPA ecological soil screening levels (Eco-SSLs) for a high-density residential land use. The adopted screening criteria for a high-density residential land use are considered to be protective of receptors relevant to the proposed development, including future staff (of the ground floor commercial tenancy) and residents.

As summarised in **Table R1**, elevated contaminant concentrations were measured above the adopted ecological and heath-based criteria across the site. However, as shown in the development plans (provided in **Appendix A**) and discussed in **Section 8**, the majority of the fill layer (upper soil profile) at the site is proposed to be removed for the construction of the basement associated with the proposed development. In view of this, the soil analytical results associated with the sample locations which are proposed to be excavated as part of the development (refer to **Figure F3**) have not been discussed with respect to ecological and heath based criteria. That is, as the soil associated with these sample locations will be removed as part of the development, the contamination status of these soils does not have a bearing on the environmental condition of the site following the completion of the development.

The analytical results for the soil samples (which will remain on-site following the basement excavation) identified elevated concentrations of the following analytes above certain screening criteria:

- Elevated lead (1,120 mg/kg), zinc (up to 1,060 mg/kg), anthracene (13.1 mg/kg), benz(a)anthracene (up to 39.5 mg/kg), benzo(a)pyrene (up to 41.3 mg/kg), benzo(g,h,i)perylene (24.2 mg/kg), benzo(k)fluoranthene (16.8 mg/kg), chrysene (30.5 mg/kg), fluoranthene (74.8 mg/kg), indeno(1,2,3-c,d)pyrene (up to 19.5 mg/kg) and phenanthrene (41.3 mg/kg) concentrations above their respective ecological-based criteria for a high-density residential land use; and
- Elevated PAHs (Total) (437 mg/kg) and benzo(a)pyrene toxicity equivalence quotient (B(a)P TEQ)
 (LOR) (up to 53.5 mg/kg) concentrations above their respective health-based criteria for a high-density residential land use.

It is noted that, with the exception of lead, the maximum concentration of all contaminants described above were measured in soil sample BH8–0.05 as retrieved at soil borehole BH8 during CoPP's 2011 investigation (CoPP 2011b). Soil borehole BH8 is positioned within the garden bed in the eastern portion of the site. As described in **Section 8** below, soil in this area is distinct in nature and has therefore been ascribed an individual soil 'domain' (Soil Domain 3) in accordance with EPA Publication IWRG702.

As shown in the development plans (**Appendix A**), a garden bed is proposed to be established in this area as part of the proposed development (likely in order to retain the large native trees in this area). Furthermore, B(a)P TEQ (LOR) concentration of 53.5 mg/kg as measured in this sample is more than two and half times (2.5 times) the health-based criteria for a high-density residential land use (4 mg/kg). In view of this, the B(a)P TEQ contamination at this location may present an unacceptable risk to human health for the proposed high-density residential land use where the soil is accessible. On this basis, it is recommended that the soil within the vicinity of soil borehole BH8 (represented by Soil Domain 3 and including soil sample locations SB08, SB10, BH6, BH7 and BH8) be further assessed (by way of risk assessment) and/or remediated, with the



resultant excavation validated. These works should be performed and reported by a suitably qualified environmental consultant to the satisfaction of CoPP.

Aside from the elevated contaminant concentrations identified at Soil Domain 3 (as described above), elevated zinc, benz(a)anthracene, B(a)P, indeno(1,2,3-c,d)pyrene and B(a)P TEQ concentrations were measured variably above the relevant ecological and health-based criteria in soil samples retrieved from soil bores SB06, SB07, SB09 and BH18. As shown in the development plans (**Appendix A**) and by the footprint of the proposed basement (**Figure F3**), the soil associated with these sample locations will remain on-site following the completion of the development in areas of hardstand or garden beds. In areas of the site where the ground surface is fully sealed, these ecological and health-based exceedances are not considered to pose an unacceptable risk to ecological receptors or future site users. However, in view of the exceedances of ecological based criteria, it will be necessary to ensure that any areas of accessible soil (i.e. garden beds) are developed to ensure that impacts to plants do not occur. On this basis, for any garden bed or area of accessible soil on-site (i.e. where the ground is not otherwise fully sealed), it is recommended that a layer of 500 mm of soil demonstrated to be suitable for the site and consistent with EPA Publication IWRG621 as 'Fill Material' is placed and maintained at the surface.

It is noted that asbestos was not detected in any of the soil samples for which it was analysed for during the sampling performed for the DSI. In addition, fragments of potential asbestos containing material were not at any of the soil sample locations during the DSI. However, as buildings and structures have been present at the site, there is the potential that asbestos (and other hazardous building materials) may be encountered during the excavation of soil on-site for the redevelopment. If encountered during future development or use of the site, any encountered asbestos containing material or hazardous building materials should be assessed, handled and disposed of in accordance with relevant regulatory requirements.

7.2 Groundwater Sampling Program

7.2.1 Monitoring for Light Non-Aqueous Phase Liquid

LNAPL was not identified at any of the on-site groundwater monitoring wells which were sampled for the GME (GW01 to GW03).



7.2.2 Groundwater Levels

As shown on the well purges sheets (provided in **Appendix L**) and on the potentiometric contours (**Figure F5**), groundwater was measured at 3.64 m BGL to 3.67 m BGL in the groundwater monitoring wells (GW01 to GW03) during the GME. As show in the development plans provided in **Appendix A**, the basement level is proposed to be approximately 3.4 m BGL. Noting that engineering considerations that are not within the scope of this DSI, in view of depth to groundwater, which is just below the proposed basement level, it is recommended that advice should be sought from a suitably qualified engineer on specific design and engineering controls necessary in view of the potential interaction of the basement with groundwater. Further, the potential for temporal and spatial fluctuations in groundwater levels should be considered in this regard.

7.2.3 Groundwater Analytical Results

The NATA endorsed analytical results for the groundwater samples retrieved during the GME are provided in **Appendix N** and summarised in **Table R2**. The groundwater analytical results have been compared against the ASC NEPM Groundwater Health Screening Levels (HSL) criteria for vapour intrusion for a commercial/industrial land use and the United States Environmental Protection Agency (US EPA) Vapour Intrusion Screening Level (VISL) criteria for a high-density residential land use (assuming a target risk for carcinogens of 1x10⁻⁵ and target hazard quotient of 1 for non-carcinogens). The adopted Tier 1 screening criteria for a high-density residential land use are considered to be protective of receptors relevant to the proposed development, including future commercial workers and residents. In addition, the analyte concentrations have been compared with groundwater quality criteria relevant to the groundwater segment at the site (on the basis of TDS, as described in SEPP (Waters)) and results above criteria are highlighted in **Table R2** accordingly.

The analytical results for the groundwater samples identified elevated concentrations of the following analytes above certain screening criteria:

- Elevated nitrate (as N) (up to 6.9 mg/L), nitrogen (total) (up to 8.2 mg/L), cobalt (0.002 mg/L), copper (up to 0.006 mg/L) and zinc (up to 0.091 mg/L) above their respective criteria of 3.8 mg/L, 500 mg/L, 0.0014 mg/L, 0.0018 mg/L and 0.015 mg/L for water dependent ecosystems and species;
- Elevated **nitrogen (total)** (up to 8.2 mg/L) and **manganese** (0.068 mg/L) above their respective criteria of 0.5 mg/L and 0.02 mg/L for industrial and commercial beneficial use; and
- Elevated **nitrogen (total)** (up to 8.2 mg/L) above the criterion value of 5 mg/L for agriculture and irrigation (irrigation) beneficial uses.

Elevated concentrations of nitrate, nitrogen, cobalt, copper and zinc were measured above the criteria for water dependent ecosystems and species. However, given the proposed high-density residential land use and the distance to the nearest receiving water body (Port Phillip Bay, approximately 1.7 km south-west of the site), the risk posed by these elevated concentrations is considered to be low.



Elevated concentrations of nitrogen (total) and manganese were measured above the criteria for commercial and industrial uses and for agriculture and irrigation (irrigation). However, as these beneficial uses are unlikely to be realised at the site, the risk posed by these concentrations is considered to be low.

The concentrations for all other analytes measured in the groundwater were below the groundwater quality criteria or below laboratory detection limits.

Based on the results of the groundwater analysis, there is not considered to be an unacceptable risk to human health due to vapour intrusion (i.e. from groundwater contamination).

Should groundwater at the site be proposed to be extracted for any reason in the future, advice should be sought from a suitably qualified person to ensure that it is of suitable quality for its intended use.

8. SOIL CLASSIFICATION FOR OFF-SITE DISPOSAL

8.1 Summary of Soil Domains

In accordance with the requirements of EPA Publication IWRG702, for the purpose of categorising soil for offsite disposal, the site should be split into soil domains (for in-situ classification sampling) representing similar material types (e.g. fill, natural soil or rock), similar contamination, and other site-specific features as indicated by the site history (e.g. underground storage tank areas). For this soil classification sampling programme, the in-situ soil has been divided into soil domains on the basis of the results of the previous assessments (CoPP 2011a; 2011b) and the soil sampling and analytical program undertaken as a part of this DSI. The soil domains are summarised in **Table 10** below and presented in **Figures F4a** and **F4b**.

Table 10 Summary of Soil Domains

Soil Domain	Description	
Soil Domain 1A	FILL: Located in the western portion of the site in the vicinity of soil boreholes SB01, SB02 and BH12. Dark brown silty clay with occasional fragments of brick, metal and concrete. Encountered between 0.0 m and 0.4 m BGL. Characterised by elevated concentrations of heavy metals and PAHs, including benzo(a)pyrene.	
Soil Domain 1B	FILL: Located in the western third of the site (refer to Figure F4a), excluding the fill material in the vicinity of Soil Domain 1A. Dark brown to brown silty clay with occasional bricks, concrete fragments, rootlets and mixed lithologies. Encountered between 0.0 m and 0.5 m BGL.	
Soil Domain 2	FILL: Located in the central and eastern portion of the site. Dark brown to brown sandy, gravelly silt and silty clay with occasional bands of sand, likely associated with the paving block surface. Occasional fragments of brick, concrete and other mixed lithologies and rootlets and roots. Encountered between 0.0 m and 0.6 m BGL.	
Soil Domain 3	FILL: Located in the garden bed on the eastern boundary of the site. Dark brown sandy silt with fragments of brick, coke, basalt, fertilizer beads, and rootlets and roots. Encountered between 0.0 m and 0.8 m BGL. Characterised by elevated concentrations of heavy metals and PAHs, including benzo(a)pyrene.	
Soil Domain 4A	NATURAL SOIL: Identified across the entire site beneath the fill. The natural soil beneath site comprises a layer of brown to grey silty sand, underlain by grey and orange mottled clay. In GW01-	



Soil Domain	Description
	GW03, which extended to a depth of 6.5 m BGL, whitish grey and orange sands and gravels were encountered from approximately 4 m BGL.
Soil Domain 4B	NATURAL SOIL: Located in the vicinity of BH13 in the north-western portion of the site. Grey mottled orange silty clay. Identified at a depth of 0.5 m to 0.6 m BGL. Characterised by an elevated concentration of zinc.

8.2 Soil Classification Sampling Frequency

As described in **Section 8.1** soil classification samples were collected from each soil domain at the site to adequately classify each soil domain in accordance with the requirements of EPA Publication IWRG702. Confirmation of the soil classification sampling frequency for each soil domain is provided in **Table 11** below. It is noted that analytical results for 38 primary soil samples collected by CoPP during previous assessments at the site (CoPP 2011a and 2011b) have been included in the soil classification sampling program. The soil analytical results are provided in **Table R1** (Human Health and Ecological Criteria), **Table R3** (Classification Criteria) and **Table R4** (Leachate Samples – Classification Criteria).

Table 11 Summary of Soil Classification Sample Frequencies

Soil Domain Reference and Description	Estimated In-Situ Volume ^{1.}	Estimated Ex-Situ Volume (1.33 Bulking Factor) ^{2.}	on Maximum	Number of Soil Classification Samples Required (Based on 95% UCL Concentration) 3.	Number of Soil Classification Samples Analysed
Soil Domain 1A: Clayey Fill in the vicinity of bores SB01, SB02 and BH12	47 m ³	62 m³	3	10	3
Soil Domain 1B : Silty clayey Fill in the western portion of the site	212 m ³	282 m ³	12	10	12
Soil Domain 2: Sandy gravelly silt and silty clayey Fill located in the central and eastern portions of the site	866 m ³	1152 m³	28	10	17
Soil Domain 3: Sandy silty Fill located in the garden bed in the easternmost portion of the site. In the vicinity of BH6, BH7, BH8, SB08 and SB10.	52 m ³	69 m³	3	10	8
Soil Domain 4A: Natural sand, clay and sandy gravels beneath the entire site	4 350 m ³	5,786 m³	232	24	23 ^{4.}



Soil Domain Reference and Description	Estimated In-Situ Volume ^{1.}	Estimated Ex-Situ Volume (1.33 Bulking Factor) ^{2.}	Number of Soil Classification Samples Required (Based on Maximum Concentration) ³ ·	Number of Soil Classification Samples Required (Based on 95% UCL Concentration) ^{3.}	Number of Soil Classification Samples Analysed
Soil Domain 4B Natural silty clay in the vicinity of soil bore BH13	9 20 m ³	26 m³	3	10	1 ^{5.}

Notes:

All units are in mg/kg unless otherwise specified.

- 1. With the exception of Soil Domain 4A, all volumes are on the basis of the maximum depths of fill/identified contamination within the soil domain and the area of the domains as shown on Figures F4a and F4b. The volume for Soil Domain 4A is on the basis of the inferred extent of the basement excavation as shown in the development plans (**Appendix A**). All volumes relate to the basement excavation and/or maximum depths of fill/identified contamination only and do not include any other excavations (i.e. piles or services etc.). No contingency has been applied to the volumes, nor has the excavation and disposal of hard stands or any below ground infrastructure been taken into consideration.
- Bulking factor as provided in EPA Publication IWRG702.
- 3. Per sampling frequencies provided in EPA Publication IWRG702.
- 4. On the basis of excavation of In view of the slight grade in ground levels on the site (which reduce towards the west), the estimated soil domain volume is considered to be conservative as a consistent depth from ground surface to the base of the basement has been conservatively assumed for the volume calculation. In any case, on the basis of the results of this DSI, there is a 'low' potential for contamination of the natural soil associated with this soil domain, so the soil classification sampling frequency can be reduced in accordance with the provisions of EPA Publication IWRG621.
- 5. Based on the analytical results, the location and the lithology encountered at soil borehole BH13, Soil Domain 4B should be combined with the overlying soils associated with Soil Domains 1B and 2 for the purpose of off-site disposal. On this basis, the reduced classification sampling frequency for this soil domain is not of significance.

8.3 Analytical Results of Soil Classification Sampling Program

The analytical results for the soil samples analysed for the soil classification program are presented in the NATA endorsed laboratory results included in **Appendix N** and are summarised in **Table R3** (Classification Criteria) and **Table R4** (Leachate Samples – Classification Criteria). The analyte concentrations in the soil samples have been compared with the EPA total concentration thresholds for Fill Material, Category C contaminated soil and Category B contaminated soil, and the EPA leachable concentration (ASLP) thresholds for Category C contaminated soil and Category B contaminated soil, as specified in EPA Publication IWRG621, *Soil Hazard Categorisation and Management*, June 2009.

The analytical results for the soil samples from Soil Domains 1A, 1B, 2, 3 and 4B identified several elevated concentrations of contaminants above their respective screening criteria. The elevated concentrations are presented in **Table 12** below.

Table 12 Summary of Exceedances of Screening Criteria

Analyte	Maximum Concentration Above Criteria	Fill Material Threshold	Category C Threshold	Category B Threshold
Soil Domain 1A				
Lead	1,900	300	1,500	6,000
Copper	313	100	5,000	20,000
Zinc	1,350	200	35,000	140,000



Analyte	Maximum Concentration Above Criteria	Fill Material Threshold	Category C Threshold	Category B Threshold
Benzo(a)pyrene	32	1	5	20
Total PAH	336.1	20	100	400
Soil Domain 1B				
Copper	180	100	5,000	20,000
Lead	1,180	300	1,500	6,000
Zinc	970	200	35,000	140,000
Benzo(a)pyrene	7.4	1	5	20
Total PAH	76.85	20	100	400
Organochlorine Pesticides	1.73	1		
Soil Domain 2				
Lead	770	300	1,500	6,000
Nickel	110	60	3,000	12,000
Zinc	1,500	200	35,000	140,000
Benzo(a)pyrene	4.5	1	5	20
Total PAH	43.85	20	100	400
Soil Domain 3				
Arsenic	37	20	500	2,000
Lead	1,120	300	1,500	6,000
Zinc	1,060	200	35,000	140,000
Benzo(a)pyrene	41.3	1	5	20
Total PAH	438.2	20	100	400
Soil Domain 4B				
Zinc	1,060	200	35,000	140,000

Notes:

Criteria in **bold** have been exceeded by analyte concentrations.

In addition, various concentrations of other contaminants were reported above the laboratory limit of reporting, however, all concentrations were below the adopted screening criteria.

Based on the exceedances identified from the soil analysis (total concentrations), 16 representative soil samples were analysed by the laboratory for leachable contaminant concentrations using the Australian Standard Leaching Procedure (ASLP). In particular, in accordance with guidance provided in EPA Publication IWRG621, soil samples in which maximum total concentrations of arsenic, lead, nickel and B(a)P were measured at greater than 20 times the ASLP threshold concentrations were analysed using the ASLP. The



a) All units are in mg/kg unless otherwise specified.

results of the ASLP analysis are provided in **Table R4**. Comparison of the ASLP results to Category B and Category C ASLP upper limits shows that no exceedances of the relevant screening criteria were identified.

8.3.1 Statistical Analysis

Where at least 10 results are available for each soil domain in accordance with guidance in IWRG702, statistical analysis was undertaken using the USEPA software ProUCL in order to evaluate the significance of the heavy metal and PAH concentrations identified above the adopted screening criteria. The results of the statistical analysis are presented in **Table 13** below and the data inputs and outputs for the statistical analyses are provided in **Appendix O**.

Where insufficient data were available to perform statistical analysis in accordance with the guidance provided in EPA publication IWRG702 (i.e. 10 samples), maximum concentrations measured from each soil domain have been used for the purpose of soil classification (as described in **Section 8.3.2** below).

Table 13 Statistical Analysis

Analyte	Maximum	95% UCL	Fill Material Threshold	Category C Threshold	Category B Threshold	Soil Hazard Category
Soil Domain 1B						
Copper	180	160.4	100	5,000	20,000	Category C
Lead	1,180	668.6	300	1,500	6,000	Category C
Zinc	970	506	200	35,000	140,000	Category C
Benzo(a)pyrene	7.4	2.98	1	5	20	Category C
Total PAH	76.85	87.52	20	100	400	Category C
Soil Domain 2						
Lead	770	333.6	300	1,500	6,000	Category C
Nickel	110	71.18	60	3,000	12,000	Category C
Zinc	1,500	714.4	200	35,000	140,000	Category C
Benzo(a)pyrene	4.5	2.07	1	5	20	Category C
Total PAH	43.85	19.34	20	100	400	Fill Material

All units are in mg/kg unless otherwise specified.

Criteria in **bold** have been exceeded by analyte concentrations.

Green	Fill Material
Yellow	Category C Contaminated Soil
Orange	Category B Contaminated Soil
Red	Category A Contaminated Soil

A summary of the soil classification results based on the results of statistical analysis, together with the maximum results of total and leachable contaminant concentrations are provided in **Section 8.3.2** below.



8.3.2 Soil Classification

In view of the analytical results and statistical analysis, the soil associated with each soil domain has been classified in accordance with EPA publication IWRG621, *Soil Hazard Categorisation and Management*, June 2009. The soil hazard categories for each soil domain are presented in **Table 14** below and are shown in **Table R3**.

Table 14 Summary of Soil Classification

Analyte Forming Basis of Soil Classification	Categorisation Method	Number of Samples Taken	Sampling Method	Estimated Ex-Situ Volume ^{1.}	Soil Hazard Category
Soil Domain 1A					
Benzo(a)pyrene	Maximum Total Concentration	3	In-situ	62 m ³	Category A
Soil Domain 1B					
Lead	95% UCL	12	In-situ	282 m ³	Category C
Soil Domain 2					
Lead, nickel, zinc and benzo(a)pyrene	95% UCL	15	In-situ	1,152 m³	Category C
Soil Domain 3					
Benzo(a)pyrene	Maximum Total Concentration	8	In-situ	69 m ³	Category A
Soil Domain 4A					
No contaminant concentration exceeded the Fill Material threshold criteria	N/A	23	In-situ	5,785 m³	Fill Material
Soil Domain 4B					
Zinc	Maximum Total Concentration	1 ^{2.}	In-situ	26 m ³	Category C

Notes:

All units are in mg/kg unless otherwise specified.

1. Ex-situ volume calculated on the basis of a bulking factor of 1.33 as per the notes provided to **Table 11**.

2. Based on the analytical results, the location of soil borehole BH13 and the lithology at this location, the Category C Contaminated Soil associated with Soil Domain 4B should be combined with the overlying Category C Contaminated Soil associated with Soil Domains 1B and 2 for the purpose of off-site disposal.

Green	Fill Material
Yellow	Category C Contaminated Soil
Orange	Category B Contaminated Soil
Red	Category A Contaminated Soil



8.3.3 Recommendations for Off-Site Disposal of Soil

Whilst the existing data are considered sufficient for the classification of the majority of the soil domains identified at the site, in view of the number of samples collected and the soil hazard categories determined for Soil Domains 1A (Category A), 3 (Category A) and 4B (Category C) and the conservative method of categorisation (maximum concentration), it is potentially viable that material from these soil domains could be stockpiled on-site following excavation to allow additional soil classification sampling and analysis to confirm the soil hazard categories for these soil domains (i.e. by way of completion of statistical analysis for the calculation of the 95% UCL average for each soil domain). This may result in the reclassification of the soil domains to alternate soil hazard categories (which may be lower or higher, depending on the analytical results).

The earthworks contractor must take all reasonable measures to identify and separate soil domains during the excavation works such that the soil is appropriately disposed of off-site/reused on-site, according to its classification. All works associated with the excavation and off-site disposal of the soil must be performed in accordance with relevant environmental and occupational health & safety publications, guidelines and regulations.

9. EVALUATION OF DATA QUALITY ASSURANCE

The quality of the data gathered during the soil and groundwater sampling program has been assessed to confirm that the data satisfy the DQOs established for the investigation and therefore are of a suitable standard to be utilised to characterise the condition of the Site. The assessment was completed in general accordance with: Assessment of data quality of Schedule B2: Site Characterisation of the ASC NEPM.

The data validation review is presented in **Appendix P**. This includes a review of the RPDs calculated from replicate and corresponding primary sample results, and a review of the analytical results for field blank samples and matrix spike samples. In addition, the QC procedures of all laboratories used for this investigation have been reviewed to ensure that the sample data are reliable and complete.

Overall it is concluded that the data are of sufficient quality to enable characterisation of the condition of the soil and groundwater at the Site.



10. REQUIREMENT FOR SECTION 53X ENVIRONMENTAL AUDIT OF LAND

As described in **Section 1.1** above, the DSI has been prepared in response to an expected condition of a Planning Permit anticipated to be issued by CoPP for the development. In particular, as described in the expected Planning Permit condition, where it is a recommendation of a PEA (which is analogous to a PSI) that: "...that a Certificate or Statement of Environmental Audit is required...:" (including the completion of a 53X Environmental Audit under the Environment Protection Act 1970), then this must be completed and provided to the Responsible Authority⁵. To that end, our opinion regarding the requirement for a Section 53X Environmental Audit at the site on the basis of the results of the DSI and legislative requirements is provided below.

In view of the site history and site conditions (as described in the preceding Sections above), the site would be classified as potentially contaminated land with a 'Medium Potential' for contamination based on the classifications set out in the Department of Sustainability and Environment, *Potentially Contaminated Land-General Practice Note*, June 2005 (referred to hereafter as the 'GPN').

As described in the GPN, for a 'Medium Potential' (Category B) site, there is a requirement to undertake: "a site assessment from a suitably qualified environmental professional if insufficient information is available to determine if an audit is appropriate. If advised that an audit is not required, default to (Category) C". In performing this DSI, PJRA has fulfilled the requirement for the completion of a 'site assessment' by a 'suitably qualified environmental professional'.

With respect to the requirement for an Environmental Audit, the *Planning and Environment Act 1987*, Ministerial Direction No.1, *Potentially Contaminated Land*, September 2001 (Ministerial Direction), directs that an Environmental Audit is required for 'potentially contaminated land' proposed to be developed for a sensitive use (which includes a high-density residential land use) either as part of the rezoning process or as a condition for the development of the land for the sensitive use. However, on Page 5 of the GPN, an exemption from the need for an Environmental Audit is provided as follows:

"An environmental audit should be required unless the proponent can demonstrate to the satisfaction of the responsible authority that the site has never been used for a potentially contaminating activity, or that other strategies or programs are in place to effectively manage any contamination."

On the basis of that strategies and recommendations relating to the management of contamination at the site are implemented, it is considered that a Section 53X Environmental Audit under the *Environment Protection Act 1970* is not necessary for the proposed high-density residential development. The key management

⁵ As described in **Table 1**, the site is not subject to an Environmental Audit Overlay, which would require the completion of a Section 53X Environmental Audit Report.



strategies and recommendations (as described in **Section 7.1** above and outlined in **Section 11.2** below) are summarised as follows:

- The redevelopment of the site in accordance with the development plans which show:
 - the site to be developed for a high-density residential land use;
 - the excavation of the majority of soils (including contaminated soils) at the site for the construction of a basement; and
 - o the site to be predominantly fully sealed (with the exception of minor areas of garden beds);
- For any garden bed or area of accessible soil on-site (i.e. where the ground is not otherwise fully sealed), a layer of 500 mm of soil demonstrated to be suitable for the site and consistent with EPA Publication IWRG621 as 'Fill Material' is placed and maintained at the surface;
- Soil associated with Soil Domain 3 is further assessed (by way of risk assessment) and/or remediated, with the resultant excavation validated to the satisfaction of CoPP; and
- Although not indicated or encountered in the samples associated with the DSI, should any asbestos
 containing material or hazardous building materials be encountered at the site (i.e. during or postdevelopment) these materials should be assessed, handled and disposed of in accordance with
 relevant regulations.

In addition, with respect to the requirement for an Environmental Audit, we note that the Potentially Contaminated Land Advisory Committee's enquiry into the EPA which was completed in 2011 found that:

'There are a number of Victorian Civil and Administrative Tribunal (VCAT) decisions which have determined that an environmental audit is not required where a proponent has a strategy or program in place to effectively manage the contamination. In other cases, a construction management plan has been required to address contamination and disposal of contaminated matter'.

That is, there is a precedent at the VCAT where a Section 53X Environmental Audit has not been required on the basis that the proponent has a strategy or program in place to effectively manage the contamination (which is considered to be the case in this instance).



11. CONCLUSIONS AND RECOMMENDATIONS

Based on the results of the DSI of the site at 46-58 Marlborough Street, Balaclava, Victoria, the following conclusions and recommendations are made.

11.1 Conclusions

- Historically, the site is indicated to have been occupied by seven residential properties from at least 1895 until circa 1979. By 1979, the two residential buildings in the easternmost portion of the site were demolished and replaced by a public car park. With the exception of the lot at 48 Marlborough Street (western portion of the site), by 1987, all residential buildings at the on-site had been demolished and replaced by a public car park (eastern portion of site) or were vacant (westernmost portion of site). By mid-2013, the residential buildings located the lot at 48 Marlborough Street (western portion of the site) had been demolished. Between mid-2013 and 2015, the site was used by Metro Trains as a staging area for the redevelopment of Balaclava Railway Station.
- At the time of this DSI, the western portion of the site was vacant and unoccupied. The remainder of the site continued to be used as a public car park.
- The paved ground surface of the present-day public car park is in fair to good condition with occasional
 cracks and areas of raised paving blocks. There was no significant staining noted to be present on the
 site surface during the inspections for the DSI.
- The site is proposed to be redeveloped as high-density residential apartments with a basement car parking area and a ground floor commercial tenancy. The development plans indicate that soil in the eastern and southern portions of the site (where mature trees are present) is to be retained on-site for the development. Soil within the footprint of the proposed basement is to be excavated and disposed of off-site.
- The analytical results for the soil samples retrieved from the site (in areas which will not be subject to excavation for the basement and will therefore remain on-site following redevelopment) showed heavy metals and PAH concentrations variably above the relevant ecological and health-based criteria. In particular, significantly contaminated fill was identified in the eastern portion of the site (**Soil Domain 3**, associated with soil borehole BH8) at levels above the ecological health-based guidelines applicable for a high-density residential land use.



- The results of the direct groundwater investigation performed for the DSI showed elevated nitrate, nitrogen and heavy metal concentrations above the criteria for water dependent ecosystems and species. In addition, nitrogen (total) and manganese were measured above the criteria for commercial and industrial uses and for agriculture and irrigation (irrigation). However, in view of the distance to the receiving water body (Port Phillip Bay, approximately 1.7 km south-west of the site) and that the beneficial uses agriculture and irrigation (irrigation) are unlikely to be realised at the site, the risk posed by these concentrations is considered to be low.
- Based on the results of the groundwater analysis, there is not considered to be an unacceptable risk to human health due to vapour intrusion (i.e. from groundwater contamination).
- Reduced standing water levels obtained from groundwater monitoring wells during the direct groundwater investigation performed for the DSI indicate that the groundwater at the site is positioned just below the base of the proposed excavation for the basement.
- In view of the relevant legislative requirements and on the basis of that strategies and recommendations
 relating to the management of contamination at the site as outlined in this report are implemented, it is
 considered that a Section 53X Environmental Audit under the *Environment Protection Act 1970* is not
 necessary for the proposed high-density residential development.
- The soil associated with Soil Domain 1A and Soil Domain 3 is classified as Category A contaminated soil in accordance with the EPA publication IWRG621, Soil Hazard Categorisation and Management, June 2009.
- The soil associated with Soil Domain 1B, Soil Domain 2 and Soil Domain 4B is classified as
 Category C contaminated soil in accordance with the EPA publication IWRG621, Soil Hazard
 Categorisation and Management, June 2009.
- The soil associated with Soil Domain 4A is classified as Fill Material in accordance with the EPA publication IWRG621, Soil Hazard Categorisation and Management, June 2009.



11.2 Recommendations

- Soil within the vicinity of soil borehole BH8 (represented by **Soil Domain 3** and including soil sample locations SB08, SB10, BH6, BH7 and BH8) is significantly contaminated above the ecological and/or heath-based criteria for the proposed high-density residential land use. This soil is located in the easternmost portion of the site and will remain on-site following completion of the development (in an area of a proposed garden bed). The soil in this area should be further assessed (by way of risk assessment) and/or remediated, with the resultant excavation validated. These works should be performed and reported by a suitably qualified environmental consultant to the satisfaction of CoPP.
- In view of the exceedances of ecological based criteria in soil at the site, existing soil in any areas of accessible soil (i.e. garden beds or where the ground is not otherwise fully sealed), should be replaced with a layer of 500 mm of soil which is demonstrated to be suitable for the site and consistent with EPA Publication IWRG621 as 'Fill Material'. This layer should be maintained as necessary.
- Due to the historical presence of buildings and structures at the site, there is the potential for asbestos
 containing material and hazardous building materials to be present in the soil at the site. If encountered
 during future development or use of the site, any encountered asbestos containing material or
 hazardous building materials should be assessed, handled and disposed of in accordance with
 regulatory requirements.
- In view of depth to groundwater which is just below the level of the proposed basement, it is
 recommended that advice be sought from a suitably qualified engineer on specific design and
 engineering controls necessary in view of the potential interaction of the basement with groundwater.
 The potential for temporal and spatial fluctuations in groundwater levels should be considered.
- Should groundwater at the site be proposed to be extracted for any reason in the future, advice should be sought from a suitably qualified person to ensure that it is of suitable quality for its intended use.
- Prior to construction of the proposed high-density residential development, the three groundwater
 monitoring wells present at the site (GW01 to GW03) should be decommissioned in accordance with
 the requirements of 'Minimum Construction Requirements for Water Bores in Australia', published by
 the National Uniform Drillers Licensing Committee (3rd Edition February 2012).
- The Category C Contaminated Soil associated with Soil Domain 4B should be combined with the
 overlying Category C Contaminated Soil associated with Soil Domains 1B and 2 for the purpose of
 off-site disposal.



- In view of the soil hazard categories determined for Soil Domain 1A (Category A Contaminated Soil) and Soil Domain 4B (Category C Contaminated Soil) and the conservative method of categorisation (based on maximum concentrations), the material from these soil domains could be stockpiled on-site following excavation to allow additional soil classification sampling and analysis to confirm the soil hazard categories for these soil domains (i.e. by way of completion of statistical analysis for the calculation of the 95% UCL average for each soil domain).
- The earthworks contractor must take all reasonable measures to identify and separate soil domains
 during the excavation works such that the soil is appropriately disposed of off-site/reused on-site,
 according to its classification.
- For the off-site disposal of the contaminated soils, a copy of this report should be provided to the waste receiver to facilitate disposal. In addition, EPA Waste Transport Certificates should be obtained to verify that the soil was transported and disposed of in accordance with EPA guidelines and regulations.
- All works associated with the excavation and off-site disposal of the soil must be performed in accordance with relevant environmental and occupational health & safety regulatory requirements.



12. REFERENCES

Environment Protection Authority 2009a, Acid Sulfate Soil and Rock, Publication 655.1, EPA, Melbourne.

Environment Protection Authority 2009b, *Soil Hazard Categorisation and Management*, Publication IWRG621, EPA, Melbourne.

Environment Protection Authority 2009c, Sampling and Analysis of Waters, Wastewaters, Soils and Wastes, Publication IWRG701, EPA, Melbourne.

DSE 2005, *Potentially Contaminated land - General Practice Note*, Department of Sustainability and Environment, June 2005.

National Environment Protection Council 2013, *National Environment Protection (Assessment of Site Contamination) Measure 1999*, 10 December 1999, and as amended 11 April 2013 (ASC NEPM).

PCLA 2011, Issues and Options Paper, Potentially Contaminated Land Advisory Committee, September 2011

Standards Australia 1999, *Guide to the Sampling and Investigation of Potentially Contaminated Soil, Part 2: Volatile Substances*, AS 4482.2 - 1999, Standards Australia, Sydney.

Standards Australia 2005, *Guide to the Investigation and Sampling of Sites With Potentially Contaminated Soil, Part 1: Non-Volatile and Semi-Volatile Compounds*, AS 4482.1 - 2005, Standards Australia, Sydney.

Victorian Government 2001, *Ministerial Direction, Section 12, No.1, Potentially Contaminated Land*, Victorian Government, Melbourne, September 2001.

Victorian Government 2018, State Environment Protection Policy (Waters), Victorian Government Gazette, No. S 493, Melbourne, 19 October 2018.



Important Information Relating to this Report

The report to which this document is attached and which this document forms a part of, has been issued by Peter J Ramsay and Associates Pty Ltd and is subject to the qualifications outlined below. These qualifications are in addition to the Use of Report, Disclaimer and Limitations sections as provided in the report.

Scope of Work

The scope of work performed for this environmental investigation was detailed in the contract between Peter J Ramsay & Associates Pty Ltd and the Client. If work is not expressly referred to in the report, it should not be assumed that it has been completed as part of the scope of work. If a matter is not addressed in this report, it should not be assumed that Peter J Ramsay & Associates Pty Ltd has investigated it.

Laboratory Errors

Chemical analysis has inherent limitations and uncertainties that cannot be controlled. Peter J Ramsay & Associates Pty Ltd routinely consults with laboratories regarding anomalous or unexpected analytical results where they are encountered. Peter J Ramsay & Associates Pty Ltd request that the laboratories report any problems experienced during sample receipt or analysis, so that such issues can be considered while evaluating analytical data.

Uncertainty

Some uncertainty is inherent in all environmental investigations. Furthermore, conditions can only be verified at the exact location of any sample collected. Therefore, a sample collected for chemical analysis may or may not be representative of the larger area. Professional judgement and interpretation of results, whilst conducted objectively and following scientific principles, have a degree of inherent uncertainty. Though a reasonably thorough assessment program has already been completed, uncertainty can be further reduced with additional assessment.

Failure to Detect

Even when environmental investigations are completed thoroughly and in accordance with State and National guidelines, it must be recognised that certain conditions present challenging analyte detection problems. Such conditions may include, but are not limited to: complex, random, discontinuous and heterogenous analyte distributions; complex geological or hydrogeological settings; unusual behaviour or fate characteristics of analytes; physical impediments to investigation, such as the location of man-made structures or services; and, limitations of laboratory assessment technologies. Variations in conditions may occur between samples and sample locations, potentially resulting in conditions that are not considered in the report. While all reasonable efforts are made to be thorough, the environmental investigation detailed herein should not be considered to be exhaustive of the environmental conditions present on the site.

Limitations of Information

The effectiveness of an environmental investigation can be influenced by limitations in the information used to define the objective or the scope of work for the environmental investigation. The inability to obtain information regarding the historic site uses or prior environmental investigations can limit the effectiveness of the environmental investigation.

Peter J Ramsay & Associates Pty Ltd accepts no responsibility for the accuracy or completeness of information provided to it by or on behalf of the Client or sourced from a third party. Peter J Ramsay & Associates

Pty Ltd has assumed such information is accurate unless otherwise stated. Peter J Ramsay & Associates Pty Ltd accepts no responsibility for incomplete or inaccurate data supplied by the Client.

Data Useability

Data obtained during environmental investigations are only representative of site conditions at the time of their collection. The data collected as part of this environmental investigation may have a finite lifetime depending on how the data are being used. Data should be evaluated for future use to determine if the data are still appropriate and representative of the site. This is especially true if the data are to be used for a purpose other than what they were originally collected for. It should be ensured that laws, regulations or regulator polices are checked regarding the use of older data to determine if limits exists for the useability lifetime of the data. Peter J Ramsay & Associates Pty Ltd accepts no responsibility for data being used for purposes other than those outlined in the original contract.

Regulatory Limitations

Data were evaluated against the applicable regulatory standards at the time of this environmental investigation. However, due to the often-changing regulatory evaluation criteria, concentrations of contaminants that were considered to be acceptable may, in the future, become subject to different regulatory standards.

Comparison with Subsequent Assessment

As analytical methods are constantly improving, and environmental investigations cannot, by their nature, be exhaustive, future investigations of the site should evaluate the justification and adequacy of the findings of the environmental investigation based on the reasonableness of the judgements made at the time and the circumstances under which they were made. The accuracy, applicability and usefulness of the opinions and assessments made in this report may be affected by the passage of time.

This report is based on information and circumstances that existed at the time of the environmental investigation and were known to Peter J Ramsay & Associates Pty Ltd when the report was prepared. Should additional information become available in the future, the conclusions and recommendations presented in this report should be revisited and re-evaluated. Peter J Ramsay & Associates Pty Ltd did not consider possible future developments, outside of those outlined in the contract, or potential changes to laws and regulations relevant to the site.

Costs Estimates

Any reference to costs provided in this report (if provided) are indicative estimates only and do not represent a quotation or proposal. Any cost estimates provided are based upon assumptions and known information and are not intended to warrant or guarantee the actual conditions or costs at the site. Any indicative cost estimates are applicable at the time of the preparation of this report and are subject to the assumptions made at the time of the report, market fluctuations and regulatory conditions. Peter J Ramsay & Associates Pty Ltd do not seek or proport to provide business advice.





Figures





Peter J. Ramsav & Associates does not warrant the accuracy or completeness of information in this figure, and any person using it does so at their own risk. Peter J. Ramsav & Associates shall bear no liability for any errors, faults, defects or omissions in the information.



Project: 991.4 Date: Revision: Designed: RM

14/05/2020 DRAFT A Drawn: CT Reviewed: XXX Reviewer

100 150 Main Map Scale 1: 10,000 @ A4

Coordinates: GDA94 / MGA 55

Site Boundary

Data Sources

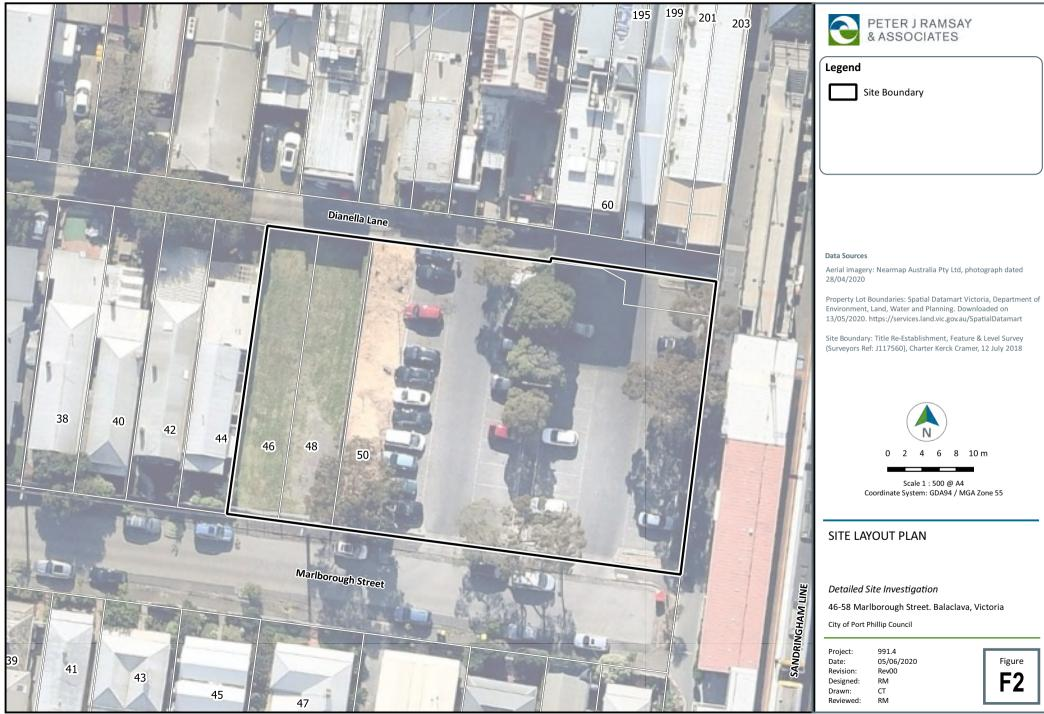
Basemap: © 2019 OpenStreetMap contributors. Available under the Open Database License, cartography licensed as CC BY-

Detailed Site Investigation

46-58 Marlborough Street. Balaclava, Victoria

City of Port Phillip Council

Figure F1



Figure





Legend

Soil Boreholes (PJRA 2020)



Soil Boreholes (City of Port Phillip 2011)



Groundwater Wells (PJRA 2020)



Site Boundary



Extent of Proposed Basement

Data Sources

Aerial imagery: Nearmap Australia Pty Ltd, photograph dated 28/04/2020

Property Lot Boundaries: Spatial Datamart Victoria, Department of Environment, Land, Water and Planning. Downloaded on 13/05/2020. https://services.land.vic.gov.au/SpatialDatamart

Site Boundary: Title Re-Establishment, Feature & Level Survey (Surveyors Ref: J117560), Charter Kerck Cramer, 12 July 2018

Extent of Proposed Basement: City of Port Phillip Advertised Plan Attachemnt 1, Doig Architechture, September 2018

Historic Soil Locations / Soil Classification: 48-56 Marlborough Street, Balaclava, Soil Remediation Plan (Version 1), City of Port Phillip 2011



Scale 1:500 @ A4 Coordinate System: GDA94 / MGA Zone 55

SITE PLAN SHOWING SAMPLE LOCATIONS AND PROPOSED **BASEMENT OUTLINE**

Detailed Site Investigation

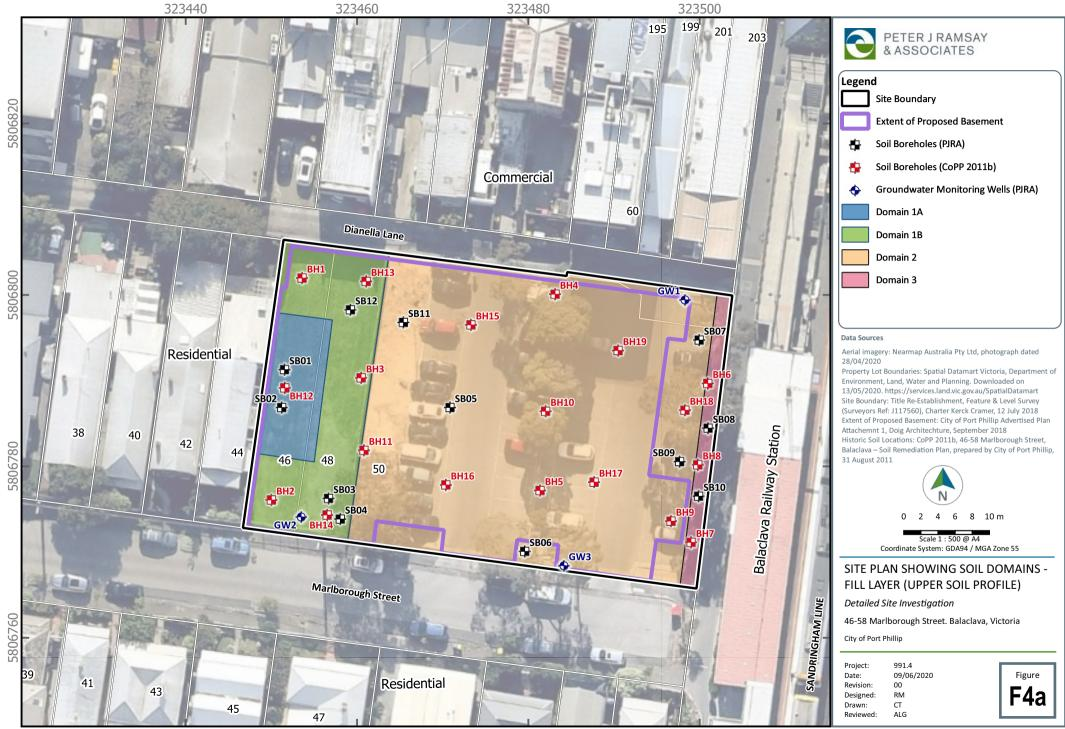
46-58 Marlborough Street. Balaclava, Victoria

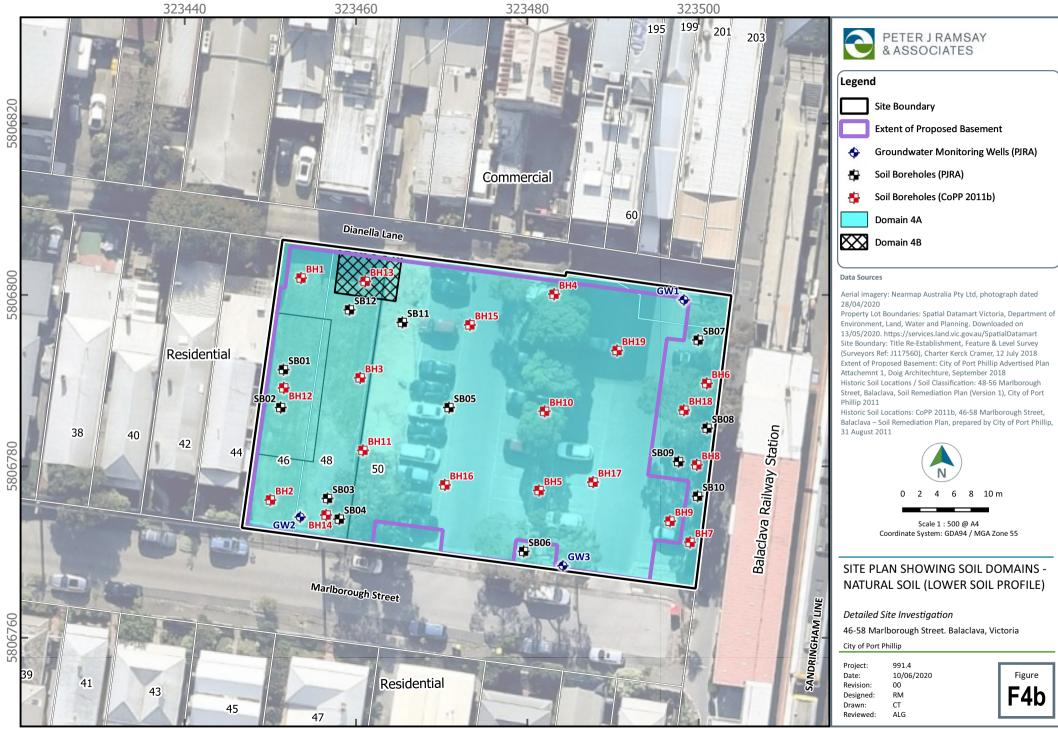
City of Port Phillip Council

991.4 Project: Date: 05/06/2020 Revision: 01

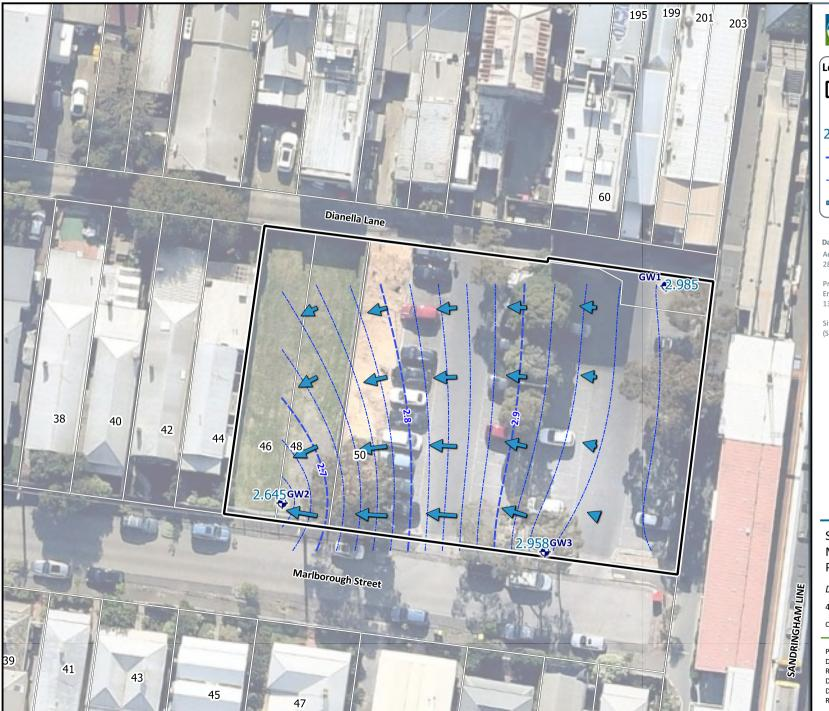
RM Designed: CT Drawn: RM Reviewed:

Figure





Peter J. Ramsay & Associates does not warrant the accuracy or completeness of information in this figure, and any person using it does so at their own risk. Peter J. Ramsay & Associates shall bear no liability for any errors, faults, defects or omissions in the information.





Legend

Site Boundary



Groundwater Wells (PJRA 2020)

2.985 Standing Water Level (mAHD)

——— Major Potentiometric Contour

---- Minor Oitentiometric Contour



Inferred Groundwater Flow Direction

Data Sources

Aerial imagery: Nearmap Australia Pty Ltd, photograph dated 28/04/2020

Environment, Land, Water and Planning. Downloaded on 13/05/2020. https://services.land.vic.gov.au/SpatialDatamart

Site Boundary: Title Re-Establishment, Feature & Level Survey (Surveyors Ref: J117560), Charter Kerck Cramer, 12 July 2018



8 10 m

Scale 1:500 @ A4 Coordinate System: GDA94 / MGA Zone 55

SITE PLAN SHOWING GROUNDWATER MONITORING WELL LOCATIONS AND POTENTIOMETRIC CONTOURS

Detailed Site Investigation

46-58 Marlborough Street. Balaclava, Victoria

City of Port Phillip Council

991.4 Project: Date: 05/06/2020 Rev00 Revision: RM Designed:

CT Drawn: RM Reviewed:

Figure **F5**



Tables



Table R1 Summary of Analytical Results for Soil Samples – Human Health and Ecological Criteria (1 of 18)

											Sample Name 991/GW0 LocCode GW01 ple_Depth_Range 0-0.1 Monitoring_Round	01_0.0_0.1	991/GW01_3.2_3.4 GW01 3.2-3.4	4 991/GW02_0.1_0.: GW02 0.1-0.2	2 991/GW03_0.0_0 GW03 0-0.1	.1 991/GW03_3.0_3 GW03 3-3.1	.1 991/SB01_0.0_0. SB01 0-0.1	.1 991/SB02_0.0_ SB02 0-0.1	0.1 991/SB02_0.4_ SB02 0.4-0.5	0.5 991/SB03_0.0_0 SB03 0-0.1
											SampleComments FILL Sample Date 19/05/202	20	NAT 19/05/2020	FILL 19/05/2020	FILL 19/05/2020	NAT 19/05/2020	FILL 20/05/2020	FILL 20/05/2020	NAT 20/05/2020	FILL 20/05/2020
			{02} ECO-SQC (Residential/ Open Space)	(03) ECO-SQC (Commercial/ Industrial)	(04) HH-SQC A (Low Density Residential)	{04} HH-SQC B (High Density Residential)	(04) HH-SQC C (Recreational/ Open Space)	{04} HH-SQC D (Commercial/ Industrial)	{07} TPH Mgt Limit (Residential/	<u>Limit</u> (Commercial/	{26} SQC for Protection of Buildings and									
nalyte	Units	EQL							<u>Parkland)</u>	Industrial)	Structures									
CEC Mass of test sample	meq/100g g	0.05										27 39	-	- 44	19 -	- -	- 29	-	-	- -
Organochlorine pesticides EPAVic	mg/kg											-	-	-	-	-	-	-	-	-
Other organochlorine pesticides EPAVic Vic EPA IWRG 621 OCP (Total)*	mg/kg mg/kg	0.03										-		-	-	-	-	0.14	-	<0.1
Vic EPA IWRG 621 Other OCP (Total)*		0.03										-	-	-	-	-	-	<0.1	-	<0.1
Polycylic aromatic Hydrocarbons (PAHs) Polycylic aromatic hydrocarbons EPAVic	mg/kg											_			-	-	102.3	-	7.25	
nenols	g.n.g																102.0		7.20	
Phenols (non-halogenated) EPAVic Phenols(halogenated) EPAVic	mg/kg											-	-	-	-	-	-	-	-	-
OC	mg/kg											-		-	-	-	-	-	-	-
2-Cyclohexyl-4.6-dinitrophenol	mg/kg	5										-	-	-	-	-	-	<20	-	<20
Vic EPA IWRG 621 CHC (Total)*	mg/kg	0.5										_			-			<0.5	-	<0.5
Vic EPA IWRG 621 Other CHC (Total)*		0.5										-	-	-	-	-	-	<0.5	-	<0.5
latile Organic Compounds - U																				
Sum of monocyclic aromatic hydrocarbons Sum of other chlorinated hydrocarbons		0.2										-	-	-	-	-		-	-	-
Sum of other chlorinated hydrocarbons Sum of volatile chlorinated hydrocarbons		0.01										-		<u> </u>	<u> </u>		-		-	-
bestos																				
FA- Comment ACM - Comment	Comment Comment		·									1	-	1	-	-	1	-	-	-
Asbestos fibres	Comment											1		1			1			-
Asbestos from ACM in Soil	%w/w											0	-	0	-	-	0	-	-	-
Asbestos from FA & AF in Soil AF - Comment	%w/w Comment											1	-	0	-	-	0	-	-	-
Organic Fibres - Comment	Comment											1		1			1			-
Mass ACM	g											0	-	0	-	-	0	-	-	-
Mass AF	9											0	-	0	-	-	0	-	-	-
Mass Asbestos in ACM Mass Asbestos in AF	g g											0		0	<u>-</u>	-	0	<u>-</u>		-
Mass Asbestos in FA	g 9											0	-	0	-	-	0	-	-	-
Mass Asbestos in FA & AF Mass FA	9											0	-	0	-	-	0	-	-	-
Respirable Fibres - Comment	g Comment											0		1			0		-	-
Synthetic Fibres - Comment	Comment											1	-	1	-	-	1	-	-	-
EX Benzene	malka	0.1	= 0#1	#1	a =#2	0 =#2	100#3	o #2					-0.1			-0.1	<0.1	<0.1	-0.1	<0.1
Ethylbenzene		0.1	50 ^{#1} 70 ^{#1}	75 ^{#1}	0.5 ^{#2} 55 ^{#2}	0.5 ^{#2} 55 ^{#2}	120 ^{#3} 5300 ^{#3}	3 ^{#2} 27000 ^{#3}				-	<0.1 <0.1		<u>-</u>	<0.1 <0.1	<0.1	<0.1	<0.1 <0.1	<0.1
Toluene	mg/kg	0.1	85 ^{#1}	135 ^{#1}	160#2	160#2	18000#3	99000#3				-	<0.1	-	-	<0.1	<0.1	<0.1	<0.1	<0.1
Xylene (m & p) Xylene (o)	mg/kg mg/kg	0.2										-	<0.2 <0.1			<0.2 <0.1	<0.2 <0.1	<0.2 <0.1	<0.2 <0.1	<0.2
Xylene Total		0.3	45#4	95#4	40#2	40#2	15000#3	230#2				-	<0.3			<0.3	<0.3	<0.3	<0.3	<0.3
C6-C10 less BTEX (F1)	mg/kg	20	180	215	40#5	40#3		250 ^{#5}				-	<20	-	-	<20	<20	<20	<20	<20
Ilorinated Hydrocarbons Chlorinated hydrocarbons EPAVic	malka																			_
Other chlorinated hydrocarbons EPAVic	mg/kg mg/kg											-	-		-	-	-			-
1,1,1,2-tetrachloroethane		0.01										-	-	-	-	-	-	<0.5	-	<0.5
1,1,1-trichloroethane 1,1,2,2-tetrachloroethane		0.01	17.6#6	35.2 ^{#7}								-	-	-	-	-	-	<0.5	-	<0.5
1,1,2-trichloroethane		0.02	80#6	160#7								-				<u>-</u>	<u>-</u>	<0.5 <0.5	-	<0.5 <0.5
1,1-dichloroethane	mg/kg	0.5	8.4#6	16.8 ^{#7}								-	-	-	-	•	-	<0.5	-	<0.5
1,1-dichloroethene 1,2,3-trichloropropane		0.01	50 ^{#6}	100#7								-	-	-	-	-	-	<0.5	-	<0.5
1,2,3-trichioropropane 1,2-dichloroethane		0.5	48#6	96#7								-			-			<0.5 <0.5	-	<0.5 <0.5
1,2-dichloropropane	mg/kg	0.5	25 ^{#6}	50 ^{#7}								-	-	-	-	-	-	<0.5	-	<0.5
1,3-dichloropropane Bromochloromethane		0.5	25 ^{#6}	50 ^{#7}								-	-	-	-	-	-	<0.5 <0.5	-	<0.5 <0.5
Bromochloromethane Bromodichloromethane		0.5										-	-		-	-		<0.5 <0.5	-	<0.5
Bromoform	mg/kg	0.5										-	-	-	-	-	-	<0.5	-	<0.5
Carbon tetrachloride		0.01	5.8 ^{#6}	11.6#7								-	-	-	-	-	-	<0.5	-	<0.5
Chlorodibromomethane Chloroethane		0.5										-						<0.5 <0.5	-	<0.5 <0.5
Chloroform	mg/kg	0.02	34 ^{#6}	68 ^{#7}								-	-	-	-	-	-	<0.5	-	<0.5
Chloromethane		0.5										-	-	-	-	-	-	<0.5	-	<0.5
cis-1,2-dichloroethene cis-1,3-dichloropropene	mg/kg mg/kg	0.01										-			-	-		<0.5 <0.5		<0.5 <0.5
Dibromomethane	mg/kg	0.5										-	-	-	-	-	-	<0.5	-	<0.5
Dichloromethane		0.4	0.78#6	1.56#7							·	-	-	-	-	-	-	<0.5	-	<0.5
Hexachlorobutadiene Frichloroethene		0.02	100#6	200#7								-					<u>-</u>	<0.5 <0.5	-	<0.5 <0.5
Tetrachloroethene	mg/kg	0.02	3.8 ^{#8}	34 ^{#9}								-	-		-		-	<0.5	-	<0.5
trans-1,2-dichloroethene	mg/kg	0.02										-	-	-	-	-	-	<0.5	-	<0.5
rans-1,3-dichloropropene Vinyl chloride		0.5	3.4#6	6.8#7								-		-	-	<u>-</u>	<u>-</u>	<0.5 <0.5	-	<0.5 <0.5
ogenated Benzenes	Ilig/kg	0.02	3.4	0.8					-				<u> </u>	<u> </u>	-	<u> </u>		~0.0	<u> </u>	~0.0
1,2,4-trichlorobenzene		0.01	13#6	30#7								-	-	-	-	-	-	<0.5	-	<0.5
1,2-dichlorobenzene 1,3-dichlorobenzene		0.02	3.4 ^{#6} 4.8 ^{#6}	6.8 ^{#7} 9.6 ^{#7}								-		-			<u>-</u>	<0.5 <0.5	-	<0.5 <0.5
1,4-dichlorobenzene		0.02	3.6 ^{#6}	9.6** 7.2 ^{#7}								-					<u> </u>	<0.5		<0.5
4-chlorotoluene	mg/kg	0.5										-	-	-	-	-	-	<0.5	-	<0.5
Bromobenzene		0.5	0#6	40 ^{#7}								-	-	-	-	-	-	<0.5	-	<0.5
Chlorobenzene	mg/kg	0.02	6 ^{#6}	12 ^{#7}								-	-	-	-	-	-	< 0.5	-	< 0.5



Table R1 Summary of Analytical Results for Soil Samples – Human Health and Ecological Criteria (2 of 18)

										Sample Name 991/GW01_0.0_0.1 LocCode GW01 ample_Depth_Range 0-0.1 Monitoring_Round	991/GW01_3.2_3. GW01 3.2-3.4	4 991/GW02_0.1_0.2 GW02 0.1-0.2	991/GW03_0.0_0.1 GW03 0-0.1	991/GW03_3.0_3.1 GW03 3-3.1	991/SB01_0.0_0.1 SB01 0-0.1	991/SB02_0.0_0. SB02 0-0.1	1 991/SB02_0.4_0 SB02 0.4-0.5	.5 991/SB03_0.0_0.1 SB03 0-0.1
										SampleComments FILL Sample Date 19/05/2020	NAT 19/05/2020	FILL 19/05/2020	FILL 19/05/2020	NAT 19/05/2020	FILL 20/05/2020	FILL 20/05/2020	NAT 20/05/2020	FILL 20/05/2020
			(02) ECO-SQC (Residential/ Open Space)	(03) ECO-SQC (Commercial/ Industrial)	(04) HH-SQC A (Low Density Residential)	(04) HH-SQC B (High Density Residential)	(Recreational/ Open Space)	(04) HH-SQC D (Commercial/ Industrial)	\(\frac{\{07\}}{\text{TPH Mgt}} \frac{\{08\}}{\text{TPH Mg}} \\ \text{Limit} \text{Limit} \text{(Commercial} \text{(Commercial} \qquad \qq \qquad \qq\qq\qq\qq\qq\	Protection of								
Analyte	Units	EQL		industrialy	residentialy	residentialy	Орен орассу	maastary	Parkland) Industrial)	Structures								
Hexachlorobenzene	mg/kg	0.03	100#6	200#7	10	15	10	80		-	-	-	-	-	-	<0.05	-	<0.05
Halogenated Hydrocarbons 1,2-dibromoethane	ma/ka	0.5														<0.5		<0.5
Bromomethane	mg/kg mg/kg	0.5								<u>-</u>			-		-	<0.5 <0.5	-	<0.5 <0.5
Dichlorodifluoromethane	mg/kg	0.5	40#6	80 ^{#7}						-	-	-	-	-	-	<0.5	-	<0.5
lodomethane Trichlorofluoromethane	mg/kg mg/kg	0.5		32#7						<u>-</u>		-	-	-	-	<0.5 <0.5	-	<0.5 <0.5
Halogenated Phenois	Ilig/kg	0.5	16"	32"								<u> </u>				~0.3		-0.0
2,3,5,6-Tetrachlorophenol	mg/kg	0.03								-	-	-	-	-	-	-	-	-
2,4,5-trichlorophenol 2,4,6-trichlorophenol	mg/kg mg/kg	0.05		10 ^{#7}						-	-	-	-	-	-	<1 <1	-	<1 <1
2,4-dichlorophenol	mg/kg	0.03		3.36 ^{#7}							-	-	-	-	-	<0.5		<0.5
2,6-dichlorophenol	mg/kg	0.03								-	-	-	-	-	-	<0.5	-	<0.5
2.3.4.5 & 2.3.4.6-Tetrachlorophenol 2-chlorophenol	mg/kg mg/kg	0.05		3.12#7						<u>-</u>	-	-				<0.5	-	<0.5
Pentachlorophenol	mg/kg	0.03		3.12" 28 ^{#9}	100	130	120	660		<u> </u>		-	-	-		<1		<1
tetrachlorophenols	mg/kg	10		*						-	-	-	-	-	-	<10	-	<10
Herbicides Dinoseb	mg/kg	5								-		-	-			<20	-	<20
Inorganics	ilig/ng									<u> </u>	<u> </u>	-	-	-	<u> </u>	-20		-20
% Moisture	%	1				""	***			19	15	-	11	14	17	16	8.5	14
Cyanide Total Fluoride	mg/kg mg/kg	40			250#10	300#10	240#10	1500 ^{#10}		<u> </u>	-		-			<5 <100		<5 <100
Moisture Content (dried @ 103°C)	%	1								<u> </u>		-	-	-		-		-
pH (aqueous extract)	pH_Units	s 0.1								-	-	-	-	-	-	7.4	-	9.3
Lead Lead	mg/kg	5	1100#11	1800#11	300	1200	600	1500		-	6.6	-	-	6.4	1500	1900	120	120
MAH	mg/kg		1100	1600	000	1200	000	1000			0.0		-	0.4	1000	1300	120	120
Monocylic aromatic hydrocarbons EPAVic	mg/kg									-	-	-	-	-	<0.6	-	<0.6	-
1,2,4-trimethylbenzene Total MAH	mg/kg mg/kg	0.5								· ·		-	-		-	<0.5 <0.5	-	<0.5 <0.5
1,3,5-trimethylbenzene	mg/kg	0.5								-	-	-	-	-	-	<0.5	-	<0.5
Isopropylbenzene	mg/kg	0.5								-	-	-	-	-	-	<0.5	-	<0.5
Styrene Metals	mg/kg	0.5	17.2#6	34.4#7						-	-	-	-	-	-	<0.5	-	<0.5
Arsenic	mg/kg	2	100#11	160#11	100	500	300	3000		-	7	-	-	2.9	16	9.2	13	7
Barium	mg/kg	10	750#6	1500#7						-	-	-	-	-	-	-	-	-
Beryllium Cadmium	mg/kg mg/kg	0.4	4 ^{#6}	8 ^{#7}	60 20	90 150	90	500 900		<u>-</u>	<0.4	-	-	<0.4	0.5	0.7	<0.4	<0.4
Chromium (hexavalent)	mg/kg	0.5		1.4#9	100	500	300	3600		-	-	-	-	-	-	<1	-	<1
Chromium (III+VI)	mg/kg	2	510 ^{#12}	840 ^{#12}	100#13	500#13	300#13	3600#13		-	89	-	-	21	16	17	6.8	21
Cobalt Copper	mg/kg mg/kg	5	40 ^{#6} 210 ^{#14}	80 ^{#7} 300 ^{#14}	100 6000	600 30000	300 17000	4000 240000		· · · · · · · · · · · · · · · · · · ·	- <5	-		- <5	95	180	12	23
Manganese	mg/kg	5	220#15	220#15	3800	14000	19000	60000		-	-	-	-	-	-	-	-	-
Mercury	mg/kg	0.1	12#16	50#17	40#18	120#18	80#18	730 ^{#18}		-	<0.1	-	-	<0.1	1.6	0.7	<0.1	<0.1
Molybdenum Nickel	mg/kg mg/kg	2	40 ^{#6} 200 ^{#19}	40 ^{#7} 330 ^{#19}	400	1200	1200	6000		<u>-</u>	- 19	-	-	7.5	- 16	<5 21	- <5	<5 52
Selenium	mg/kg	2	1 ^{#8}	2.9#9	200	1400	700	10000		-	-	-	-	-	-	<2	-	<2
Silver	mg/kg	0.2	20#6	40#7						-	-	-	-	-	-	0.4	-	<0.2
Vanadium	mg/kg mg/kg	5	130#8	130#9						<u> </u>		-	-		-	- 29	-	<10 -
Zinc	mg/kg	5	520 ^{#20}	770 ^{#20}	7400	60000	30000	400000		-	18	-	-	9.3	940	850	120	94
Organochlorine Pesticides 4,4-DDE		0.05														20.0F		>0.0F
a-BHC	mg/kg mg/kg	0.05								-		-	-	-	-	<0.05 <0.05	-	<0.05 <0.05
Aldrin	mg/kg	0.03	0.044#6	0.088#7						-	-	-	=	-	-	<0.05	-	<0.05
Aldrin + Dieldrin b-BHC	mg/kg	0.03			6	10	10	45		-	-	-	-	-	-	<0.05	-	<0.05
b-BHC chlordane	mg/kg mg/kg	0.03		2.16 ^{#7}	50	90	70	530		<u>-</u>		-	-		-	<0.05 <0.1	-	<0.05 <0.1
Chlordane (cis)	mg/kg	0.03								-	-	-	-	-	-	=	-	-
Chlordane (trans)	mg/kg	0.03								-	-	-	-	-	-	-0.05	-	-0.05
d-BHC DDD	mg/kg mg/kg	0.03		13.6 ^{#7}						<u>-</u>		-	-	-	-	<0.05 <0.05	-	<0.05 <0.05
DDT	mg/kg	0.05	180	640						-	-	-	-	-	-	0.14	-	<0.05
DDT+DDE+DDD Dieldrin	mg/kg	0.05		0.000#7	240	600	400	3600		-	-	-	-	-	-	0.14	-	<0.05
Endosulfan	mg/kg mg/kg	0.03		0.088 ^{#7}	270	400	340	2000		-		-	-	-	-	<0.05 -	-	<0.05
Endosulfan I	mg/kg	0.05		U.U						-	-	-	-	-	-	<0.05	-	<0.05
Endosulfan II	mg/kg	0.03								-	-	-	-	-	-	<0.05	-	<0.05
Endosulfan sulphate Endrin	mg/kg mg/kg	0.03		0.038#7	10	20	20	100		-	-	-	-	-	-	<0.05 <0.05	-	<0.05 <0.05
Endrin aldehyde	mg/kg	0.03		3.000						-	-	-	-	-	-	<0.05	-	<0.05
Endrin ketone	mg/kg	0.05		#7						•	-	-	-	-	-	<0.05	-	<0.05 <0.05
g-BHC (Lindane) Heptachlor	mg/kg mg/kg	0.03		12 ^{#7}	6	10	10	50		<u> </u>		-	-	-		<0.05 <0.05	-	<0.05 <0.05
Heptachlor epoxide	mg/kg	0.03		V. T						-	-	-	-	-	-	<0.05	-	<0.05
Methoxychlor	mg/kg	0.03			300	500	400	2500 160		-	-	-	-	-	-	<0.05	-	<0.05
Toxaphene	mg/kg	1			20	30	30	160		-	-	-	-	-	-	<1	-	<1



Summary of Analytical Results for Soil Samples – Human Health and Ecological Criteria (3 of 18) Table R1

alyte										LocCode GW01 pple_Depth_Range 0-0.1	GW01 3.2-3.4	GW02 0.1-0.2	GW03 0-0.1	GW03 3-3.1	SB01 0-0.1	SB02 0-0.1	SB02 0.4-0.5	SB03 0-0.1
lyte										Monitoring_Round SampleComments FILL Sample Date 19/05/2020	NAT 19/05/2020	FILL 19/05/2020	FILL 19/05/2020	NAT 19/05/2020	FILL 20/05/2020	FILL 20/05/2020	NAT 20/05/2020	FILL 20/05/2020
yte		{02} ECO-SQ (Residential/ O	pen (Commercial/	(Low Density	(High Density	{04} HH-SQC C (Recreational/	{04} HH-SQC D (Commercial/	{07} TPH Mgt Limit	{08} TPH Mgt Limit	{26} SQC for Protection of								
yte	11	Space)	Industrial)	Residential)	Residential)	Open Space)	Industrial)	(Residential/ Parkland)	(Commercial/ Industrial)	Buildings and Structures								
	Units	EQL						<u></u>										
/Phenols																		
,4-dimethylphenol		0.5								-	-	-	-	-	-	<0.5	-	<0.
,4-dinitrophenol		5								-	-	-	-	-	-	<5	-	<5
-methylphenol -nitrophenol		0.2								-	-		-	-	<u> </u>	<0.2	<u> </u>	<0.
&4-methylphenol		0.4											-			<0.4	-	<0.
6-Dinitro-2-methylphenol	mg/kg	5								-	-	-	-	-	-	<5	-	</td
chloro-3-methylphenol	mg/kg	0.03								-	-	-	-	-	-	<1	-	<
nitrophenol	mg/kg	5								-	-	-	-	-	-	<5	-	<
cenaphthene		0.5								-	<0.5	-	-	<0.5	<0.5	<0.5 4	<0.5	<0
penaphthylene httpracene	mg/kg mg/kg	0.5 0.5 2.5 ^{#8}	32#9							-	<0.5 <0.5	-	-	<0.5 <0.5	1.4 3.8	9.9	<0.5 <0.5	<0
enz(a)anthracene		0.5 0.5#6	1 ^{#7}							-	<0.5	-		<0.5	8.5	27	0.6	0
enzo(a) pyrene	mg/kg	0.5 0.7	1.4							-	<0.5	-	-	<0.5	9	32	0.8	0.
enzo(b+j)fluoranthene	mg/kg	0.5								-	<0.5	-	-	<0.5	6	24	0.6	0.
enzo(b+k)fluoranthene		0.5								<u>-</u>	-	-	-	-	-	-	-	-
enzo(b)fluoranthene enzo(g,h,i)perylene	mg/kg	0.5 0.5 6.6 ^{#6}	10.0#7							-	<0.5	-	-	<0.5	4.7	21	<0.5	<0
enzo(k)fluoranthene		0.5 6.6 ^{#6} 0.5 7.6 ^{#6}	13.2 ^{#7} 15.2 ^{#7}							-	<0.5	-	-	<0.5	6.9	23	0.8	1.
hrysene		0.5 7#6	15.2							-	<0.5		-	<0.5	8.7	24	0.7	0.
ibenz(a,h)anthracene	mg/kg	0.5	14							-	<0.5	-	-	<0.5	1.2	4.1	<0.5	<0
luoranthene		0.5 50#8	180#9							-	<0.5	-	-	<0.5	20	56	1	1.
luorene	mg/kg	0.5								-	<0.5	-	-	<0.5	0.8	1.1	<0.5	<0
deno(1,2,3-c,d)pyrene		0.5 0.38#6	0.76 ^{#7}							<u>-</u>	<0.5	-	-	<0.5	3.8	21	<0.5	<0
aphthalene AHs (Sum of total)		0.5 170 0.5	370	3 ^{#2} 300	3 ^{#2}	1900 ^{#3} 300	11000 ^{#3} 4000			-	<0.5 <0.5	-	-	<0.5 <0.5	<0.5 107.8	<0.5 336.1	<0.5 5.6	<0
henanthrene	mg/kg mg/kg	0.5 6.2#6	12.4**	300	400	300	4000			-	<0.5	-	-	<0.5	14	34	<0.5	1.
henol		0.5 0.2	12.4	3000	45000	40000	240000			-	-	_	-	-	-	<0.5	-	<0
/rene		0.5	120							-	<0.5	-	-	<0.5	19	55	1.1	1.
enzo(a)pyrene TEQ calc (LOR)		0.5		3	4	3	40			-	1.2	-	-	1.2	13	46	1.6	1.
enzo(a)pyrene TEQ calc (Zero)	mg/kg	0.5		3	4	3	40			-	<0.5	-	-	<0.5	13	46	1	0.
olics enols (Total Halogenated)	mg/kg	0.03								-	-	-	_	-	_	<1	-	<
nenols (Total Non Halogenated)		1								-	-	-	-	-	-	<20	-	<2
chlorinated Biphenyls		0.4														-0.4		-0
rochlor 1016 rochlor 1221		0.1								-	-	-	-	-	-	<0.1 <0.1		<0.
rochlor 1232		0.1												-		<0.1		<0.
rochlor 1242		0.1								-	-	-	-	-	-	<0.1	-	<0.
rochlor 1248	mg/kg	0.1								-	-	-	-	-	-	<0.1	-	<0.
rochlor 1254		0.1								-	-	-	-	-	-	<0.1	-	0.:
rochlor 1260 CBs (Sum of total)		0.1	#0	1						-	-	-	-	-	-	<0.1	-	<0
ents	mg/kg	0.1 1.3#8	33#9	-	- '		,	_		-	-	-	-	-	-	<0.1	-	0.
ethyl Ethyl Ketone	mg/kg	0.5 35#6	70#7								-	_	-	-	-	<0.5	-	<0
-Methyl-2-pentanone		0.5								-	-	-	-	-	-	<0.5	-	<0
cetone	mg/kg	0.5								-	-	-	-	-	-	<0.5	-	<0
lyl chloride	mg/kg	0.5								-	-	-	-	-	-	<0.5	-	<0
arbon disulfide	mg/kg	0.5						_		-	-	-	-	-	-	<0.5	-	<0
Petroleum Hydrocarbons (TPHs) 10-C16	mg/kg	50 120	170	3300#3	4200#3	3800#3	20000#3	<u>1000</u>	1000	-	<50	_	_	<50	<50	<50	<50	<5
16-C34	mg/kg	100 300#1	1700#1	4500 ^{#3}	5800 ^{#3}	5300 ^{#3}	27000 ^{#3}	2500 ^{#21}	3500 ^{#21}	-	<100	-	-	<100	480	1200	<100	<1
34-C40	mg/kg	100 2800#1	3300#1	6300#3	8100#3	7400 ^{#3}	38000#3	10000	10000	-	<100	-	-	<100	<100	150	<100	<1
2-NAPHTHALENE	mg/kg	50		110#2	110#5					-	<50	-	-	<50	<50	<50	<50	<5
6 - C9	mg/kg	10							<u></u>	-	-	-	-	-	-	-	-	
10 - C14 15 - C28	mg/kg	50								-	-	-	-	-	-	-	-	-
15 - C28 29-C36	mg/kg mg/kg	100								-		-	-		-	-	-	
C10 - C36 (Sum of total)	mg/kg	50								-			-		-			
		50								-	<100	-	-	<100	480	1350	<100	<1
10 - C40 (Sum of total)	mg/kg	20		4400#3	5600 ^{#3}	5100 ^{#3}	26000 ^{#3}	700#21	700#21	-	<20	-	-	<20	<20	<20	<20	<2



Table R1 Summary of Analytical Results for Soil Samples – Human Health and Ecological Criteria (4 of 18)

										Sample Name 991/SB08 LocCode SB08 nple_Depth_Range 0.7-0.8 Monitoring_Round		991/SB08_1.3_1 SB08 1.3-1.4	.4 991/SB09_0.0_0 SB09 0-0.1	0.1 991/SB10_0.4_0. SB10 0.4-0.5	5 991/SB10_0.8_0 SB10 0.8-0.9	.9 991/SB11_0.0_0 SB11 0-0.1	0.1 991/SB12_0.0_0 SB12 0-0.1	0.1 991/SB12_0.5_0 SB12 0.5-0.6	.6 991/SB12_0.6_0 SB12 0.6-0.7	0.7 BH1-0.0 BH1 0 Due Dilligence
										SampleComments FILL Sample Date 20/05/202		NAT 20/05/2020	FILL 20/05/2020	FILL 20/05/2020	NAT 20/05/2020	FILL 20/05/2020	FILL 20/05/2020	NAT 20/05/2020	NAT 20/05/2020	29/03/2011
nalyte			(03) ECO-SQC (Commercial/ Industrial)	{04} HH-SQC A (Low Density Residential)	{04} HH-SQC B (High Density Residential)	{04} HH-SQC C (Recreational/ Open Space)	{04} HH-SQC D (Commercial/ Industrial)	{07} TPH Mgt Limit (Residential/ Parkland)	{08} TPH Mgt <u>Limit</u> (Commercial/ <u>Industrial)</u>	(26) SQC for Protection of Buildings and Structures										
CEC	meq/100g 0.05										-	-	29	-	-	-	-	12	-	-
Mass of test sample	g										-	-	-	-	-	33	46	-	-	-
Organochlorine pesticides EPAVic Other organochlorine pesticides EPAVic	mg/kg mg/kg										-	-		<1 <0.75	-		-	-		<1.2 <0.8
Vic EPA IWRG 621 OCP (Total)* Vic EPA IWRG 621 Other OCP (Total)*	mg/kg 0.03 mg/kg 0.03										-	-	-	<0.1 <0.1	-	-	-	-	-	-
lycyclic Aromatic Hydrocarbons (PAHs)																				-
Polycylic aromatic hydrocarbons EPAVic enols	mg/kg										-	<7.5	28.85	20.65	<7.5	<7.5	30.9	-	<7.5	15.1
Phenols (non-halogenated) EPAVic Phenols(halogenated) EPAVic	mg/kg mg/kg										-	-	-	<37.2 <5.5	-	-	-	-		<2 <5
OC 2-Cyclohexyl-4.6-dinitrophenol	mg/kg 5											-	-	<20	-	-	-	-	-	-
C Vic EPA IWRG 621 CHC (Total)*	mg/kg 0.5										_	-	-	<0.5	-	-	-	-		_
Vic EPA IWRG 621 Other CHC (Total)*	mg/kg 0.5										-	-	-	<0.5	-	-	-	-	-	-
latile Organic Compounds - U Sum of monocyclic aromatic hydrocarbons	mg/kg 0.2										-	-	-	-	-	-	-	-	-	-
Sum of other chlorinated hydrocarbons Sum of volatile chlorinated hydrocarbons	mg/kg 0.01 mg/kg 0.01										-				-	-		-	-	-
bestos FA- Comment	Comment										-	-	-	-	-	1	1	-	-	-
ACM - Comment Asbestos fibres	Comment Comment										-	-	-	-	-	1	1	-	-	-
Asbestos from ACM in Soil Asbestos from FA & AF in Soil	%w/w %w/w										-		-	-		0	0		-	-
AF - Comment	Comment										-	-	-	-	-	1	1	-	-	-
Organic Fibres - Comment Mass ACM	Comment g										-	-	-	-	-	0	0	-	-	-
Mass AF Mass Asbestos in ACM	g g										-	-	-	-	-	0	0	-	-	-
Mass Asbestos in AF Mass Asbestos in FA	g g										-	-	-	-	-	0	0	-	-	-
Mass Asbestos in FA & AF Mass FA	g a										-	-	-	-	-	0	0	-	-	-
Respirable Fibres - Comment	Comment										-	-	-	-	-	1	1	-	-	-
Synthetic Fibres - Comment EX	Comment										-	-	-	-	-	1	1	-	-	-
Benzene Ethylbenzene	mg/kg 0.1 mg/kg 0.1	50 ^{#1} 70 ^{#1}	75 ^{#1} 165 ^{#1}	0.5 ^{#2} 55 ^{#2}	0.5 ^{#2} 55 ^{#2}	120 ^{#3} 5300 ^{#3}	3 ^{#2} 27000 ^{#3}				<0.1	<0.1 <0.1	<0.1 <0.1	<0.1 <0.1	<0.1 <0.1	<0.1 <0.1	<0.1 <0.1	-	<0.1 <0.1	<0.2 <0.5
Foluene Kylene (m & p)	mg/kg 0.1 mg/kg 0.2	85#1	135#1	160#2	160#2	18000#3	99000#3				<0.1 <0.2	<0.1 <0.2	<0.1 <0.2	<0.1 <0.2	<0.1 <0.2	<0.1 <0.2	<0.1 <0.2	-	<0.1 <0.2	<0.5 <0.5
Xylene (o) Xylene Total	mg/kg 0.1 mg/kg 0.3	45#4	95#4	40#2	40 ^{#2}	15000 ^{#3}	230#2				<0.1 <0.3	<0.1 <0.3	<0.1 <0.3	<0.1 <0.3	<0.1 <0.3	<0.1 <0.3	<0.1 <0.3	-	<0.1 <0.3	<0.5
C6-C10 less BTEX (F1) orinated Hydrocarbons	mg/kg 20	180	215	40#5	40#3	10000	250 ^{#5}				<20	<20	<20	<20	<20	<20	<20	-	<20	-
Chlorinated hydrocarbons EPAVic	mg/kg										-	-	-	<8.5	÷	-	-	-	-	-
Other chlorinated hydrocarbons EPAVic 1,1,1,2-tetrachloroethane	mg/kg mg/kg 0.01										-	-	-	<7.5 <0.5	-	-	-	-	-	-
1,1,1-trichloroethane 1,1,2,2-tetrachloroethane	mg/kg 0.01 mg/kg 0.02	17.6 ^{#6}	35.2 ^{#7}								-	-	-	<0.5 <0.5	-	-	-	-	-	-
,1,2-trichloroethane .1-dichloroethane	mg/kg 0.04 mg/kg 0.5	80 ^{#6} 8.4 ^{#6}	160 ^{#7} 16.8 ^{#7}								-	-	-	<0.5 <0.5	-	-	-	-	-	-
1,1-dichloroethene	mg/kg 0.01 mg/kg 0.5	50 ^{#6}	100#7								-	-	-	<0.5 <0.5	-	-	-	-	-	-
,2-dichloroethane	mg/kg 0.02	48#6	96#7								-	-	-	<0.5	-	-	-	-	-	-
,2-dichloropropane ,3-dichloropropane	mg/kg 0.5 mg/kg 0.5	25 ^{#6} 25 ^{#6}	50 ^{#7}								-	-	-	<0.5 <0.5	-				-	-
romochloromethane romodichloromethane	mg/kg 0.5 mg/kg 0.5										-	-		<0.5 <0.5	-				-	-
romoform Carbon tetrachloride	mg/kg 0.5 mg/kg 0.01	5.8 ^{#6}	11.6 ^{#7}								-	-	-	<0.5 <0.5	-	-	-	-	-	-
chlorodibromomethane chloroethane	mg/kg 0.5 mg/kg 0.5	0.0	11.0								-	-	-	<0.5 <0.5	-	-	-	-	-	-
hloroform	mg/kg 0.02	34#6	68 ^{#7}								÷	-	-	<0.5	-	-	-	-	-	-
hloromethane s-1,2-dichloroethene	mg/kg 0.5 mg/kg 0.01										-	-	-	<0.5 <0.5	-	-	-	-		-
s-1,3-dichloropropene ibromomethane	mg/kg 0.5 mg/kg 0.5										-	-	-	<0.5 <0.5	-	-	-	-	-	-
Dichloromethane Hexachlorobutadiene	mg/kg 0.4 mg/kg 0.02	0.78#6	1.56 ^{#7}						·		-	-	-	<0.5 <0.5	-	-	-		-	-
richloroethene etrachloroethene	mg/kg 0.02 mg/kg 0.02	100 ^{#6} 3.8 ^{#8}	200 ^{#7} 34 ^{#9}								-	-	-	<0.5 <0.5	-	-	-	-	-	-
rans-1,2-dichloroethene	mg/kg 0.02	3.0	34								-	-	-	<0.5	-	-	-	-	-	-
	mg/kg 0.5										-	-	-	<0.5 <0.5	-	-			-	-
/inyl chloride	mg/kg 0.02	3.4 ^{#6}	6.8#7																	
/inyl chloride ogenated Benzenes		3.4 ^{#6}	6.8 ^{#7}								-	-	-	<0.5	-	-	-	-	-	-
trans-1,3-dichloropropene Vinyl chloride ogenated Benzenes 1,2,4-trichlorobenzene 1,3-dichlorobenzene 1,3-dichlorobenzene	mg/kg 0.02 mg/kg 0.01 mg/kg 0.02	13 ^{#6} 3.4 ^{#6}	30 ^{#7} 6.8 ^{#7}																	- - - -
Vinyl chloride ogenated Benzenes 1,2,4-trichlorobenzene 1,2-dichlorobenzene	mg/kg 0.02 mg/kg 0.01 mg/kg 0.02	13 ^{#6}	30 ^{#7}								-	-	-	<0.5 <0.5	-	- -	-	-	-	-



Table R1 Summary of Analytical Results for Soil Samples – Human Health and Ecological Criteria (5 of 18)

											Sample Name 991/SB08_0.7 LocCode SB08 aple_Depth_Range 0.7-0.8 Monitoring_Round	0.8 991/SB08_1.3_1 SB08 1.3-1.4	991/SB09_0.0_0 SB09 0-0.1	0.1 991/SB10_0.4_0 SB10 0.4-0.5	.5 991/SB10_0.8_0 SB10 0.8-0.9	0.9 991/SB11_0.0_0 SB11 0-0.1	0.1 991/SB12_0.0_0 SB12 0-0.1	0.1 991/SB12_0.5_ SB12 0.5-0.6	0.6 991/SB12_0.6_0 SB12 0.6-0.7	.7 BH1-0.0 BH1 0 Due Dilligence
											SampleComments FILL Sample Date 20/05/2020	NAT 20/05/2020	FILL 20/05/2020	FILL 20/05/2020	NAT 20/05/2020	FILL 20/05/2020	FILL 20/05/2020	NAT 20/05/2020	NAT 20/05/2020	29/03/2011
			{02} ECO-SQC (Residential/ Ope Space)		{04} HH-SQC A (Low Density Residential)	{04} HH-SQC B (High Density Residential)	{04} HH-SQC C (Recreational/ Open Space)	{04} HH-SQC D (Commercial/ Industrial)	<u>Limit</u> (Residential/	(Commercial/	{26} SQC for Protection of Buildings and Structures									
Analyte	Units	EQL							<u>Parkland)</u>	Industrial)	Ordiotales									
Hexachlorobenzene alogenated Hydrocarbons	mg/kg	0.03	100#6	200#7	10	15	10	80			-	-	-	<0.05	-	-	-	-	-	<0.05
1,2-dibromoethane	mg/kg	0.5									-	-	-	<0.5	-	-	-	-	-	-
Bromomethane	mg/kg	0.5		_								-	=	<0.5	-	-	=	-	-	-
Dichlorodifluoromethane Iodomethane	mg/kg	0.5	40#6	80 ^{#7}							-	-	-	<0.5 <0.5		-	-	-	-	-
Trichlorofluoromethane	mg/kg mg/kg	0.5	16#6	32#7							-	-		<0.5	-		-			
Halogenated Phenois	5 5			02																
2,3,5,6-Tetrachlorophenol	mg/kg		#6								-	-	-	-	-	-	-	-	-	-
2,4,5-trichlorophenol 2,4,6-trichlorophenol	mg/kg mg/kg	0.05	4.4#6	10#7							-	-	-	<1 <1		-	-	-	-	<0.5 <0.5
2,4-dichlorophenol	mg/kg	0.03	4.4 ^{#6} 1.68 ^{#6}	10 ^{#7}							<u>-</u>	-		<0.5	-			-	-	<0.5
2,6-dichlorophenol	mg/kg	0.03	1.00	0.00							-	-	-	<0.5	-	-	-	-	-	<0.5
2.3.4.5 & 2.3.4.6-Tetrachlorophenol	mg/kg	0.05									-	-	-	-	-	-	-	-	-	-
2-chlorophenol Pentachlorophenol	mg/kg	0.03	1.56#6	3.12#7	100	130	120	660			-	-		<0.5 <1	-	-	-	-	-	<0.5
tetrachlorophenols	mg/kg mg/kg	0.2 10	11#8	28#9	100	130	120	000			-	-	-	<10	-	-	-	-	-	<2
Herbicides	99																			
Dinoseb	mg/kg	5									-	-	-	<20	-	-	-	-	-	-
Inorganics	0/											- 10				40				
% Moisture Cyanide Total	% mg/kg	1			250#10	300#10	240 ^{#10}	1500 ^{#10}			15	18	12	9.4	11	18	13	11	20	-
Fluoride	mg/kg	40			250	300	240	1500			-	-	-	<100	-		-	-	-	
Moisture Content (dried @ 103°C)	%	1									-	-	-	-	-	-	-	-	-	9.7
pH (aqueous extract)	pH_Unit	s 0.1									-	-	-	8.6	-	-	-	-	-	-
Lead Lead	malka	-	#11	#11	300	1200	600	1500			270	9.4	210	160	120	470	840		50	461
MAH	mg/kg	5	1100#11	1800#11	300	1200	000	1500			210	9.4	210	160	120	470	840	-	50	401
Monocylic aromatic hydrocarbons EPAVic	mg/kg										-	<0.6	<0.6	<1.1	<0.6	<0.6	<0.6	-	<0.6	<2.2
1,2,4-trimethylbenzene	mg/kg										-	-	-	<0.5	-	-	-	-	-	-
Total MAH	mg/kg	0.5									-	-	-	<0.5	-	-	-	-	-	-
1,3,5-trimethylbenzene Isopropylbenzene	mg/kg mg/kg	0.5									-			<0.5 <0.5	-		<u>-</u>	-	<u>-</u>	-
Styrene	mg/kg	0.5	17.2#6	34.4*7								-	-	<0.5			-	-		-
Metals																				
Arsenic	mg/kg	2	100#11	160#11	100	500	300	3000			10	4.1	7.2	4.9	2.4	3	10	-	10	6
Barium Beryllium	mg/kg mg/kg	10	750 ^{#6}	1500 ^{#7} 8 ^{#7}	60	90	90	500				-			-	-		-	-	90 <1
Cadmium	mg/kg	0.4	10#8	22 ^{#9}	20	150	90	900			0.4	<0.4	<0.4	<0.4	<0.4	<0.4	1.1	-	<0.4	<1
Chromium (hexavalent)	mg/kg	0.5	0.4#8	1.4*9	100	500	300	3600			-	-	-	<1	-	-	-	-	-	<0.5
Chromium (III+VI)	mg/kg	2	510 ^{#12}	840 ^{#12}	100#13	500#13	300 ^{#13}	3600#13			13	28	19	21	5.3	6.3	19	-	37	13
Copper Copper	mg/kg	5	40#6	80#7	100 6000	600 30000	300 17000	4000 240000			- 28	- <5	40	26	7.2	23	180	-	15	3 68
Manganese	mg/kg mg/kg	5	210 ^{#14} 220 ^{#15}	300 ^{#14} 220 ^{#15}	3800	14000	19000	60000			- 26	-	-	-	-	-	-		-	56
Mercury	mg/kg	0.1	12#16	50#17	40#18	120#18	80 ^{#18}	730#18			0.3	<0.1	0.3	0.5	<0.1	0.2	0.7	-	0.1	0.4
Molybdenum	mg/kg	2	40#6	40#7							-	-	-	<5	-	-	-	-	-	-
Nickel	mg/kg	2	200 ^{#19}	330#19	400	1200	1200	6000			12	8.2	22	13	<5	<5	28	-	18	7
Selenium Silver	mg/kg mg/kg	0.2	1″° 20 ^{#6}	2.9 ^{#9} 40 ^{#7}	200	1400	700	10000			-	-		<2 <0.2	-	-	-	-	-	-
Tin	mg/kg	5	20	40							-	-	-	<10	-	-	-	-	-	-
Vanadium	mg/kg	5	130#8	130#9							-	-	-	-	-	-	-	-	-	28
Zinc Organochlorine Pesticides	mg/kg	5	520#20	770 ^{#20}	7400	60000	30000	400000			390	14	210	200	170	190	970	-	62	473
4,4-DDE	mg/kg	0.05									_	_	-	<0.05	-	<u>-</u>	-	-	-	<0.05
a-BHC	mg/kg	0.03									-	-	-	<0.05	-	-	-	-	-	<0.05
Aldrin	mg/kg	0.03	0.044#6	0.088#7							-	-	-	<0.05	-	-	-	-	-	<0.05
Aldrin + Dieldrin	mg/kg	0.03			6	10	10	45			-	-	-	<0.05	-	-	-	-	-	-
b-BHC chlordane	mg/kg mg/kg	0.03	1.08#6	2.16#7	50	90	70	530			<u> </u>	-	<u>-</u>	<0.05 <0.1	-		-	-	-	<0.05
Chlordane (cis)	mg/kg	0.03	1.06	۷. ا۳	- 55	- 50	- 10	500			-	-	-	-	-	-	-	-	-	<0.05
Chlordane (trans)	mg/kg	0.03									-	-	-	-	-	-	-	-	-	<0.05
d-BHC	mg/kg	0.03	-								-	-	-	<0.05	-	-	-	-	-	<0.05
DDD DDT	mg/kg	0.05	6.8 ^{#6} 180	13.6 ^{#7} 640							-	-	-	<0.05 <0.05		-				<0.05
DDT+DDE+DDD	mg/kg mg/kg	0.05	100	040	240	600	400	3600						<0.05	-		-	-		<0.2
Dieldrin	mg/kg	0.03	0.044#6	0.088#7	,						-	-	-	<0.05	-	-	-	-	-	<0.05
Endosulfan	mg/kg	0.03	0.15#6	0.3#7	270	400	340	2000			-	-	-	-	-	-	-	-	-	-
Endosulfan I	mg/kg	0.05									-	-	-	<0.05	-	-	-	-	-	<0.05
Endosulfan II Endosulfan sulphate	mg/kg mg/kg	0.03									<u> </u>	-	- -	<0.05 <0.05	-	-	-	-	-	<0.05 <0.05
Endrin Sulphate	mg/kg	0.03	0.019#6	0.038#7	10	20	20	100			-	-	-	<0.05	-	-	-	-	-	<0.05
Endrin aldehyde	mg/kg	0.03		0.000							-	-	-	<0.05	-	-	-	-	-	<0.05
Endrin ketone	mg/kg	0.05									-	-	-	<0.05	-	-	-	-	-	<0.05
g-BHC (Lindane) Heptachlor	mg/kg mg/kg	0.03	5.9#6	12#7	6	10	10	50			<u>-</u>	-		<0.05 <0.05	-	-		-		<0.05 <0.05
Heptachlor epoxide	mg/kg	0.03	0.2#6	0.4#7	U	10	10	- 50			-	-		<0.05		-	-	-	<u>-</u>	<0.05
Methoxychlor	mg/kg				300	500	400	2500			-	-	-	<0.05	-	-	-	-	-	<0.2
Toxaphene	mg/kg	1			20	30	30	160			-	-	-	<1	-	-	-	-	-	-



Summary of Analytical Results for Soil Samples – Human Health and Ecological Criteria (6 of 18) Table R1

									1	LocCode SB08 nple_Depth_Range 0.7-0.8 Monitoring_Round	SB08 1.3-1.4	SB09 0-0.1	0.4	310 4-0.5 	SB10 0.8-0.9	SB11 0-0.1	SB12 0-0.1	SB12 0.5-0.6	SB12 0.6-0.7	BH1 0 Due Dil
										Sample Date 20/05/2020	NAT 20/05/202	FILL 0 20/05/:		LL 0/05/2020	NAT 20/05/2020	FILL 20/05/2020	FILL 20/05/2020	NAT 20/05/2020	NAT 20/05/2020	29/03/2
		(02) ECO-SQC (Residential/ Oper Space)		(04) HH-SQC A (Low Density Residential)	(04) HH-SQC B (High Density Residential)	{04} HH-SQC C (Recreational/ Open Space)	(04) HH-SQC D (Commercial/ Industrial)	{07} TPH Mgt Limit (Residential/	{08} TPH Mgt Limit (Commercial/	{26} SQC for Protection of Buildings and										
rte	Units E	QL						Parkland)	Industrial)	Structures										
Phenols																				
4-dimethylphenol	mg/kg 0									-		-	-	<0.5	-	-	-	-	-	<
-dinitrophenol nethylphenol	mg/kg 5 mg/kg 0	.2								<u> </u>		-	-	<5 <0.2		<u> </u>	-	-	-	
nitrophenol		.5								-		-	-	<1	-	-	-	-	-	<
4-methylphenol	mg/kg 0	.4								-		-	-	<0.4	-	-	-	-	-	
-Dinitro-2-methylphenol	mg/kg 5									-		-	-	<5	-	-	-	-	-	
nloro-3-methylphenol trophenol	mg/kg 0. mg/kg 5	.03								-		-	-	<1 <5	-	-	-	-	-	
naphthene		.5								<0		0.5	<0.5	<0.5	<0.5	<0.5	<0.5	-	<0.5	
naphthylene	mg/kg 0	.5								<0	<	0.5	0.5	<0.5	<0.5	<0.5	<0.5	-	<0.5	
hracene		.5 2.5#8	32#9							<0		0.5	0.8	0.8	<0.5	<0.5	0.7	-	<0.5	
z(a)anthracene zo(a) pyrene		.5 0.5 ^{#6} .5 0.7	1 ^{#7}									0.5	3.1	1.7 1.9	<0.5 <0.5	<0.5	2.6 3.5	-	<0.5	
zo(b+j)fluoranthene		.5 0.7 .5	1.4							1.		0.5	2.3	1.6	<0.5	<0.5 <0.5	2.7	-	<0.5 <0.5	
zo(b+k)fluoranthene		.5								-		-	-	-	-	-	-	-	-	
zo(b)fluoranthene		.5										-	-	-	-	-	-	-	-	
zo(g,h,i)perylene zo(k)fluoranthene		.5 6.6 ^{#6} .5 7.6 ^{#6}	13.2 ^{#7}							0. 1.		0.5	1.6	<0.5 1.9	<0.5 <0.5	<0.5	1.9 3.1	-	<0.5	
zo(k)fluoranthene vsene		.5 7.6 ^{#6} .5 7 ^{#6}	15.2 ^{#7}							1.		0.5	2.8	1.9	<0.5	<0.5 <0.5	3.1		<0.5 <0.5	
nz(a,h)anthracene		.5	17							<0		0.5	0.6	<0.5	<0.5	<0.5	0.6	-	<0.5	
ranthene	mg/kg 0	.5 50#8	180#9							2.	<	0.5	5.1	4.2	<0.5	<0.5	5.3	-	<0.5	
orene		5	n ===#7							<0		0.5	<0.5	<0.5	<0.5	<0.5	<0.5	-	<0.5	
no(1,2,3-c,d)pyrene nthalene		.5 0.38 ^{#6} .5 170	0.76 ^{#7} 370	2#2	2#2	4000#3	11000#3			0. <0		0.5	1.3 <0.5	<0.5 <0.5	<0.5 <0.5	<0.5 <0.5	1.6 <0.5	-	<0.5 <0.5	
Is (Sum of total)		.5	070	300	400	1900 ^{#3}	4000			13		0.5	30.4	20.5	<0.5	<0.5	32.6		<0.5	
nanthrene		.5 6.2 ^{#6}	12.4 ^{#7}							0.		0.5	1.7	3.1	<0.5	<0.5	1.6	-	<0.5	
enol		.5 20#8	128 ^{#9}	3000	45000	40000	240000			-		-	-	<0.5	-	-	-	-	-	
zo(a)pyrene TEQ calc (LOR)		.5 .5		3	4	3	40			2.		.2	5.6 4.6	3.8	<0.5 1.2	<0.5 1.2	5.9 5.2	-	<0.5 1.2	
to(a)pyrene TEQ calc (EGN)		.5		3	4	3	40			1.		0.5	4.6	2.4	<0.5	<0.5	5.2	-	<0.5	
cs																				
nols (Total Halogenated) nols (Total Non Halogenated)	mg/kg 0. mg/kg 1	.03								-		-	-	<1 <20	-	-	-	-	-	
lorinated Biphenyls																				
chlor 1016	mg/kg 0.									-		-	-	<0.1	-	-	-	-	-	
chlor 1221 chlor 1232	mg/kg 0. mg/kg 0.									-		-	-	<0.1		-	-		-	
chlor 1242	mg/kg 0									-		-	-	<0.1	-	-	-			
chlor 1248	mg/kg 0.									-		-	-	<0.1	-	-	-	-	-	
chlor 1254	mg/kg 0									-		-	-	<0.1	-	-	-	-	-	
chlor 1260 Is (Sum of total)	mg/kg 0. mg/kg 0.	.1 1.3 ^{#8}	33#9	1	1	1	7			<u> </u>		-	-	<0.1	-		-	-		
6	gritg 0	1.5	- 33											-0.1						
yl Ethyl Ketone	mg/kg 0.	.5 35#6	70 ^{#7}							-		-	-	<0.5	-	-	-	-	-	
thyl-2-pentanone		.5								-		-	-	<0.5	-	-	-	-	-	
one chloride	mg/kg 0. mg/kg 0.	.5								<u> </u>		-	-	<0.5 <0.5	-	-	-	-	-	
on disulfide		.5								-		-		<0.5	-	-	-		-	
troleum Hydrocarbons (TPHs)	<u> </u>	-																		
C16	mg/kg 5		170	3300#3	4200#3	3800#3	20000#3	<u>1000</u>	1000	<5		50	<50	<50	<50	<50	<50	-	<50	-
C34 C40		00 300 ^{#1}	1700 ^{#1}	4500 ^{#3}	5800 ^{#3}	5300 ^{#3}	27000#3	2500 ^{#21}	3500 ^{#21}	14 <1		100	190 <100	290 <100	<100 <100	<100 <100	210 <100		<100 <100	
APHTHALENE	mg/kg 10 mg/kg 50		3300#1	6300 ^{#3}	8100 ^{#3} 110 ^{#5}	7400#3	38000#3	<u>10000</u>	10000	<10		50	<50	<50	<100 <50	<100 <50	<100 <50	-	<100 <50	
09	mg/kg 1			110	110					-		-	-	-		-	-		-	
- C14	mg/kg 5											-	-	-	-	-	-	-	-	
· C28		00								-		-	-	-	-	-	-	-	-	
C26	mg/kg 1/ mg/kg 5/	00								<u> </u>		-	-	-	-	<u>-</u>		<u>-</u>		
C36 (Sum of total)	mg/kg 5									14		100	190	290	<100	<100	210	-	<100	
C36 - C36 (Sum of total) C40 (Sum of total)		0		4400#3	5600 ^{#3}	5100 ^{#3}	26000#3	700#21	700#21	<2		20	<20	<20	<20	<20	<20	-	<20	



Table R1 Summary of Analytical Results for Soil Samples – Human Health and Ecological Criteria (7 of 18)

									Mo	Sample Name BH1-0.4 LocCode BH1 e_Depth_Range 0.4 mitoring_Round Due Dillige mpleComments	23-Jun-11	23-Jun-11	23-Jun-11	23-Jun-11	23-Jun-11	23-Jun-11	23-Jun-11	23-Jun-11	23-Jun-11
		{02} ECO-SQC (Residential/ Open Space)	(03) ECO-SQC (Commercial/ Industrial)	{04} HH-SQC A (Low Density Residential)	{04} HH-SQC B (High Density Residential)	{04} HH-SQC C (Recreational/ Open Space)	{04} HH-SQC D (Commercial/ Industrial)	<u>Limit</u> (Residential/ (Co		Sample Date 29/03/2011 {26} SQC for Protection of Buildings and	16/06/2011	16/06/2011	16/06/2011	16/06/2011	16/06/2011	16/06/2011	20/06/2011	20/06/2011	20/06/2011
Analyte	Units E0	QL						<u>Parkland)</u> <u>In</u>	ndustrial)	Structures									
CEC Mass of test sample	meq/100g 0.0	05								-	-	-	-	-	-	-	-	-	-
DCP	9									<u> </u>		-	-		-			-	-
Organochlorine pesticides EPAVic Other organochlorine pesticides EPAVic	mg/kg mg/kg									-	<1.08 <0.78	-	-	-	-	<0.6 <0.39	1.73 0.5	-	-
Vic EPA IWRG 621 OCP (Total)*	mg/kg 0.									-	<0.06	-	-	-	-	<0.03	1.31	-	-
Vic EPA IWRG 621 Other OCP (Total)* Polycyclic Aromatic Hydrocarbons (PAHs)	mg/kg 0.	03								-	<0.06	-	-	-	-	<0.03	0.14	-	-
Polycylic aromatic hydrocarbons EPAVic	mg/kg									<8	4.1	<8	10.95	<8	54.35	<7	19.7	<8	76.85
Phenols (non-halogenated) EPAVic	mg/kg									-	<24	-	-	-	-	<24	<24	-	-
Phenols(halogenated) EPAVic	mg/kg									-	<0.62	-	-	-	-	<0.45	<0.62	-	-
2-Cyclohexyl-4.6-dinitrophenol	mg/kg 5									-	<5	-	-	-	-	<5	<5	-	-
Vic EPA IWRG 621 CHC (Total)*	mg/kg 0.	5									-	-	-	-		-	-	-	-
Vic EPA IWRG 621 Other CHC (Total)*	mg/kg 0.									-	-	-	-	-	-	-	-	-	-
/olatile Organic Compounds - U Sum of monocyclic aromatic hydrocarbons	mg/kg 0.:	2								-	<0.2	-	-		-	<0.2	<0.2	-	-
Sum of other chlorinated hydrocarbons	mg/kg 0.0	01								-	<0.01	-	-	-	-	<0.01	<0.01	-	-
Sum of volatile chlorinated hydrocarbons	mg/kg 0.	U1								-	<0.01	-	-	-	-	<0.01	<0.01	-	-
FA- Comment	Comment									-	-	-	-	-	-	-	-	-	-
ACM - Comment Asbestos fibres	Comment Comment									-	-	-	-	-	-	-	-	-	-
Asbestos from ACM in Soil Asbestos from FA & AF in Soil	%w/w %w/w									-	-	-	-	-	-	-	-	-	-
AF - Comment	Comment									-	-	-	-	-	-	-	-	-	-
Organic Fibres - Comment Mass ACM	Comment									-	-	-	-	-	-	-	-	-	-
Mass AF	g g									<u> </u>	-			<u> </u>			<u>-</u>	-	
Mass Asbestos in ACM Mass Asbestos in AF	g									-	-	-	-	-	-	-	-	-	-
Mass Asbestos in FA	g g									<u> </u>	-	-		-		-	-	-	-
Mass Asbestos in FA & AF Mass FA	g q	·							-	-	-	-	-	-	-	-	-	-	-
Respirable Fibres - Comment	Comment									-		-		-	-	-			-
Synthetic Fibres - Comment	Comment									-	-	-	-	-	-	-	-	-	-
Benzene	mg/kg 0.		75#1	0.5#2	0.5#2	120#3	3#2			<0.2		-	-	-	-	<0.2	<0.2	-	-
Ethylbenzene Toluene	mg/kg 0. mg/kg 0.		165 ^{#1}	55 ^{#2}	55 ^{#2}	5300 ^{#3}	27000 ^{#3} 99000 ^{#3}			<0.5 <0.5		-		-		<0.5 <0.5	<0.5 <0.5		-
Xylene (m & p)	mg/kg 0.:	2	100	100	100	10000	33333			<0.5		-	-	-	-	<0.5	<0.5	-	-
Xylene (o) Xylene Total	mg/kg 0. mg/kg 0.		95#4	40#2	40#2	15000#3	230**2			<0.5		-	-	-	-	<0.5 <0.5	<0.5 <0.5	-	-
C6-C10 less BTEX (F1) Chlorinated Hydrocarbons	mg/kg 20	180	215	40#5	40#3		250 ^{#5}			-	-	-	-	-	-	-	-	-	-
Chlorinated hydrocarbons EPAVic	mg/kg									-	<0.68	-	-	-	-	<0.68	<0.68	-	-
Other chlorinated hydrocarbons EPAVic 1,1,1,2-tetrachloroethane	mg/kg mg/kg 0.	01								-	<0.64 <0.01	-	-	-	-	<0.64 <0.01	<0.64 <0.01	-	-
1,1,1-trichloroethane	mg/kg 0.1 mg/kg 0.1		35.2 ^{#7}							<u> </u>	<0.01	-		<u> </u>		<0.01	<0.01		
1,1,2,2-tetrachloroethane	mg/kg 0.0 mg/kg 0.0		400#7							-	<0.02 <0.04	-	-	-	-	<0.02 <0.04	<0.02 <0.04	-	-
1,1-dichloroethane	mg/kg 0.	5 8.4#6	160 ^{#7} 16.8 ^{#7}							-	-	-	-	-	-	-	-	-	-
1,1-dichloroethene 1,2,3-trichloropropane	mg/kg 0.0 mg/kg 0.0	01 50 ^{#6}	100#7							-	<0.01	-	-	-	-	<0.01	<0.01	-	-
1,2-dichloroethane	mg/kg 0.0	02 48#6	96#7							-	<0.02	-	-	-	-	<0.02	<0.02	-	-
1,2-dichloropropane 1,3-dichloropropane	mg/kg 0.8 mg/kg 0.8		50 ^{#7}							-	-	-		-	-	-	-	-	-
Bromochloromethane	mg/kg 0.	5								-	-	-	-	-	-	-	-	-	-
Bromodichloromethane Bromoform	mg/kg 0.8 mg/kg 0.8											-	-	-		-		-	-
Carbon tetrachloride	mg/kg 0.0	01 5.8#6	11.6#7							-	<0.01	-	-	-	-	<0.01	<0.01	-	-
Chlorodibromomethane Chloroethane	mg/kg 0.4 mg/kg 0.4									-	-		-		-	-	-	-	-
Chloroform Chloromethane	mg/kg 0.0	02 34#6	68 ^{#7}							-	<0.02	-		-	-	<0.02	<0.02		-
cis-1,2-dichloroethene	mg/kg 0.8 mg/kg 0.8									<u> </u>	<0.01	-	-	-		<0.01	<0.01		-
cis-1,3-dichloropropene Dibromomethane	mg/kg 0.8 mg/kg 0.8									-	-	-	-	-	-	-	-	-	-
Dichloromethane	mg/kg 0.4	4 0.78#6	1.56#7							-	<0.4	-	-	-	-	<0.4	<0.4	-	-
Hexachlorobutadiene Trichloroethene	mg/kg 0.0 mg/kg 0.0		200#7							-	<0.02 <0.02	-	-	-	-	<0.02 <0.02	<0.02 <0.02	-	-
Tetrachloroethene	mg/kg 0.	02 3.8#8	34#9							-	<0.02	-	-	-	-	<0.02	<0.02	-	-
trans-1,2-dichloroethene trans-1,3-dichloropropene	mg/kg 0.0 mg/kg 0.0									-	<0.02 -	-	-	-	-	<0.02	<0.02		-
Vinyl chloride	mg/kg 0.0		6.8#7							-	<0.02	-	-	-	-	<0.02	<0.02	-	-
lalogenated Benzenes 1,2,4-trichlorobenzene	mg/kg 0.	01 13#6	30#7							-	<0.01	-	-	-	-	<0.01	<0.01	-	-
1,2-dichlorobenzene	mg/kg 0.0	02 3.4 ^{#6}	6.8 ^{#7}							-	<0.02	-	-	-	-	<0.02	<0.02	-	-
1,3-dichlorobenzene 1,4-dichlorobenzene	mg/kg 0.8 mg/kg 0.8		9.6 ^{#7} 7.2 ^{#7}								<0.02	-	-	-	-	<0.02	<0.02	-	-
4-chlorotoluene	mg/kg 0.	5								-	-	-	-	-	-	-	-	-	-
Bromobenzene Chlorobenzene	mg/kg 0.1 mg/kg 0.1		12 ^{#7}							-	<0.02	-	-	-	-	<0.02	<0.02	-	-



Table R1 Summary of Analytical Results for Soil Samples – Human Health and Ecological Criteria (8 of 18)

Property										s	Sample Name BH1-0.4 LocCode BH1 ample_Depth_Range 0.4 Monitoring_Round Due Dilligence SampleComments	BH10-0.01 BH10 0.01 e Soil Classification 23-Jun-11	BH10-0.7 BH10 0.7 Soil Classification 23-Jun-11	BH11-0.2 BH11 0.2 Soil Classification 23-Jun-11	BH11-0.4 BH11 0.4 Soil Classification 23-Jun-11	BH12-0.0 BH12 0 Soil Classification 23-Jun-11	BH12-0.7 BH12 0.7 Soil Classification 23-Jun-11	BH13-0.0 BH13 0 Soil Classification 23-Jun-11	BH13-0.5 BH13 0.5 Soil Classification 23-Jun-11	BH14-0.0 BH14 0 Soil Classification 23-Jun-11
Part				(Residential/ Open	(Commercial/	(Low Density	(High Density	(Recreational/	(Commercial/	<u>Limit</u> <u>Limit</u>	(26) SQC for Protection of	16/06/2011	16/06/2011	16/06/2011	16/06/2011	16/06/2011	16/06/2011	20/06/2011	20/06/2011	20/06/2011
Western West	Analyte	Units	EQL							Parkland) Industrial)	Structures									
Control Cont		mg/kg	0.03	100#6	200#7	10	15	10	80		-	<0.06	-	-	-	-	<0.03	<0.06	-	-
Control Cont		mg/kg	0.5								-	-	-	-	-	-	-	-	-	-
Martine 1964 1965				#6	27															
Triple				40**	80"′								-							
All Manufacture Manufactur	Trichlorofluoromethane			16 ^{#6}	32#7								-							
Section			0.00									*0.0C					*0.02	40.0C		
Mathematical Math				4.4#6	10 ^{#7}															
State Stat	2,4,6-trichlorophenol	mg/kg	0.05	4.4#6	10 ^{#7}						-		-	-	-	-	<0.05		-	-
Telephone				1.68#6	3.36#7								-							
Second S													-							
Part	2-chlorophenol	mg/kg	0.03		3.12#7							<0.06					<0.03	<0.06		
Part				11#8	28#9	100	130	120	660											
The column	tetrachlorophenois Herbicides	mg/kg	IU								-	-	-	-	-	-	-	-	-	-
Triange Tria		mg/kg	5								<u>-</u>	<5					<5	<5		
Part	Inorganics	0/	4										·		·	·	·		·	
From the part						250#10	300#10	240#10	1500#10											
Property 19						200	300	240	1000											
THE COLOR IN THE C																				
The content		pH_Units	0.1								-	-	-	-	-	-	-	-	-	-
Month Mont		mg/kg	5	1100#11	1800#11	300	1200	600	1500		28	381	10	186	17	1360	51	1180	38	646
Continue	MAH										.0.0	.0.7					-0.7	-0.7		
Table Part			0.5																	
Properties Pro																				
The column The																				
The column				17.0#6	24.4#7															
Septem	Metals	g.v.g	0.0	17.2	34.4					_		.0.0								
System						100	500	300	3000				7							
Communication Communicatio						60	90	90	500				-							
Content Cont						20	150	90	900											
County C																				
Coppose May	. ,										5									
Marking Mark			5					17000	240000			15	5	12	<5	313	13	148	10	57
Mayorian												- 0.5	0.1	- 0.2			- 0.1	- 0.7	- 0.1	
Misked M						40"10	120″10	80"10	730″10											
Sheet Mary	Nickel	mg/kg		200#19	330#19						8	5	6	3	<2	15	8	11	15	10
The control of the co			2			200	1400	700	10000											
Variable Mark Mar	Tin		5	20"	40‴′						-	7	<2 <5	<2 <5	<2 <5		<2 <5		<2 <5	
Name		mg/kg	5													-		-		-
4.4DE mpkg 055		mg/kg	5	520 ^{#20}	770 ^{#20}	7400	60000	30000	400000		66	321	11	114	19	1350	56	840	1060	231
### C		mg/kg	0.05									<0.06			-		<0.05	0.46		-
Addition	a-BHC	mg/kg	0.03								-	<0.06	-	-	-	-	<0.03	<0.06	-	-
Pattern Patt				0.044#6	0.088#7	6	10	10	45											
Chicrafane mg/kg 0.53 1.08° 2.18° 59 90 70 50 50 50 50 50 50 5						ь	10	10	45						-					
Chicago Chic	chlordane	mg/kg	0.03	1.08#6	2.16#7	50	90	70	530			<0.06			-		<0.03	0.14		
Fell C																				
DDD																				
Dieldrin mg/kg 0.05	DDD	mg/kg	0.05								-	<0.06	-	-	-	-	<0.05	<0.06	-	-
Dielorin mg/kg 0.03				180	640	240	600	400	2000											
Endosulfan mg/kg 0.03 0.15 0.36				0.044#6	0.088#7	240	600	400	3600											
Endosulfan I	Endosulfan		0.03			270	400	340	2000											
Endosulfan sulphate mg/kg 0.03 $0.01g/kg$ $0.03g/kg$ $0.03g/k$																				
Endrin																				
Endrin aldehyde	Endrin	mg/kg	0.03	0.019#6	0.038#7	10	20	20	100			<0.06					<0.03	<0.06		
g-BHC (Lindane) mg/kg 0.03 5.9% 12% $ 0.06$ $ 0.03$ 0.06 $ -$ Heptachlor mg/kg 0.03 0.2% 0.4% 0.04 0.05 0.0																				
Heptachlor mg/kg 0.03 0.2% 0.4% 6 10 10 50 - - <td></td> <td></td> <td></td> <td>5 Q^{#6}</td> <td>12^{#7}</td> <td></td>				5 Q ^{#6}	12 ^{#7}															
Methoxychlor mg/kg 0.03 300 500 400 2500 - < <0.06 < 0.03 <0.06			0.03			6	10	10	50											
						200	500	400	2500											
									2500 160											



Summary of Analytical Results for Soil Samples – Human Health and Ecological Criteria (9 of 18) Table R1

									N	Sample Name BH1-0.4 LocCode BH1 nple_Depth_Range 0.4 Monitoring_Round Due Dill SampleComments	BH10 0.01 ligence Soil C 23-Jui	lassification n-11	23-Jun-11	23-Jun-11	23-Jun-11	23-Jun-11	23-Jun-11	23-Jun-11	23-Jun-11	23-Jun-11
		{02} ECO-SQC		{04} HH-SQC A			{04} HH-SQC D	{07} TPH Mgt	{08} TPH Mgt	Sample Date 29/03/20 {26} SQC for	011 16/06/	2011	16/06/2011	16/06/2011	16/06/2011	16/06/2011	16/06/2011	20/06/2011	20/06/2011	20/06/2011
		(Residential/ Open Space)	(Commercial/ Industrial)	(Low Density Residential)	(High Density Residential)	(Recreational/ Open Space)	(Commercial/ Industrial)	<u>Limit</u> (Residential/	<u>Limit</u> (Commercial/	Protection of Buildings and										
rte	Units E	QL						Parkland)	Industrial)	Structures										
Phenols																				
4-dimethylphenol	mg/kg 0.	.5									-	<1	-	-	-		<1	<1	-	
4-dinitrophenol	mg/kg 5										-	<5	-	-	-	-	<5	<5	-	-
methylphenol	mg/kg 0.										-	<1	-	-	-		<1	<1	-	-
nitrophenol &4-methylphenol	mg/kg 0. mg/kg 0.										-	<1	-	-			<1 <1	<1 <1	-	-
6-Dinitro-2-methylphenol	mg/kg 5										-	<5	-	-	-	-	<5	<5	-	-
chloro-3-methylphenol		.03									-	<0.06	-	-	-	-	< 0.03	<0.06	-	-
nitrophenol	mg/kg 5										-	<5	-	-	-	-	<5	<5	-	-
enaphthene enaphthylene	mg/kg 0. mg/kg 0.										(0.5 (0.5	<0.5 <0.5	<0.5 <0.5	<0.5 <0.5	<0.5 <0.5	<0.5	<0.5 <0.5	<0.5 <0.5	<0.5 <0.5	<0.8
nthracene		.5 2.5#8	32#9								0.5	<0.5	<0.5	<0.5	<0.5	2.2	<0.5	<0.5	<0.5	2
enz(a)anthracene	mg/kg 0.		1#7							<	0.5	<0.5	<0.5	0.9	<0.5	4.2	<0.5	1.9	<0.5	6.2
enzo(a) pyrene	mg/kg 0.		1.4								:0.5	<0.5	<0.5	1	<0.5	4.5	<0.5	2.5	<0.5	7.4
enzo(b+j)fluoranthene enzo(b+k)fluoranthene	mg/kg 0. mg/kg 0.										-	0.6	-	-	-		<0.5	- 4		<u> </u>
enzo(b)fluoranthene	mg/kg 0.										:0.5	-	<0.5	0.8	<0.5	3.7		-	<0.5	6.3
enzo(g,h,i)perylene	mg/kg 0.	.5 6.6 ^{#6}	13.2#7								:0.5	<0.5	<0.5	0.6	<0.5	2.9	<0.5	1.6	<0.5	5.2
enzo(k)fluoranthene	mg/kg 0.		15.2 ^{#7}								0.5	- O F	<0.5	0.8	<0.5	3.8	-	-	<0.5	5.8
nrysene benz(a,h)anthracene	mg/kg 0. mg/kg 0.		14#7								:0.5 :0.5	<0.5 <0.5	<0.5 <0.5	0.9 <0.5	<0.5 <0.5	0.7	<0.5 <0.5	1.8 <0.5	<0.5 <0.5	6.3 1.2
uoranthene	mg/kg 0.		180#9								0.5	0.5	<0.5	1.8	<0.5	8.3	<0.5	3.7	<0.5	11.8
uorene	mg/kg 0.	.5								<	:0.5	<0.5	<0.5	<0.5	<0.5	0.8	<0.5	<0.5	<0.5	<0.5
deno(1,2,3-c,d)pyrene		.5 0.38#6	0.76 ^{#7}	-#2	-#2		#2				0.5	<0.5	<0.5	<0.5	<0.5	2.5	<0.5	1.4	<0.5	4.3
aphthalene AHs (Sum of total)	mg/kg 0. mg/kg 0.		370	3 ^{#2}	3" ² 400	1900 ^{#3}	11000 ^{#3} 4000				:0.5 -	<0.5	<0.5 <0.5	<0.5 9.2	<0.5 <0.5	0.7 54.1	<0.5 <0.5	<0.5 22.2	<0.5 <0.5	<0.5 76 .1
nenanthrene	mg/kg 0.		12.4#7	555	100	000	1000				:0.5	<0.5	<0.5	0.6	<0.5	6.6	<0.5	1.7	<0.5	6.3
nenol	mg/kg 0.	.5 20#8	128 ^{#9}	3000	45000	40000	240000				-	<1	-	-	-	-	<1	<1	-	-
rene	mg/kg 0.										:0.5	0.6	<0.5	1.8	<0.5	7.9	<0.5	3.6	<0.5	12
enzo(a)pyrene TEQ calc (LOR) enzo(a)pyrene TEQ calc (Zero)	mg/kg 0. mg/kg 0.			3	4	3	40 40				.16	1.11	1.16	1.735 1.185	1.16	6.319 6.319	1.11	3.364 2.864	1.16	10.34 10.34
olics	99 +-	-											-						-	
nenols (Total Halogenated) nenols (Total Non Halogenated)	mg/kg 0. mg/kg 1	.03									-	<0.06 <1	-	-	-	-	<0.03 <1	<0.06 <1	-	-
hlorinated Biphenyls																				
ochlor 1016	mg/kg 0.										-	-	-	-	-	-	-	-	-	-
ochlor 1221 ochlor 1232	mg/kg 0. mg/kg 0.										-	-	-		-		-	-		-
ochlor 1242	mg/kg 0.										-	-	-	-	-	-	-	-	-	-
ochlor 1248	mg/kg 0.										_	-	-	-	-	_	-	-	-	-
ochlor 1254 ochlor 1260	mg/kg 0. mg/kg 0.										-	-	-		-	-	-	-		-
CBs (Sum of total)	mg/kg 0. mg/kg 0.		33#9	1	1	1	7				-	<0.5		-			<0.1	<0.5		
ents																				
ethyl Ethyl Ketone	mg/kg 0.		70#7								-	-	-	-	-	-	-	-	-	-
Methyl-2-pentanone etone	mg/kg 0. mg/kg 0.										-	-	-		-		-		<u>-</u>	-
yl chloride	mg/kg 0.										-	-		-				-	-	
arbon disulfide	mg/kg 0.											-	-	-	-	-	-	-	-	-
Petroleum Hydrocarbons (TPHs)		0 465	170					****				.50			<u> </u>					
0-C16 16-C34	mg/kg 50 mg/kg 10	0 120 00 300 ^{#1}	170 1700 ^{#1}	3300 ^{#3} 4500 ^{#3}	4200 ^{#3}	3800 ^{#3}	20000 ^{#3}	1000 2500*21	1000 2500 ^{#21}		-	<50 <100	-		-		<50 <100	<50 190		-
84-C40		00 300**	1700" 3300#1	4500" ³ 6300 ^{#3}	5800 ^{#3} 8100 ^{#3}	5300 ^{#3} 7400 ^{#3}	27000 ^{#3} 38000 ^{#3}	2500 ^{#21} 10000	3500 ^{#21} 10000		-	<100					<100	110		-
-NAPHTHALENE	mg/kg 50		5555	110#2	110#5	1400	55556		<u> </u>		-	-	-	-	-	-	-	-	-	-
5 - C9		0									<10	<10	-	-	-	-	<10	<10	-	-
0 - C14 5 - C28	mg/kg 50 mg/kg 10	0 00									<50	<50 <100	-	-	-	-	<50 <100	<50 100		-
5 - C28 9-C36		00									100	<100		-	-		<100	120		
C10 - C36 (Sum of total)	mg/kg 50	0									<50	<50	-	-	-	-	<50	220	-	-
0 - C40 (Sum of total)	mg/kg 50										-	<50	-	-	-	-	<50	300	-	-
10 - C40 (Sum of total) 3-C10 Stds Comments It for coarse soil. pour intrusion HSL for sand. ect contact HSL (CRC CARE Technical Report no. 10 It for fine soil. pour intrusion HSL for silt. ttario MoE Soil Standard (plants and invertebrates) for ttario MoE Soil Standard (plants and invertebrates) for ME SQC for residential/parkland land use. ME SQC for commercial/industrial land use. ritterion for cyanide (free). It for soil with aged contamination.	mg/kg 20	0		4400 ^{#3}	5600 ^{#3}	5100 ^{#3}	26000 ⁴³	700 ⁴²¹	700 ^{#21}		-	<50	-	-	•	-	<50 -	300		



Table R1 Summary of Analytical Results for Soil Samples – Human Health and Ecological Criteria (10 of 18)

								Sample Name BH14-0.5 LocCode BH14	BH15-0.1 BH15	BH15-0.4 BH15	BH16-0.1 BH16	BH16-0.6 BH16	BH17-0.1 BH17	BH17-0.5 BH17	BH18-0.1 BH18	BH18-0.5 BH18	BH19-0.1 BH19
								mple_Depth_Range 0.5 Monitoring_Round Soil Classifica SampleComments 23-Jun-11	23-Jun-11	23-Jun-11	23-Jun-11	0.6 n Soil Classification 23-Jun-11	23-Jun-11	23-Jun-11	0.1 Soil Classification 23-Jun-11	23-Jun-11	23-Jun-11
	(02) ECO-SQC (03) ECO-SQC (Residential/ Open (Commercial/	(Low Density	{04} HH-SQC B (High Density	{04} HH-SQC C (Recreational/	{04} HH-SQC D (Commercial/	{07} TPH Mgt Limit	{08} TPH Mgt Limit	Sample Date 20/06/2011 {26} SQC for Protection of	20/06/2011	20/06/2011	20/06/2011	20/06/2011	20/06/2011	20/06/2011	20/06/2011	20/06/2011	20/06/2011
Analyte	Space) Industrial) Units EQL	Residential)	Residential)	Open Space)	Industrial)	(Residential/ Parkland)	(Commercial/ Industrial)	Buildings and Structures									
CEC Mass of test sample	meq/100g 0.05 g							-	-	-	-	-	-	-	-	-	-
OCP Organochlorine pesticides EPAVic	mg/kg							-	_		<0.6	-	-	<0.6	-	-	-
Other organochlorine pesticides EPAVic Vic EPA IWRG 621 OCP (Total)*	mg/kg mg/kg 0.03							-	-	-	<0.39 <0.03	-	-	<0.39 <0.03	-	-	-
Vic EPA IWRG 621 Other OCP (Total)*	mg/kg 0.03							-	-		<0.03	-	-	<0.03	-		
Polycyclic Aromatic Hydrocarbons (PAHs) Polycylic aromatic hydrocarbons EPAVic	mg/kg							<8	<8	<8	3.75	<8	<8	<7	<8	20.1	<8
Phenols Phenols (non-halogenated) EPAVic	mg/kg							-	-	-	<24	-	-	<24	-	-	-
Phenols(halogenated) EPAVic SVOC	mg/kg							-	-	-	<0.45	-	-	<0.45	-	-	-
2-Cyclohexyl-4.6-dinitrophenol VOC	mg/kg 5							-	-	-	<5	-	-	<5	-	-	-
Vic EPA IWRG 621 CHC (Total)* Vic EPA IWRG 621 Other CHC (Total)*	mg/kg 0.5 mg/kg 0.5							-	-	-	-	-	-	-	-	-	-
Volatile Organic Compounds - U Sum of monocyclic aromatic hydrocarbons	mg/kg 0.2							-	-	_	<0.2	-	-	<0.2	-	-	-
Sum of other chlorinated hydrocarbons Sum of volatile chlorinated hydrocarbons	mg/kg 0.01 mg/kg 0.01							-	-	-	<0.01 <0.01	-	-	<0.01 <0.01	-	-	-
Asbestos FA- Comment	Comment							_	-		-	-	-	-	-	-	-
ACM - Comment Asbestos fibres	Comment Comment							-	-	-	-	-	- -	-	- -	-	-
Asbestos from ACM in Soil Asbestos from FA & AF in Soil	%w/w %w/w								-	-	-	-	-	-	-	-	-
AF - Comment	Comment							-	-	-	-	-	-	-	-	-	-
Organic Fibres - Comment Mass ACM	Comment g								-	-	-	-	-	-	-	-	-
Mass AF Mass Asbestos in ACM	g g							-						-			<u>-</u>
Mass Asbestos in AF Mass Asbestos in FA	g g							-	-	-	-	-	-	-	-	-	-
Mass Asbestos in FA & AF Mass FA	g g							-	-	-	-	-	-	-	-	-	-
Respirable Fibres - Comment Synthetic Fibres - Comment	Comment Comment								-	-	-	-	-	-	-	-	-
BTEX Benzene	mg/kg 0.1 50 ^{#1} 75 ^{#1}	0.5 ^{#2}	0.5 ^{#2}	120#3	3#2			-	-	_	<0.2	-	_	<0.2		_	
Ethylbenzene Toluene	mg/kg 0.1 70 ^{#1} 165 ^{#1} mg/kg 0.1 85 ^{#1} 135 ^{#1}	55 ^{#2} 160 ^{#2}	55 ^{#2} 160 ^{#2}	5300 ^{#3} 18000 ^{#3}	27000 ^{#3} 99000 ^{#3}			-	-	-	<0.5 <0.5	-	-	<0.5 <0.5	-	-	-
Xylene (m & p) Xylene (o)	mg/kg 0.2 mg/kg 0.1	100	100	10000	30000			-	-	-	<0.5 <0.5	-	-	<0.5 <0.5	-	-	-
Xylene Total C6-C10 less BTEX (F1)	mg/kg 0.3 45 ^{#4} 95 ^{#4} mg/kg 20 180 215	40 ^{#2} 40 ^{#5}	40 ^{#2} 40 ^{#3}	15000#3	230 ^{#2}			-	-	-	<0.5	-	-	<0.5	-	-	-
Chlorinated Hydrocarbons Chlorinated hydrocarbons EPAVic		40	40		230			-			<0.68		-	<0.68	-		
Other chlorinated hydrocarbons EPAVic	mg/kg mg/kg							-	-	-	<0.64	-	-	<0.64	-	-	-
1,1,1,2-tetrachloroethane 1,1,1-trichloroethane	mg/kg 0.01 mg/kg 0.01 17.6 ^{#6} 35.2 ^{#7}							-	-	-	<0.01 <0.01	-	-	<0.01 <0.01	-	-	-
1,1,2,2-tetrachloroethane 1,1,2-trichloroethane	mg/kg 0.02 mg/kg 0.04 80 ^{#6} 160 ^{#7}								-		<0.02 <0.04	-	-	<0.02 <0.04	-	-	-
1,1-dichloroethane 1,1-dichloroethene	mg/kg 0.5 $8.4^{\#6}$ $16.8^{\#7}$ mg/kg 0.01 $50^{\#6}$ $100^{\#7}$							-	-	-	<0.01	-	-	<0.01	-	-	-
1,2,3-trichloropropane 1,2-dichloroethane	mg/kg 0.5 mg/kg 0.02 48 ^{#6} 96 ^{#7}							-	-	-	- <0.02	-	-	<0.02	-	-	-
1,2-dichloropropane 1,3-dichloropropane	mg/kg 0.5 25 ^{#6} 50 ^{#7} mg/kg 0.5 25 ^{#6} 50 ^{#7}							-	-	-	-	-	-	-	-	-	-
Bromochloromethane Bromodichloromethane	mg/kg 0.5 mg/kg 0.5								-	-	-	-	-	-	-	-	-
Bromoform Carbon tetrachloride	mg/kg 0.5 mg/kg 0.01 5.8 ^{#6} 11.6 ^{#7}							-	-	-	- <0.01	-	-	<0.01	-	-	
Chlorodibromomethane Chloroethane	mg/kg 0.5 mg/kg 0.5								-	-	-	-	-	-	-	-	-
Chloroform Chloromethane	mg/kg 0.02 34 ^{#6} 68 ^{#7}							-	-		<0.02	-		<0.02		-	-
cis-1,2-dichloroethene	mg/kg 0.01							-	-		<0.01	-	-	<0.01	-	-	-
Cis-1,3-dichloropropene Dibromomethane	mg/kg 0.5 mg/kg 0.5							-	-	-	-	-		-	-	-	-
Dichloromethane Hexachlorobutadiene	mg/kg 0.4 0.78 ^{#6} 1.56 ^{#7} mg/kg 0.02							- -	-	-	<0.4	-	-	<0.4	-	-	-
Trichloroethene Tetrachloroethene	mg/kg 0.02 100 ^{#6} 200 ^{#7} mg/kg 0.02 3.8 ^{#8} 34 ^{#9}							-	-		<0.02 <0.02	-	-	<0.02 <0.02	-	-	
trans-1,2-dichloroethene trans-1,3-dichloropropene	mg/kg 0.02 mg/kg 0.5							-		-	<0.02 -	-		<0.02 -			-
Vinyl chloride Halogenated Benzenes	mg/kg 0.02 3.4 ^{#6} 6.8 ^{#7}							-	-	-	<0.02	-	-	<0.02	-	-	-
1,2,4-trichlorobenzene 1,2-dichlorobenzene	mg/kg 0.01 13 ^{#6} 30 ^{#7} mg/kg 0.02 3.4 ^{#6} 6.8 ^{#7}								-	-	<0.01 <0.02	-	-	<0.01 <0.02	-	-	-
1,3-dichlorobenzene 1,4-dichlorobenzene	mg/kg 0.5 4.8 ^{#6} 9.6 ^{#7} mg/kg 0.02 3.6 ^{#6} 7.2 ^{#7}							-	-	-	<0.02		-	<0.02	-	-	-
4-chlorotoluene Bromobenzene	mg/kg 0.5 mg/kg 0.5								-	-	-	-	-	-	-	-	-
Chlorobenzene	mg/kg 0.02 6 ^{#6} 12 ^{#7}							- -	-	-	<0.02	-	-	<0.02	-	-	- -



Table R1 Summary of Analytical Results for Soil Samples – Human Health and Ecological Criteria (11 of 18)

										Sample Name BH14-0.5 LocCode BH14	BH15-0.1 BH15	BH15-0.4 BH15	BH16-0.1 BH16	BH16-0.6 BH16	BH17-0.1 BH17	BH17-0.5 BH17	BH18-0.1 BH18	BH18-0.5 BH18	BH19-0.1 BH19
									Sa	mple_Depth_Range 0.5 Monitoring_Round Soil Classificati SampleComments 23-Jun-11	0.1 Soil Classificatio 23-Jun-11 20/06/2011	0.4 on Soil Classification 23-Jun-11 20/06/2011	0.1 Soil Classification 23-Jun-11 20/06/2011	0.6 Soil Classification 23-Jun-11 20/06/2011	0.1 Soil Classification 23-Jun-11 20/06/2011	0.5 Soil Classification 23-Jun-11 20/06/2011	0.1 Soil Classification 23-Jun-11 20/06/2011	0.5 Soil Classification 23-Jun-11 20/06/2011	0.1 Soil Classification 23-Jun-11 20/06/2011
			(02) ECO-SQC Residential/ Open Space)	{03} ECO-SQC (Commercial/ Industrial)	{04} HH-SQC A (Low Density Residential)	{04} HH-SQC B (High Density Residential)	{04} HH-SQC C (Recreational/ Open Space)	{04} HH-SQC D (Commercial/ Industrial)	\[\begin{align*} \{07\} \text{TPH Mgt} & \{08\} \text{TPH Mgt} \\ \text{Limit} & \text{Limit} \\ \{\text{(Commercial/}} & \{\text{(Commercial/}} \end{align*} \]	Sample Date 20/06/2011 {26} SQC for Protection of Buildings and	20/06/2011	20/06/2011	20/06/2011	20/06/2011	20/06/2011	20/06/2011	20/06/2011	20/06/2011	20/06/2011
Analyte	Units	EQL							<u>Parkland)</u> <u>Industrial)</u>	Structures									
Hexachlorobenzene	mg/kg	0.03	100#6	200#7	10	15	10	80		-	-	-	<0.03	-	-	<0.03	-	-	-
Halogenated Hydrocarbons 1,2-dibromoethane	mg/kg	0.5								-	-	-		-	-	-	-	-	-
Bromomethane	mg/kg	0.5								-	-	-	-	-	-	-	-	-	-
Dichlorodifluoromethane lodomethane	mg/kg mg/kg	0.5	40#6	80#7						-		-	-	-			-		-
Trichlorofluoromethane	mg/kg	0.5	16 ^{#6}	32#7						-	-	-	-	-	-	-	-	-	-
Halogenated Phenols 2,3,5,6-Tetrachlorophenol	mg/kg	0.03											<0.03			<0.03			
2,4,5-trichlorophenol	mg/kg	0.05	4.4#6	10#7						-	-	-	<0.05	-	-	<0.05	-	-	-
2,4,6-trichlorophenol 2,4-dichlorophenol	mg/kg mg/kg	0.05	4.4 ^{#6} 1.68 ^{#6}	10 ^{#7}						-			<0.05 <0.03	-	-	<0.05 <0.03	-		
2,6-dichlorophenol	mg/kg	0.03	1.68**	3.36#7									<0.03			<0.03	-		
2.3.4.5 & 2.3.4.6-Tetrachlorophenol	mg/kg	0.05	#c	#7						-	-	-	<0.05	-	-	<0.05	-	-	-
2-chlorophenol Pentachlorophenol	mg/kg mg/kg	0.03	1.56 ^{#6} 11 ^{#8}	3.12 ^{#7} 28 ^{#9}	100	130	120	660		-	-	-	<0.03 <0.2	-	-	<0.03 <0.2	-	-	-
tetrachlorophenols	mg/kg	10		-						-	-	-	-	-	-	-	-	-	-
Herbicides Dinoseb	mg/kg	5								-	-	-	<5	-	-	<5		-	-
Inorganics																			
% Moisture Cyanide Total	% mg/kg	1			250#10	300#10	240 ^{#10}	1500 ^{#10}		-			- <1	-	<u>-</u>	<u>-</u> 1	-	-	-
Fluoride	mg/kg	40			230	300	240	1300		-	-	-	180	-	-	160	-	-	-
Moisture Content (dried @ 103°C) pH (aqueous extract)	% pH_Units	1 0.1								13.8	6.3	16.5	6.1	16.8	6.5	17	5.2	10.9	7
Lead	pn_onits	0.1								<u> </u>			<u> </u>				-	<u> </u>	
Lead	mg/kg	5	1100#11	1800#11	300	1200	600	1500		15	<5	15	7	11	<5	41	<5	552	12
MAH Monocylic aromatic hydrocarbons EPAVic	mg/kg									-		_	<2.7		_	<2.7		-	-
1,2,4-trimethylbenzene	mg/kg	0.5								-	-	-	-	-	-	-	-	-	-
Total MAH 1,3,5-trimethylbenzene	mg/kg mg/kg	0.5								-		-					-		-
Isopropylbenzene	mg/kg	0.5								-	-	-	-	-	-	-	-	-	-
Styrene Metals	mg/kg	0.5	17.2#6	34.4#7						-	-	-	<0.5	-	-	<0.5	-	-	-
Arsenic	mg/kg	2	100#11	160#11	100	500	300	3000		10	<5	<5	<5	13	<5	6	<5	14	<5
Barium Beryllium	mg/kg mg/kg	10	750 ^{#6}	1500#7	60	90	90	500		-			-	-		-	-	-	-
Cadmium	mg/kg	0.4	10#8	22#9	20	150	90	900		<1	<1	<1	<1	<1	<1	<1	<1	<1	<1
Chromium (hexavalent) Chromium (III+VI)	mg/kg	0.5	0.4#8	1.4#9	100	500	300	3600		<0.5	<0.5	<0.5	<0.5	<0.5	<0.5	<0.5	<0.5 -	<0.5	<0.5
Cobalt	mg/kg mg/kg	2	510 ^{#12} 40 ^{#6}	840 ^{#12} 80 ^{#7}	100 ^{#13}	500 ^{#13} 600	300 ^{#13} 300	3600 ^{#13} 4000		-		<u> </u>	-	<u> </u>	-	-	<u> </u>		-
Copper	mg/kg	5	210#14	300#14	6000	30000	17000	240000		<5	26	<5	29	<5	25	7	28	59	24
Manganese Mercury	mg/kg mg/kg	5 0.1	220 ^{#15} 12 ^{#16}	220 ^{#15} 50 ^{#17}	3800 40 ^{#18}	14000 120 ^{#18}	19000 80 ^{#18}	60000 730 ^{#18}		<0.1	<0.1	0.1	- <0.1	<0.1	<0.1	0.1	- <0.1	0.6	<0.1
Molybdenum	mg/kg	2	40#6	40#7						<2	<2	<2	<2	<2	<2	<2	<2	<2	<2
Nickel Selenium	mg/kg mg/kg	2	200#19	330 ^{#19} 2.9 ^{#9}	400 200	1200 1400	1200 700	6000 10000		9 <5	94 <5	7 <5	91 <5	8 <5	68 <5	9 <5	81 <5	26 <5	68 <5
Silver	mg/kg	0.2	20#6	40 ^{#7}						<2	<2	<2	<2	<2	<2	<2	<2	<2	<2
Tin Vanadium	mg/kg mg/kg	5	130#8	130#9						<5 -	<5 -	<5 -	<5 -	<5 -	<5 -	<5 -	<5 -	11	<5 -
Zinc	mg/kg	5	520 ^{#20}	770 ^{#20}	7400	60000	30000	400000		23	50	12	54	8	41	21	40	631	44
Organochlorine Pesticides 4,4-DDE	mg/kg	0.05											<0.05	-		<0.05			
a-BHC	mg/kg	0.03								-	-	-	< 0.03	-	-	<0.03	-	-	-
Aldrin Aldrin + Dieldrin	mg/kg mg/kg	0.03	0.044#6	0.088#7	6	10	10	45					<0.03 <0.03			<0.03 <0.03			
b-BHC	mg/kg mg/kg	0.03			U					-	-	<u> </u>	< 0.03	-	-	<0.03	-		-
Chlordane	mg/kg	0.03	1.08#6	2.16#7	50	90	70	530		-	-	-	<0.03	-	-	<0.03	-	-	-
Chlordane (cis) Chlordane (trans)	mg/kg mg/kg	0.03								-			<0.03 <0.03	-	-	<0.03 <0.03	-		-
d-BHC	mg/kg	0.03	#^	114						-	-	-	<0.03	-	-	<0.03	-	-	-
DDD DDT	mg/kg mg/kg	0.05	6.8 ^{#6}	13.6 ^{#7} 640						-	-		<0.05 <0.05	-		<0.05 <0.05	-		-
DDT+DDE+DDD	mg/kg	0.05			240	600	400	3600		-	-	-	<0.05	-	-	<0.05	-	-	=
Dieldrin Endosulfan	mg/kg mg/kg	0.03	0.044 ^{#6} 0.15 ^{#6}	0.088 ^{#7}	270	400	340	2000		-			<0.03	-	-	<0.03	-	-	-
Endosulfan I	mg/kg	0.05	0.10	0.3						-	-	-	-	-	-	=	-	-	-
Endosulfan II Endosulfan sulphate	mg/kg mg/kg	0.03	·								-	-	<0.03 <0.03	-	-	<0.03 <0.03	-	-	-
Endosulari supriate	mg/kg	0.03	0.019#6	0.038#7	10	20	20	100				<u> </u>	< 0.03			<0.03			
Endrin aldehyde	mg/kg	0.03								-	-	-	<0.03	-	-	<0.03	-	-	-
Endrin ketone g-BHC (Lindane)	mg/kg mg/kg	0.05	5.9#6	12 ^{#7}						-	<u>-</u>		<0.03		-	<0.03	-	-	-
				· 															
Heptachlor	mg/kg	0.03	0.2#6	0.4*7	6	10	10	50		-	-	-	<0.03	-	-	<0.03	-	-	-
		0.03 0.03 0.03	0.2#6	0.4#7	300	500	400	2500			- - -	-	<0.03 <0.03 <0.03		- - -	<0.03 <0.03 <0.03	- - -	- - -	- - -



Summary of Analytical Results for Soil Samples – Human Health and Ecological Criteria (12 of 18) Table R1

											LocCode BH14 pple_Depth_Range 0.5 Monitoring_Round Soil Classification SampleComments 23-Jun-11 Sample Date 20/06/2011	BH15 0.1 on Soil Classification 23-Jun-11 20/06/2011	BH15 0.4 Soil Classification 23-Jun-11 20/06/2011	BH16 0.1 Soil Classification 23-Jun-11 20/06/2011	BH16 0.6 Soil Classification 23-Jun-11 20/06/2011	BH17 0.1 Soil Classification 23-Jun-11 20/06/2011	BH17 0.5 Soil Classification 23-Jun-11 20/06/2011	BH18 0.1 Soil Classification 23-Jun-11 20/06/2011	BH18 0.5 Soil Classification 23-Jun-11 20/06/2011	BH19 0.1 Soil Classifica 23-Jun-11 20/06/2011
			{02} ECO-SQC (Residential/ Open Space)	(03) ECO-SQC (Commercial/ Industrial)	(04) HH-SQC A (Low Density Residential)	(04) HH-SQC B (High Density Residential)	{04} HH-SQC C (Recreational/ Open Space)	(04) HH-SQC D (Commercial/ Industrial)	{07} TPH Mgt Limit (Residential/	{08} TPH Mgt Limit (Commercial/	{26} SQC for Protection of Buildings and									
llyte	Units	EQL	ориссу	madulaly	rtooldoritaly	reordonialy	opon opassy	madoulary	Parkland)	Industrial)	Structures									
1/Phenols																				
2,4-dimethylphenol	mg/kg	0.5									-	-	-	<1	-	-	<1	-	-	-
2,4-dinitrophenol	mg/kg	5									-	-	-	<5	-	-	<5	-	-	-
2-methylphenol	mg/kg	0.2									-	-	-	<1	-	-	<1	-	-	-
-nitrophenol -&4-methylphenol	mg/kg mg/kg	0.5									-			<1 <1		-	<1 <1			-
,6-Dinitro-2-methylphenol	mg/kg	5											-	<5		-	<5	-	-	-
-chloro-3-methylphenol	mg/kg	0.03									-	-	-	<0.03	-	-	< 0.03	-	-	-
-nitrophenol	mg/kg	5									-	-	-	<5	=	-	<5	-	-	-
cenaphthene	mg/kg	0.5									<0.5 <0.5	<0.5 <0.5	<0.5 <0.5	<0.5	<0.5 <0.5	<0.5 <0.5	<0.5	<0.5 <0.5	<0.5 <0.5	<0
Acenaphthylene Anthracene	mg/kg mg/kg	0.5	2.5#8	32#9							<0.5	<0.5	<0.5	<0.5 <0.5	<0.5	<0.5	<0.5 <0.5	<0.5	<0.5	<0
enz(a)anthracene	mg/kg	0.5	0.5#6	1 ^{#7}							<0.5	<0.5	<0.5	<0.5	<0.5	<0.5	<0.5	<0.5	1.6	<0
enzo(a) pyrene	mg/kg	0.5	0.7	1.4							<0.5	<0.5	<0.5	<0.5	<0.5	<0.5	<0.5	<0.5	1.9	<0
enzo(b+j)fluoranthene	mg/kg	0.5									-	-	-	-	-	-	-	-	-	-
lenzo(b+k)fluoranthene lenzo(b)fluoranthene	mg/kg	0.5									<0.5	<0.5	<0.5	<0.5	<0.5	<0.5	<0.5	<0.5	1.4	<0
lenzo(g,h,i)perylene	mg/kg mg/kg	0.5	6.6#6	13.2#7							<0.5	<0.5	<0.5	<0.5	<0.5	<0.5	<0.5	<0.5	1.6	<0
enzo(k)fluoranthene	mg/kg	0.5	7.6 ^{#6}	15.2 ^{#7}							<0.5	<0.5	<0.5	-	<0.5	<0.5	-	<0.5	1.8	<0
Chrysene	mg/kg	0.5	7 ^{#6}	14#7							<0.5	<0.5	<0.5	<0.5	<0.5	<0.5	<0.5	<0.5	1.7	<0
Dibenz(a,h)anthracene	mg/kg	0.5	40	-							<0.5	<0.5	<0.5	<0.5	<0.5	<0.5	<0.5	<0.5	<0.5	<0
luoranthene luorene	mg/kg	0.5	50 ^{#8}	180#9							<0.5 <0.5	<0.5 <0.5	<0.5 <0.5	0.5 <0.5	<0.5 <0.5	<0.5 <0.5	<0.5 <0.5	<0.5 <0.5	3 <0.5	<0
ndeno(1,2,3-c,d)pyrene	mg/kg mg/kg	0.5	0.38#6	0.76**							<0.5	<0.5	<0.5	<0.5	<0.5	<0.5	<0.5	<0.5	1.3	<0
laphthalene	mg/kg	0.5	170	370	3#2	3#2	1900#3	11000#3			<0.5	<0.5	<0.5	<0.5	<0.5	<0.5	<0.5	<0.5	<0.5	<0
AHs (Sum of total)	mg/kg	0.5			300	400	300	4000			<0.5	<0.5	<0.5	0.5	<0.5	<0.5	<0.5	<0.5	18.6	<0
Phenanthrene	mg/kg	0.5	6.2 ^{#6}	12.4 ^{#7}	2000	45000	40000	0.40000			<0.5	<0.5	<0.5	<0.5	<0.5	<0.5	<0.5	<0.5	1.2	<0.
Phenol Pyrene	mg/kg mg/kg	0.5	20 ^{#8}	128 ^{#9}	3000	45000	40000	240000			<0.5	<0.5	<0.5	<1 <0.5	<0.5	<0.5	<0.5	<0.5	3.1	<0.
Benzo(a)pyrene TEQ calc (LOR)	mg/kg	0.5			3	4	3	40			1.16	1.16	1.16	1.11	1.16	1.16	1.11	1.16	2.903	1.1
Benzo(a)pyrene TEQ calc (Zero)	mg/kg	0.5			3	4	3	40			0	0	0	0	0	0	0	0	2.403	0
henols (Total Halogenated)	mg/kg										-	-	-	<0.03	-	-	<0.03	-	-	-
henols (Total Non Halogenated) chlorinated Biphenyls	mg/kg	1									-	-	-	<1	-	-	<1	-	-	-
rochlor 1016	mg/kg	0.1									-	-	_	-	-	-	-	_	-	-
rochlor 1221	mg/kg	0.1									-	-	-	-	-	-	-	-	-	-
rochlor 1232	mg/kg	0.1									=	-	-	-	-	-	-	-	-	-
Arochlor 1242	mg/kg	0.1									-	-	-	-	-	-	-	-	-	-
Arochlor 1248 Arochlor 1254	mg/kg mg/kg	0.1										<u> </u>	-			-				-
Arochlor 1260	mg/kg	0.1																		
PCBs (Sum of total)	mg/kg	0.1	1.3 ^{#8}	33#9	1	1	1	7			-	-	-	<0.1	-	-	<0.1	-	-	-
ents																				
Methyl Ethyl Ketone	mg/kg	0.5	35#6	70#7							-	-	-	-	-	-	-	-	-	-
-Methyl-2-pentanone cetone	mg/kg mg/kg	0.5									-	-	-		-	-	-	-		
Ilyl chloride	mg/kg	0.5									<u> </u>				-			-		
Carbon disulfide	mg/kg	0.5									-	-	-	-	-	-	-	-	-	-
l Petroleum Hydrocarbons (TPHs)																				
:10-C16 :16-C34	mg/kg	50	120	170	3300#3	4200#3	3800#3	20000#3	1000 2000	1000	-	-	-	<50	-	-	<50	-	-	-
:16-C34 :34-C40	mg/kg mg/kg	100	300 ^{#1} 2800 ^{#1}	1700 ^{#1} 3300 ^{#1}	4500 ^{#3} 6300 ^{#3}	5800 ^{#3} 8100 ^{#3}	5300 ^{#3} 7400 ^{#3}	27000 ^{#3} 38000 ^{#3}	2500 ^{#21} 10000	3500 ^{#21} 10000	-		-	<100 <100	-	-	<100 <100			-
72-NAPHTHALENE	mg/kg	50	2000	3300	110#2	110#5	7400	36000	1000	10000			-	-			-	-		
C6 - C9	mg/kg	10									-	-	-	<10	-	-	<10	-	-	-
10 - C14	mg/kg	50									-	-	-	<50	-	-	<50	-	-	-
15 - C28 29-C36	mg/kg	100 100									-		-	<100 <100	-	-	<100 <100	-	-	-
-C10 - C36 (Sum of total)	mg/kg mg/kg	50									-		-	<100 <50		-	<100 <50	-	-	
C10 - C40 (Sum of total)	mg/kg	50									-	-	-	<50	-	-	<50	-	-	-
	mg/kg	20			4400#3	5600 ^{#3}	5100 ^{#3}	26000 ^{#3}	700 ^{#21}	700 ^{#21}	-	-	-	-	-	-	-	-	-	-



Table R1 Summary of Analytical Results for Soil Samples – Human Health and Ecological Criteria (13 of 18)

										Sample Name BH19-0.5 LocCode BH19 nple_Depth_Range 0.5 Monitoring_Round Soil Classification SampleComments 23-Jun-11 Sample Date 2006/2011			BH3-0.05 BH3 0.05 e Due Dilligence 29/03/2011					BH5-0.65 BH5 0.65 e Due Dilligence 29/03/2011			
		{02} ECO-SQC (Residential/ Oper Space)		(04) HH-SQC A (Low Density Residential)	(04) HH-SQC B (High Density Residential)	{04} HH-SQC C (Recreational/ Open Space)	{04} HH-SQC D (Commercial/ Industrial)	{07} TPH Mgt Limit (Residential/	{08} TPH Mgt Limit (Commercial/	{26} SQC for Protection of Buildings and	20/00/2011	20/00/2011	25/05/2011	20/00/2011	20/00/2011	20/00/2011	20/00/2011	200002011	20/00/2011	20/00/2011	20/00/2011
Analyte	Units EQ	QL						Parkland)	Industrial)	Structures											
CEC	meq/100g 0.0	05								-	-	-	-	-	-	-	-	-	-	-	-
Mass of test sample OCP	g									-	-	-	-	-	-	-	-	-	-	-	-
Organochlorine pesticides EPAVic	mg/kg									-	-	<1.2	-	-	-	<1.2	<1.2	-	-	<30	-
Other organochlorine pesticides EPAVic Vic EPA IWRG 621 OCP (Total)*	mg/kg mg/kg 0.0	03								-	-	<0.8	-	-		<0.8	<0.8	-	-	<20 -	
Vic EPA IWRG 621 Other OCP (Total)*	mg/kg 0.0	03								-	-	-	-	-	-	-	-	-	-	-	-
Polycyclic Aromatic Hydrocarbons (PAHs) Polycylic aromatic hydrocarbons EPAVic	mg/kg									<8	15.1	<8	8.35	<8	30.85	<8	<8	<8	26.7	19.65	32.45
Phenols Phenols (non-halogenated) EPAVic	ma/ka									-	-	<2	-	_		<2	<2	-		<2	
Phenols(halogenated) EPAVic	mg/kg mg/kg										-	<5	-	-	-	<5	<5	-	-	<5	<u>-</u>
SVOC 2-Cyclohexyl-4.6-dinitrophenol	mg/kg 5											_		_	_	-	_	_	_	_	
VOC																					
Vic EPA IWRG 621 CHC (Total)* Vic EPA IWRG 621 Other CHC (Total)*	mg/kg 0.5 mg/kg 0.5									<u>-</u>	-	-	-	-	-	-	-	-	-	-	-
Volatile Organic Compounds - U																					
Sum of monocyclic aromatic hydrocarbons Sum of other chlorinated hydrocarbons	mg/kg 0.2 mg/kg 0.0										-	-	-	-	-	-	-	-	-	-	<u>-</u> -
Sum of volatile chlorinated hydrocarbons	mg/kg 0.0									-	-	-	-	-	-	-	-	-	-	-	-
Asbestos FA- Comment	Comment									-	-	-	-	-	-	-	-	-	-	-	-
ACM - Comment Asbestos fibres	Comment Comment									-	-	-	-	-	-	-	-	-	-	-	-
Asbestos from ACM in Soil	%w/w										-	-	-	-	-	-	-	-	-	-	-
Asbestos from FA & AF in Soil AF - Comment	%w/w Comment								·	-	-	-	-	-	-	-	-	-	-	-	-
Organic Fibres - Comment	Comment									-	-	-	-	-	-	-	-	-	-	-	-
Mass ACM Mass AF	g g									-	-	-	-	-	-	-	-	-	-	-	<u>-</u>
Mass Asbestos in ACM	g									-	-	-	-	-	-	-	-	-	-	-	-
Mass Asbestos in AF Mass Asbestos in FA	g g									<u> </u>	-	-	-	-	-	-	-	-	-	-	-
Mass Asbestos in FA & AF	g									-	-	-	-	-	-	-	-	-	-	-	-
Mass FA Respirable Fibres - Comment	g Comment									<u>-</u>	-	-	-	-		-	-	-	-	-	
Synthetic Fibres - Comment	Comment									-	-	-	-	-	-	-	-	-	-	-	-
BETEX Benzene	mg/kg 0.1	1 50#1	75 ^{#1}	0.5#2	0.5 ^{#2}	120#3	3 ^{#2}				<0.2	<0.2	<0.2	<0.2	<0.2	<0.2	<0.2	<0.2	<0.2	<0.2	<0.2
Ethylbenzene Toluene	mg/kg 0.1 mg/kg 0.1		165#1	55 ^{#2}	55 ^{#2}	5300 ^{#3}	27000#3			-	<0.5 <0.5	<0.5 <0.5	<0.5 <0.5	<0.5 <0.5	<0.5 <0.5	<0.5 <0.5	<0.5 <0.5	<0.5 <0.5	<0.5 <0.5	<0.5 <0.5	<0.5 <0.5
Xylene (m & p)	mg/kg 0.1		135#1	160#2	160#2	18000#3	99000#3			-	<0.5	<0.5	<0.5	<0.5	<0.5	<0.5	<0.5	<0.5	<0.5	<0.5	<0.5
Xylene (o) Xylene Total	mg/kg 0.1 mg/kg 0.3		95#4	40#2	40#2	15000#3	230 ^{#2}				<0.5	<0.5	<0.5	<0.5	<0.5	<0.5	<0.5	<0.5	<0.5	<0.5	<0.5
C6-C10 less BTEX (F1)	mg/kg 20		215	40#5	40#3	15000	250 ^{#5}			-	-	-	-	-	-	-	-	-	-	-	-
Chlorinated Hydrocarbons Chlorinated hydrocarbons EPAVic	mg/kg									-		-			-			-		-	-
Other chlorinated hydrocarbons EPAVic 1.1.1.2-tetrachloroethane	mg/kg									-	-	-	-	-	-	-	-	-	-	-	-
1,1,1,∠-tetracnioroetnane 1,1,1-trichloroethane	mg/kg 0.0 mg/kg 0.0		35.2#7							-		-			-	-	-		-		
1,1,2,2-tetrachloroethane 1,1,2-trichloroethane	mg/kg 0.0 mg/kg 0.0									-	-	-	-	=	-	-	-	-	-	-	-
1,1-dichloroethane	mg/kg 0.5	5 8.4 ^{#6}	160 ^{#7} 16.8 ^{#7}								-	-		-		-	-		-	-	-
1,1-dichloroethene 1,2,3-trichloropropane	mg/kg 0.0 mg/kg 0.5		100 ^{#7}							-	-	-	-	-	-	-	-	-	-	-	-
1,2-dichloroethane	mg/kg 0.0	02 48#6	96#7							-	-	-	-	-	-	-	-	-	-	-	
1,2-dichloropropane 1,3-dichloropropane	mg/kg 0.5 mg/kg 0.5		50 ^{#7}							-	-	-	-	-	-	-	-	-	-	-	-
Bromochloromethane	mg/kg 0.5	5								-	-	-	-	-	-	-	-	-	-	-	-
Bromodichloromethane Bromoform	mg/kg 0.5 mg/kg 0.5									-	-	-	-	-	-	-	-	-	-	-	
Carbon tetrachloride	mg/kg 0.0)1 5.8 ^{#6}	11.6 ^{#7}							-	-	-	-	-	-	-	-	-	-	-	-
Chlorodibromomethane Chloroethane	mg/kg 0.5 mg/kg 0.5									- -	-	-	-	-	-	-	-	-	-	-	-
Chloroform Chloromethane	mg/kg 0.0 mg/kg 0.5		68 ^{#7}							-	-	-	-	-	-	-	-	-	-	-	-
cis-1,2-dichloroethene	mg/kg 0.0	01								-	-	-	-	-	-	-	-	-	-	-	
cis-1,3-dichloropropene Dibromomethane	mg/kg 0.5 mg/kg 0.5									-	-	-	-	-	-	-	-	-	-	-	-
Dichloromethane	mg/kg 0.4	4 0.78 ^{#6}	1.56 ^{#7}								-	-	-	-	-	-	-	-	-	-	-
Hexachlorobutadiene Trichloroethene	mg/kg 0.0 mg/kg 0.0		200#7								-	-	-	-	-	-	-	-	-	-	
Tetrachloroethene	mg/kg 0.0	02 3.8#8	34 ^{#9}							-	-	-	-	-	-	÷	-	-	-	-	-
trans-1,2-dichloroethene trans-1,3-dichloropropene	mg/kg 0.0 mg/kg 0.5											-	-			-	-		-	-	<u>-</u>
Vinyl chloride	mg/kg 0.0		6.8#7							-	-	-	-	-	-	-	-	-	-	-	-
Halogenated Benzenes 1,2,4-trichlorobenzene	mg/kg 0.0	01 13#6	30#7							-	-	-	-	-	-	-	-	-	-	-	
1,2-dichlorobenzene	mg/kg 0.0	02 3.4 ^{#6}	6.8#7							-	-	-	-	-	-	-	-	-	-	-	-
1,3-dichlorobenzene 1,4-dichlorobenzene	mg/kg 0.5 mg/kg 0.0		9.6 ^{#7} 7.2 ^{#7}							-	-	-	-	-	-	-	-	-	-	-	-
4-chlorotoluene Bromobenzene	mg/kg 0.5 mg/kg 0.5	5								-	-	-	-	-	-	-	-	-	-	-	-
Chlorobenzene	mg/kg 0.5		12#7							-	-	-	-	-	-	-	-	-	-	-	-
			-										-					-			



Table R1 Summary of Analytical Results for Soil Samples – Human Health and Ecological Criteria (14 of 18)

										Sample Name BH19-0.5 LocCode BH19 mple_Depth_Range 0.5 Monitoring_Round Soil Classification SampleComments 23-Jun-11											
				(03) ECO-SQC	{04} HH-SQC A	{04} HH-SQC B	{04} HH-SQC C	{04} HH-SQC D	{07} TPH Mgt {08} TPH Mgt	Sample Date 20/06/2011 {26} SQC for	29/03/2011	29/03/2011	29/03/2011	29/03/2011	29/03/2011	29/03/2011	29/03/2011	29/03/2011	29/03/2011	29/03/2011	29/03/2011
			idential/ Open Space)	(Commercial/ Industrial)	(Low Density Residential)	(High Density Residential)	(Recreational/ Open Space)	(Commercial/ Industrial)	Limit Limit (Residential/ (Commercial/	Protection of Buildings and Structures											
Analyte	Units	EQL							Parkland) Industrial)	0											
Hexachlorobenzene Halogenated Hydrocarbons	mg/kg	0.03	100#6	200#7	10	15	10	80		-	-	<0.05	-	-	-	<0.05	<0.05	-	-	<1.25	-
1,2-dibromoethane	mg/kg	0.5								-	-	-	-	-	-	-	-	-	-	-	-
Bromomethane Dichlorodifluoromethane		0.5	10#6	80#7						-	-	-	-	-	-	-	-	-	-	-	-
Iodomethane		0.5	40#6	80**						<u> </u>	-	-	-		-	-	-	-	-	-	-
Trichlorofluoromethane	mg/kg	0.5	16 ^{#6}	32#7						-	-	-	-	-	-	-	-	-	-	-	-
Halogenated Phenols 2,3,5,6-Tetrachlorophenol	mg/kg	0.03								-		-	-	-	-	-	-		-	-	_
2,4,5-trichlorophenol	mg/kg		4.4#6	10#7						-	-	<0.5	-	-	-	<0.5	<0.5	-	-	<0.5	-
2,4,6-trichlorophenol 2,4-dichlorophenol			4.4 ^{#6} 1.68 ^{#6}	10 ^{#7} 3.36 ^{#7}						<u> </u>	-	<0.5 <0.5	-	-	-	<0.5 <0.5	<0.5 <0.5	-	-	<0.5 <0.5	-
2,6-dichlorophenol		0.03	1.00	3.30						-	-	<0.5	-	-	-	<0.5	<0.5	-	-	<0.5	-
2.3.4.5 & 2.3.4.6-Tetrachlorophenol 2-chlorophenol		0.05	4 50#6	2.40#7						-	-	<0.5	-	-	-	<0.5	<0.5	-	-	<0.5	-
2-cniorophenol Pentachlorophenol		0.03	1.56 ^{#6}	3.12 ^{#7} 28 ^{#9}	100	130	120	660		<u> </u>	-	<0.5	-	-	-	<0.5	<0.5	-	-	<0.5	-
tetrachlorophenols		10		•						-	-	-	-	-	-	-	-	-	-	-	-
Herbicides Dinoseb	mg/kg	5								-	-		-	_		_	-	-	_	-	-
Inorganics																					
% Moisture Cyanide Total		1			050#10	000#10	0.40#10	4.500#10		-	-	-	-	-	-	-	-	-	-	-	-
Fluoride		40			250#10	300#10	240#10	1500 ^{#10}		<u> </u>	-	-	-	-	-	-	-	-	-	-	-
Moisture Content (dried @ 103°C)	%	1								17.6	5.9	18.6	9.7	5.4	9.3	14.7	4	24.6	7.6	7.1	4.8
pH (aqueous extract) Lead	pH_Units	0.1								-	-	-	-	-	-	-	-	-	-	-	-
Lead	mg/kg	5	1100#11	1800#11	300	1200	600	1500		10	405	20	770	<5	516	16	133	11	810	1120	230
MAH Monocylic aromatic hydrocarbons EPAVic	mg/kg									-	<2.2	<2.2	<2.2	<2.2	<2.2	<2.2	<2.2	<2.2	<2.2	<2.2	<2.2
1,2,4-trimethylbenzene		0.5								-				-2.2		-2.2			-		-2.2
Total MAH		0.5								-	-	-		-	-	-	-		-	-	-
1,3,5-trimethylbenzene Isopropylbenzene		0.5								-		-	-	-	-	-	-	-	-		-
Styrene			17.2#6	34.4#7						-	-	-	-	-	-	-	-	-	-	-	-
Metals Arsenic	mg/kg	2	100#11	160#11	100	500	300	3000		9	<5	13	6	<5	6	10	<5	<5	18	10	7
Barium		10	750 ^{#6}	1500#7							70	10	110	<10	90	<10	40	20	220	270	50
Beryllium Cadmium	3 3	1	4 ^{#6}	8 ^{#7}	60 20	90 150	90	500 900		- <1	<1	<1	<1 <1	<1 <1	<1 <1	<1 <1	<1	<1 <1	<1 <1	<1 <1	<1 <1
Chromium (hexavalent)		0.4	0.4#8	22 ^{#9}	100	500	300	3600		<0.5	-	<0.5	-	-	-	<0.5	<0.5	-	-	<0.5	-
Chromium (III+VI)	3 3	•	510#12	840#12	100#13	500#13	300 ^{#13}	3600#13		-	5	28	6	<2	10	22	4	24	13	14	6
Cobalt Copper	5.5	5	40 ^{#6} 210 ^{#14}	80 ^{#7} 300 ^{#14}	100 6000	600 30000	300 17000	4000 240000		- 6	68	8	28	<2 <5	50	3 <5	<2 10	2 <5	59	41	15
Manganese	mg/kg	5	220#15	220 ^{#15}	3800	14000	19000	60000		-	70	16	97	<5	91	16	112	18	190	129	90
Mercury Molybdenum		0.1	12 ^{#16}	50#17	40#18	120#18	80#18	730#18		0.1	0.8	<0.1	0.4	<0.1	0.7	<0.1	0.2	<0.1	0.7	0.4	<0.1
Nickel		_	200#19	40 ^{#7} 330 ^{#19}	400	1200	1200	6000		8	7	8	5	<2	8	6	3	7	24	21	14
Selenium	mg/kg	2	1 ^{#8}	2.9#9	200	1400	700	10000		<5	-	-		-	-	-	-	-	-	-	-
Silver Tin		5	20#6	40**7						<2 <5	-	-	-	-	-	-	-	-	-	-	-
Vanadium	mg/kg	5	130#8	130#9						-	12	84	14	12	18	63	16	38	18	26	12
Zinc Organochlorine Pesticides	mg/kg	5	520 ^{#20}	770 ^{#20}	7400	60000	30000	400000		11	344	12	323	<5	353	40	1500	17	661	607	188
4,4-DDE		0.05								-	-	<0.05	-	-	-	<0.05	<0.05	-	-	<1.25	-
a-BHC Aldrin		0.03	0.044#6	0.000#7						-	-	<0.05	-	-	-	<0.05	<0.05	-	-	<1.25	-
Aldrin + Dieldrin		0.03	0.044#6	0.088#7	6	10	10	45		-	-	<0.05 -	-	-	-	<0.05	<0.05 -	-	-	<1.25 -	-
b-BHC	mg/kg	0.03								•	-	<0.05	-	-	-	<0.05	<0.05	-	-	<1.25	-
chlordane Chlordane (cis)		0.03	1.08#6	2.16#7	50	90	70	530		<u> </u>	-	<0.05	-	-	-	<0.05	<0.05	-	-	- <1.25	-
Chlordane (trans)	mg/kg	0.03								-	-	<0.05	-	-	-	<0.05	<0.05	-	-	<1.25	-
d-BHC DDD		0.03	C 0#6	42 C ^{#7}						-	-	<0.05 <0.05	-	-	-	<0.05 <0.05	<0.05 <0.05	-	-	<1.25 <1.25	-
DDT		0.05	6.8 ^{#6} 180	13.6 ^{#7} 640						<u> </u>	-	<0.05	-	-	-	<0.05	<0.05		-	<5	
DDT+DDE+DDD	mg/kg	0.05	#6	#7	240	600	400	3600		-	-	-	-	-	-	-	-	-	-	- 4.05	-
Dieldrin Endosulfan			0.044 ^{#6} 0.15 ^{#6}	0.088 ^{#7}	270	400	340	2000		<u>-</u>	-	<0.05		-	-	<0.05	<0.05	-	-	<1.25 -	-
Endosulfan I	mg/kg	0.05	5.10	0.0						-	-	<0.05	-	-	-	<0.05	<0.05	-	-	<1.25	-
Endosulfan II Endosulfan sulphate		0.03	-	·						-	-	<0.05 <0.05	-	-	-	<0.05 <0.05	<0.05 <0.05	-	-	<1.25 <1.25	-
Endosultan sulphate Endrin		0.03	0.019#6	0.038 ^{#7}	10	20	20	100		<u> </u>	-	<0.05	-	-	-	<0.05	<0.05	-	-	<1.25	-
Endrin aldehyde	mg/kg	0.03								-	-	<0.05	-	-	-	<0.05	<0.05	-	-	<1.25	-
Endrin ketone g-BHC (Lindane)		0.05	5.9 ^{#6}	12#7						-	-	<0.05 <0.05	-		-	<0.05 <0.05	<0.05 <0.05	-	-	<1.25 <1.25	-
Heptachlor	mg/kg	0.03	0.2#6	0.4#7	6	10	10	50		-	-	<0.05	-	-	-	<0.05	<0.05	-	-	<1.25	-
Heptachlor epoxide Methoxychlor		0.03			300	500	400	2500		-	-	<0.05 <0.2	-	-	-	<0.05 <0.2	<0.05 <0.2	-	-	<1.25 <5	-
Toxaphene		1			20	30	30	160		<u> </u>	-	<0.2 -	-	-	-	<0.2	<0.2	-	-	<5 -	-



Summary of Analytical Results for Soil Samples – Human Health and Ecological Criteria (15 of 18) Table R1

									1	LocCode BH ² nple_Depth_Range 0.5 Monitoring_Round Soil SampleComments 23-	Classification	0.1	BH2 0.4 Due Dilligence	BH3 0.05 Due Dilligence	BH3 0.45 Due Dilligence	BH4 0.1 Due Dilligence	BH4 0.4 Due Dilligence	BH5 0.1 Due Dilligence	BH5 0.65 Due Dilligence	BH6 0.05 Due Dilligence	BH6 0.5 Due Dilligence	BH7 0.05 e Due Dill
		{02} ECO-SQC (Residential/ Oper		{04} HH-SQC A	{04} HH-SQC B	{04} HH-SQC C	{04} HH-SQC D	{07} TPH Mgt	{08} TPH Mgt	Sample Date 20/0 {26} SQC for		29/03/2011	29/03/2011	29/03/2011	29/03/2011	29/03/2011	29/03/2011	29/03/2011	29/03/2011	29/03/2011	29/03/2011	29/03/2
te	Units I	Space)	n (Commercial/ Industrial)	(Low Density Residential)	(High Density Residential)	(Recreational/ Open Space)	(Commercial/ Industrial)	<u>Limit</u> (Residential/ <u>Parkland)</u>	<u>Limit</u> (Commercial/ Industrial)	Protection of Buildings and Structures												
Phenols I-dimethylphenol	malka (15										_	<0 €		_	-	/n =	-∩ E			<0.5	
I-dinitrophenol	mg/kg (mg/kg 5).5 5									-	-	<0.5	-	-	-	<0.5 -	<0.5 -	-	-	<0.5 -	
methylphenol		0.2									-	-	<0.5	-	-	-	<0.5	<0.5	-	-	<0.5	
itrophenol		0.5									-	-	<0.5	-	-	-	<0.5	<0.5	-	-	<0.5	
4-methylphenol -Dinitro-2-methylphenol		0.4									-	-	<1 -	-	-	-	<1 -	<1 -	-	-	<1	
hloro-3-methylphenol	3 3	0.03									-	-	<0.5			-	<0.5	<0.5	-	-	<0.5	
itrophenol	mg/kg 5										-	-	-	-	-	-	-	-	-	-	-	
naphthene		0.5									<0.5	<0.5	<0.5	<0.5	<0.5	<0.5	<0.5	<0.5	<0.5	<0.5	<0.5	
naphthylene nracene		0.5	a a #9								<0.5	<0.5 <0.5	<0.5	<0.5 <0.5	<0.5	<0.5 <0.5	<0.5	<0.5	<0.5 <0.5	<0.5 0.5	0.5	
racene z(a)anthracene		0.5 2.5 ^{#8} 0.5 0.5 ^{#6}	32 ^{#9}								<0.5 <0.5	1.1	<0.5 <0.5	0.6	<0.5 <0.5	2.7	<0.5 <0.5	<0.5 <0.5	<0.5	2.2	<0.5 1.5	
zo(a) pyrene		0.5 0.7	1.4								<0.5	1.5	<0.5	0.7	<0.5	3.1	<0.5	<0.5	<0.5	2.9	2.1	
zo(b+j)fluoranthene		0.5									-	-	-	-	-	-	-	-	-	-	-	
zo(b+k)fluoranthene		0.5									-	-	-	-	-	-	-	-	-	-	-	
zo(b)fluoranthene zo(g,h,i)perylene		0.5 0.5 6.6 ^{#6}	13.2 ^{#7}								<0.5 <0.5	1.9	<0.5 <0.5	0.6	<0.5 <0.5	2.5	<0.5 <0.5	<0.5 <0.5	<0.5 <0.5	2.2	1.5 1.5	
zo(k)fluoranthene		0.5 7.6#6	13.2" 15.2 ^{#7}								<0.5	0.6	<0.5	0.6	<0.5	2.7	<0.5	<0.5	<0.5	2.2	1.6	
rsene		0.5 7#6	14#7								<0.5	1.1	<0.5	0.6	<0.5	2.7	<0.5	<0.5	<0.5	2.1	1.5	
nz(a,h)anthracene		0.5									<0.5	<0.5	<0.5	<0.5	<0.5	0.6	<0.5	<0.5	<0.5	0.6	<0.5	
anthene ene		0.5 50 ^{#8}	180#9								<0.5	2.2	<0.5	1.2	<0.5	5	<0.5	<0.5	<0.5	3.7	2.7	
ene no(1,2,3-c,d)pyrene		0.5 0.5 0.38 ^{#6}	0.76#7								<0.5 <0.5	<0.5	<0.5 <0.5	<0.5 <0.5	<0.5 <0.5	<0.5 2	<0.5 <0.5	<0.5 <0.5	<0.5 <0.5	<0.5 1.8	<0.5 1.2	
thalene		0.5 170	370	3#2	3#2	1900#3	11000#3				<0.5	<0.5	<0.5	<0.5	<0.5	<0.5	<0.5	<0.5	<0.5	<0.5	<0.5	
s (Sum of total)		0.5		300	400	300	4000				<0.5	-	-	-	-	-	-	-	-	25.7	17.9	
nanthrene		0.5 6.2#6	12.4 ^{#7}	0000	45000	10000	040000				<0.5	0.7	<0.5	0.6	<0.5	1.1	<0.5	<0.5	<0.5	1.3	1.2	
nol ne		0.5 20 ^{#8}	128#9	3000	45000	40000	240000				<0.5	2.3	<0.5 <0.5	1.2	<0.5	4.9	<0.5 <0.5	<0.5 <0.5	<0.5	4	<0.5 3.1	
zo(a)pyrene TEQ calc (LOR)		0.5		3	4	3	40				1.16	2.293	1.16	1.381	1.16	4.49	1.16	1.16	1.16	4.163	3.06	
co(a)pyrene TEQ calc (Zero)		0.5		3	4	3	40				0	1.793	0	0.831	0	4.49	0	0	0	4.163	2.56	
ols (Total Halogenated)	mg/kg (0.03									-	-	-	_			_		-	-	_	
nols (Total Non Halogenated)	mg/kg 1										-	-	-	-	-	-	-	-	-	-	-	
Ilorinated Biphenyls																						
chlor 1016 chlor 1221		D.1 D.1									-	-	-	-	-	-	-	-	-	-	-	
chlor 1232		0.1									-		-		-	-		-	-	-		
chlor 1242		0.1									-	-	-	-	-	-	-	-	-	-	-	
chlor 1248		0.1									-	-	-	-	-	-	-	-	-	-	-	
chlor 1254 chlor 1260		D.1 D.1									-	-	-	-	-	-	-		-	-	-	
ls (Sum of total)		0.1 1.3#8	33#9	1	1	1	7					-	<0.1	-			<0.1	<0.1			<2.5	
s																						
nyl Ethyl Ketone		0.5 35#6	70#7								-	-	-	-	-	-	-	-	-	-	-	
ethyl-2-pentanone one		D.5 D.5									-	-	-	-	-	-	-		-	-	-	
chloride		0.5											-		-				-			
on disulfide		0.5									-	-	-	-	-	-	-	-	-	-	-	
troleum Hydrocarbons (TPHs)																						
C16 C34		50 120 100 200#1	170	3300#3	4200#3	3800#3	20000#3	1000 2500#21	1000 2522#21		-	-	-	-	-	-	-	-	-	-	-	
C34 C40		100 300 ^{#1} 100 2800 ^{#1}	1700 ^{#1} 3300 ^{#1}	4500 ^{#3} 6300 ^{#3}	5800 ^{#3} 8100 ^{#3}	5300 ^{#3} 7400 ^{#3}	27000 ^{#3} 38000 ^{#3}	2500 ^{#21} 10000	3500 ^{#21} 10000		-	-	-	-	-	-	-	-	-	-	-	
IAPHTHALENE		50	3300	110#2	110#5	7400	30000				-	-	-	-	-	-	-	-	-	-	-	
C9	mg/kg 1	10									-	<10	<10	<10	<10	<10	<10	<10	<10	<10	<10	
C14		50									-	<50	<50 <100	<50	<50 <100	<50 <100	<50 <100	<50 <100	<50	<50	<50 110	
C28		100 100									-	<100 <100	<100 <100	<100 <100	<100 <100	<100 <100	<100 <100	<100 <100	<100 <100	200 230	110 160	
0 - C36 (Sum of total)		50									-	<50	<50	<50	<50	<50	<50	<50	<50	430	270	
- C40 (Sum of total)		50									-	-	-	-	-	-	-	-	-	-	-	-
C10	mg/kg 2	20		4400#3	5600 ^{#3}	5100 ^{#3}	26000 ^{#3}	700 ^{#21}	700 ^{#21}		-	-	-	-	-	-	-	-	-	-	-	



Table R1 Summary of Analytical Results for Soil Samples – Human Health and Ecological Criteria (16 of 18)

										Sample Name BH7-0.3 LocCode BH7 mple_Depth_Range 0.3 Monitoring_Round Due Dilligence SampleComments Sample Date 29/03/2011	BH8-0.05 BH8 0.05 Soil Classification 23-Jun-11 16/06/2011	BH8-0.5 BH8 0.5 on Soil Classification 23-Jun-11 16/06/2011	BH9-0.1 BH9 0.1 n Soil Classification 23-Jun-11 16/06/2011	BH9-0.5 BH9 0.5 n Soil Classification 23-Jun-11 16/06/2011	DUP 1 DUP 1 Due Dilligence	DUP 2 DUP 2 Soil Classification 23-Jun-11 16/06/2011	DUP 3 DUP 3 Soil Classification 23-Jun-11 20/06/2011
		(02) ECO-SQC (Residential/ Oper		{04} HH-SQC A (Low Density	(High Density	(Recreational/	(Commercial/	{07} TPH Mgt Limit	{08} TPH Mgt Limit	{26} SQC for Protection of							
nalyte	Units E0	Space) QL	Industrial)	Residential)	Residential)	Open Space)	Industrial)	(Residential/ Parkland)	(Commercial/ Industrial)	Buildings and Structures							
CEC	meq/100g 0.	05								-	-	-	-	-	-	-	-
Mass of test sample	g									-	-	-	-	-	-	-	-
Organochlorine pesticides EPAVic	mg/kg									-	-	-	<0.6	-	-	-	-
Other organochlorine pesticides EPAVic Vic EPA IWRG 621 OCP (Total)*	mg/kg mg/kg 0.0	กร								-	-		<0.39 <0.03		-	-	-
Vic EPA IWRG 621 Other OCP (Total)*	mg/kg 0.0									-	-	-	<0.03	-	-	-	-
ycyclic Aromatic Hydrocarbons (PAHs) Polycylic aromatic hydrocarbons EPAVic	mg/kg									15	438.2	<8	<7	<8	35.85	33.7	<8
enols	9.1.9										100.2				00.00	00.7	
Phenols (non-halogenated) EPAVic Phenols(halogenated) EPAVic	mg/kg mg/kg									-	-	<u>-</u>	<24 <0.45	<u>-</u>	-	-	-
ос																	
2-Cyclohexyl-4.6-dinitrophenol	mg/kg 5									-	-	-	<5	-	-	-	-
Vic EPA IWRG 621 CHC (Total)*	mg/kg 0.	5								-	-	-	-	-	-	-	-
Vic EPA IWRG 621 Other CHC (Total)*	mg/kg 0.	5								-	-	-	-	-	-	-	-
atile Organic Compounds - U Sum of monocyclic aromatic hydrocarbons	mg/kg 0.:									-	-	-	<0.2	-	-	-	-
Sum of other chlorinated hydrocarbons Sum of volatile chlorinated hydrocarbons	mg/kg 0.	01								-	-	-	<0.01 <0.01	-	-	-	-
estos	mg/kg 0.i	V 1								<u> </u>	-		~0.01		-	-	
FA- Comment	Comment									-	-	-	-	-	-	-	-
ACM - Comment Asbestos fibres	Comment Comment									-	-	-		-	-	-	-
Asbestos from ACM in Soil	%w/w									-	-	-	-	-	-	-	-
Asbestos from FA & AF in Soil AF - Comment	%w/w Comment										-	<u>-</u>			-	-	-
Organic Fibres - Comment	Comment									-	-	-	-	-	-		-
Mass ACM Mass AF	g									-	-	-	-	-	-	-	-
Mass Asbestos in ACM	g g										-						-
Mass Asbestos in AF Mass Asbestos in FA	g									-	-	-	-	-	-	-	-
Mass Asbestos in FA & AF	g g									-	-	-	-		-		-
Mass FA	g									-	-	-	-	-	-	-	-
Respirable Fibres - Comment Synthetic Fibres - Comment	Comment									-	-		<u> </u>			-	-
EX																	
Benzene Ethylbenzene	mg/kg 0. mg/kg 0.	**	75 ^{#1}	0.5 ^{#2} 55 ^{#2}	0.5 ^{#2} 55 ^{#2}	120 ^{#3} 5300 ^{#3}	3 ^{#2} 27000 ^{#3}			<0.2 <0.5	-		<0.2 <0.5		<0.2	-	-
Toluene	mg/kg 0.	1 85#1	135#1	160#2	160#2	18000#3	99000#3			<0.5	-	-	<0.5	-	<0.5	-	-
Xylene (m & p) Xylene (o)	mg/kg 0.3 mg/kg 0.3									<0.5 <0.5	-		<0.5 <0.5		<0.5 <0.5		-
Xylene Total	mg/kg 0.:	3 45#4	95#4	40#2	40#2	15000#3	230#2			-	-	-	<0.5		-	-	-
C6-C10 less BTEX (F1) orinated Hydrocarbons	mg/kg 20	180	215	40#5	40#3		250#5			-	-	-	-	-	-	-	-
Chlorinated hydrocarbons EPAVic	mg/kg									-	-	-	<0.68	-	-	-	-
Other chlorinated hydrocarbons EPAVic 1,1,1,2-tetrachloroethane	mg/kg mg/kg 0.0	01								-	-	-	<0.64 <0.01	-	-	-	-
1,1,1-trichloroethane	mg/kg 0.1		35.2#7								-		<0.01				
1,1,2,2-tetrachloroethane 1,1,2-trichloroethane	mg/kg 0.	02								-	-	-	<0.02	-	-	-	-
1,1,2-trichloroethane 1,1-dichloroethane	mg/kg 0.1 mg/kg 0.1	**	160 ^{#7}							-	-	<u>-</u>	<0.04 -	<u>-</u>	-	-	-
1,1-dichloroethene	mg/kg 0.	01 50 ^{#6}	100#7							-	-	-	<0.01	-	-	-	-
,2,3-trichloropropane ,2-dichloroethane	mg/kg 0.8 mg/kg 0.8		96#7							-	-		<0.02		-	-	-
1,2-dichloropropane	mg/kg 0.	5 25 ^{#6}	50 ^{#7}							-	-	-	-	-	-	-	-
,3-dichloropropane Bromochloromethane	mg/kg 0.4 mg/kg 0.4		50**7							-	-		-		-	-	-
Bromodichloromethane	mg/kg 0.	5								-	-	-	-	-	-	-	-
Bromoform Carbon tetrachloride	mg/kg 0.9 mg/kg 0.9		11.6#7							-	-		<0.01		-	-	-
Chlorodibromomethane	mg/kg 0.	5	11.0							-	-	-	-		-	-	
hloroethane hloroform	mg/kg 0.1 mg/kg 0.1		68 ^{#7}							-	-		<0.02	-	-	-	-
hloromethane	mg/kg 0.	5	υ0							-	-	-	-	<u> </u>	-	-	-
s-1,2-dichloroethene s-1,3-dichloropropene	mg/kg 0.0 mg/kg 0.0									-	-	-	<0.01	-	-	-	-
bromomethane	mg/kg 0.8										-	<u>-</u>	-	<u> </u>	-	-	-
chloromethane	mg/kg 0.4		1.56#7							-	-	-	<0.4	-	-	-	-
exachlorobutadiene richloroethene	mg/kg 0.0		200#7							-	-	-	<0.02 <0.02		-	-	-
etrachloroethene	mg/kg 0.0	02 3.8#8	34#9							-	-	-	<0.02	-	-	-	-
ans-1,2-dichloroethene ans-1,3-dichloropropene	mg/kg 0.0 mg/kg 0.0									-	-		<0.02 -		-	-	
nyl chloride	mg/kg 0.		6.8#7							-	-	-	<0.02	-	-	-	-
genated Benzenes ,2,4-trichlorobenzene	mg/kg 0.0	01 13#6	30#7							-	_		<0.01	-	-	-	
,2-dichlorobenzene	mg/kg 0.	02 3.4#6	6.8#7							-	-	-	<0.02		-	-	-
,3-dichlorobenzene ,4-dichlorobenzene	mg/kg 0.4 mg/kg 0.4		9.6 ^{#7}							-	-	-	- <0.02		-	-	-
,4-dichlorobenzene I-chlorotoluene	mg/kg 0.1 mg/kg 0.1		7.2**7							-	-		<0.02 -	-	-	-	
Bromobenzene	mg/kg 0.	5								-	-	-	-	-	-	-	-
Chlorobenzene	mg/kg 0.0	02 6#6	12 ^{#7}							-	-	-	<0.02	-	-	-	-



Table R1 Summary of Analytical Results for Soil Samples – Human Health and Ecological Criteria (17 of 18)

										Sam	Sample Name BH7-0. LocCode BH7 nple_Depth_Range 0.3	3 BH8-0.09 BH8 0.05	5 BH8-0.5 BH8 0.5	BH9-0.1 BH9 0.1	BH9-0.5 BH9 0.5	DUP 1 DUP	DUP 2 DUP 2	DUP 3 DUP 3
										N	Monitoring_Round Due Dil SampleComments Sample Date 29/03/2	ligence Soil Clas 23-Jun-1	sification Soil Classifica 1 23-Jun-11			Due Dilligence	Soil Classification 23-Jun-11 16/06/2011	Soil Classification 23-Jun-11 20/06/2011
			{02} ECO-SQC (Residential/ Open Space)	{03} ECO-SQC (Commercial/ Industrial)	{04} HH-SQC A (Low Density Residential)	{04} HH-SQC B (High Density Residential)	{04} HH-SQC C (Recreational/ Open Space)	{04} HH-SQC D (Commercial/ Industrial)	{07} TPH Mgt Limit (Residential/	{08} TPH Mgt Limit (Commercial/	{26} SQC for Protection of Buildings and Structures							
Analyte	Units	EQL							Parkland)	Industrial)	Structures							
Hexachlorobenzene	mg/kg	0.03	100#6	200#7	10	15	10	80				-		<0.03	-	-	-	-
Halogenated Hydrocarbons 1,2-dibromoethane	ma/ka	0.5										_		-	-	-	-	-
Bromomethane	mg/kg mg/kg	0.5												-	-	-	<u> </u>	-
Dichlorodifluoromethane	mg/kg	0.5	40#6	80 ^{#7}								-		-	-	-	-	-
Iodomethane Trichlorofluoromethane	mg/kg mg/kg	0.5 0.5	16 ^{#6}	32#7								<u>-</u> -		-	-	-	-	-
Halogenated Phenois																		
2,3,5,6-Tetrachlorophenol 2,4,5-trichlorophenol	mg/kg mg/kg	0.03	4.4#6	10#7								-	<u> </u>	<0.03 <0.05		-		-
2,4,6-trichlorophenol	mg/kg	0.05	4.4#6	10 ^{#7}								-		<0.05	-	-	-	-
2,4-dichlorophenol 2,6-dichlorophenol	mg/kg mg/kg	0.03	1.68#6	3.36 ^{#7}								-		<0.03 <0.03		-		-
2.3.4.5 & 2.3.4.6-Tetrachlorophenol	mg/kg	0.05										-		<0.05	-	-	-	-
2-chlorophenol Pentachlorophenol	mg/kg mg/kg	0.03	1.56 ^{#6}	3.12 ^{#7} 28 ^{#9}	100	130	120	660				-		<0.03 <0.2	-	-	-	-
tetrachlorophenols	mg/kg	10	1177	∠8	100	100	120							-0.2	-	-	-	-
Herbicides		5												<i></i>				
Dinoseb Inorganics	mg/kg	5										-		<5	-	-	-	-
% Moisture	%	1			W.A	W. 6						-		-	-	-	-	-
Cyanide Total Fluoride	mg/kg mg/kg	1 40			250#10	300#10	240 ^{#10}	1500#10						<1 140		-		-
Moisture Content (dried @ 103°C)	%	1											5.6 9.4	5.7	7.8	11	18.9	6.6
pH (aqueous extract)	pH_Units	s 0.1										-		-	-	-	-	-
Lead	mg/kg	5	1100#11	1800#11	300	1200	600	1500			3	315	493 7	<5	16	380	1070	22
MAH																		
Monocylic aromatic hydrocarbons EPAVic 1,2,4-trimethylbenzene	mg/kg mg/kg	0.5										2.2		<2.7	-	<2.2 -	<u>-</u>	-
Total MAH	mg/kg	0.5										-		-	-	-	-	-
1,3,5-trimethylbenzene Isopropylbenzene	mg/kg mg/kg	0.5										-		-	-	-	-	-
Styrene	mg/kg	0.5	17.2 ^{#6}	34.4#7								-	<u> </u>	<0.5	-	-	-	-
Metals Arsenic	malka	2	400#11	400#11	100	500	300	3000				٥	37 <5	<5	<5	6	9	<5
Barium	mg/kg mg/kg	10	750 ^{#6}	160 ^{#11} 1500 ^{#7}	100	300	300	3000						-	-	60	-	-
Beryllium	mg/kg	1	4#6	8 ^{#7}	60	90	90	500				<1		-	-	<1	-	-
Cadmium Chromium (hexavalent)	mg/kg mg/kg	0.4	10 ^{#8}	22 ^{#9} 1.4 ^{#9}	20 100	150 500	90 300	900 3600					<1 <1 <0.5 <0.5	<1 <0.5	<1 <0.5	<1	<1 <0.5	<1 <0.5
Chromium (III+VI)	mg/kg	2	510 ^{#12}	840#12	100#13	500#13	300#13	3600 ^{#13}				9		-	-	11	-	-
Cobalt Copper	mg/kg mg/kg	5	40 ^{#6} 210 ^{#14}	80 ^{#7} 300 ^{#14}	100 6000	600 30000	300 17000	4000 240000					28 <5	25	- <5	3 44	232	25
Manganese	mg/kg	5	220#15	220#15	3800	14000	19000	60000				146		-	-	54	-	-
Mercury Molybdenum	mg/kg mg/kg	0.1	12 ^{#16} 40 ^{#6}	50 ^{#17}	40#18	120#18	80#18	730 ^{#18}					0.4 <0.1 <2 <2	<0.1	<0.1	0.2	1.1	<0.1 <2
Nickel	mg/kg	2	200#19	330 ^{#19}	400	1200	1200	6000					25 <2	76	<2	6	13	68
Selenium	mg/kg	2	1#8	2.9#9	200	1400	700	10000					<5 <5	<5	<5	-	<5	<5
Silver Tin	mg/kg mg/kg	0.2 5	20#6	40#7									<2 <2 <2 16 <5	<2 <5	<2 <5	-	<2 52	<2 <5
Vanadium	mg/kg	5	130#8	130#9										-	-	30	-	-
Zinc Organochlorine Pesticides	mg/kg	5	520#20	770 ^{#20}	7400	60000	30000	400000				262	060 13	41	18	320	786	58
4,4-DDE	mg/kg	0.05										-		<0.05	-	-	-	-
a-BHC Aldrin	mg/kg mg/kg	0.03	0.044#6	0.088#7										<0.03 <0.03		-	-	-
Aldrin + Dieldrin	mg/kg	0.03	0.044	0.000	6	10	10	45					1 1	<0.03		-		
b-BHC chlordane	mg/kg	0.03	4.00#6	0.40#7	50	90	70	530				-		<0.03 <0.03	-	-	-	-
Chlordane (cis)	mg/kg mg/kg	0.03	1.08#6	2.16 ^{#7}	30	90	10	330						<0.03	<u> </u>	-	<u> </u>	-
Chlordane (trans)	mg/kg	0.03												<0.03	-	-	-	-
d-BHC DDD	mg/kg mg/kg	0.03	6.8#6	13.6 ^{#7}										<0.03 <0.05	-	-	-	-
DDT	mg/kg	0.05	180	640								-		<0.05	-	-	-	-
DDT+DDE+DDD Dieldrin	mg/kg mg/kg	0.05 0.03	0.044 ^{#6}	0.088#7	240	600	400	3600						<0.05 <0.03	-	-	-	-
Endosulfan	mg/kg	0.03	0.044	0.088	270	400	340	2000						<0.03	-	-	-	-
Endosulfan II	mg/kg	0.05										-		-0.03	-	-	-	-
Endosulfan II Endosulfan sulphate	mg/kg mg/kg	0.03										-		<0.03 <0.03		-		-
Endrin	mg/kg	0.03	0.019#6	0.038#7	10	20	20	100						<0.03	-	-	-	-
Endrin aldehyde Endrin ketone	mg/kg mg/kg	0.03											<u> </u>	<0.03		-		-
g-BHC (Lindane)	mg/kg	0.03	5.9#6	12#7								-		<0.03	-	-	-	-
Heptachlor Heptachlor epoxide	mg/kg mg/kg	0.03	0.2#6	0.4#7	6	10	10	50						<0.03 <0.03	-	-	-	-
Methoxychlor	mg/kg	0.03			300	500	400	2500						<0.03		-	-	-
Toxaphene	mg/kg	1			20	30	30	160				-		-	-	-	-	-



Summary of Analytical Results for Soil Samples – Human Health and Ecological Criteria (18 of 18) Table R1

											LocCode BH7 nple_Depth_Range 0.3 Monitoring_Round Due Di SampleComments	23-Jui	n-11	23-Jun-11	23-Jun-11	23-Jun-11		DUP 2 Soil Classification 23-Jun-11	23-Jun-11
			{02} ECO-SQC	{03} ECO-SQC	{04} HH-SQC A	{04} HH-SQC B	{04} HH-SQC C	{04} HH-SQC [{07} TPH Mgt	{08} TPH Mgt	Sample Date 29/03/2 {26} SQC for	2011 16/06/	2011	16/06/2011	16/06/2011	16/06/2011	29/03/2011	16/06/2011	20/06/2011
			(Residential/ Open Space)	(Commercial/ Industrial)	(Low Density Residential)	(High Density Residential)	(Recreational/ Open Space)	(Commercial/ Industrial)	<u>Limit</u> (Residential/	<u>Limit</u> (Commercial/	Protection of Buildings and								
lyte	Units	EQL							Parkland)	Industrial)	Structures								
/Phenols																			
,4-dimethylphenol	mg/kg	0.5			_							-	-	-	<1	-	-	-	-
2,4-dinitrophenol	mg/kg	5										-	÷	-	<5	-	-	-	-
2-methylphenol 2-nitrophenol	mg/kg	0.2										-	-	-	<1	-	-	-	-
-nuroprierioi -&4-methylphenol	mg/kg mg/kg	0.5										-	-	-	<1		-		-
6-Dinitro-2-methylphenol	mg/kg	5										-	-	-	<5	-	-	-	-
-chloro-3-methylphenol	mg/kg	0.03										-	-	-	<0.03	-	-	-	-
-nitrophenol	mg/kg	5										-	-	-	<5	-	-	-	-
cenaphthene cenaphthylene	mg/kg mg/kg	0.5										<0.5 <0.5	<1 9	<0.5 <0.5	<0.5 <0.5	<0.5 <0.5	<0.5 <0.5	<0.5 <0.5	<0.5 <0.5
Anthracene	mg/kg	0.5	2.5#8	32#9								<0.5	13.1	<0.5	<0.5	<0.5	<0.5	0.8	<0.5
Benz(a)anthracene	mg/kg	0.5	0.5#6	1 ^{#7}								1.2	39.5	<0.5	<0.5	<0.5	2.7	2.8	<0.5
Benzo(a) pyrene	mg/kg	0.5	0.7	1.4								1.4	41.3	<0.5	<0.5	<0.5	5	3.3	<0.5
Benzo(b+j)fluoranthene Benzo(b+k)fluoranthene	mg/kg	0.5										-	-	-	<0.5	-	-	-	-
Benzo(b)fluoranthene	mg/kg mg/kg	0.5										1.1	49.2	<0.5		<0.5	6.4	2.7	<0.5
Benzo(g,h,i)perylene	mg/kg	0.5	6.6#6	13.2#7								0.8	24.2	<0.5	<0.5	<0.5	3.6	2.6	<0.5
Senzo(k)fluoranthene	mg/kg	0.5	7.6#6	15.2 ^{#7}						-		1.1	16.8	<0.5	-	<0.5	2	2.7	<0.5
Chrysene Dibenz(a,h)anthracene	mg/kg	0.5	7 ^{#6}	14#7								1.2 <0.5	30.5 4.1	<0.5	<0.5	<0.5	2.4 0.7	2.9 0.6	<0.5
Dibenz(a,n)anthracene Fluoranthene	mg/kg mg/kg	0.5	50#8	180 ^{#9}								2.4	74.8	<0.5 <0.5	<0.5 <0.5	<0.5 <0.5	3.6	5	<0.5 <0.5
luorene	mg/kg	0.5		100								<0.5	1.2	<0.5	<0.5	<0.5	<0.5	<0.5	<0.5
ndeno(1,2,3-c,d)pyrene	mg/kg	0.5	0.38#6	0.76#7								0.7	19.5	<0.5	<0.5	<0.5	3.1	2.1	<0.5
Naphthalene	mg/kg	0.5	170	370	3 ^{#2}	3 ^{#2}	1900#3	11000#3				<0.5	<1	<0.5	<0.5	<0.5	<0.5	<0.5	<0.5
PAHs (Sum of total)	mg/kg mg/kg	0.5	6.2#6	12.4 ^{#7}	300	400	300	4000				12.8	437 41.3	<0.5 <0.5	<0.5 <0.5	<0.5 <0.5	0.6	32.7 2.2	<0.5 <0.5
Phenol	mg/kg	0.5	20#8	12.4	3000	45000	40000	240000				-	-	-0.0	<1		-	-	
yrene	mg/kg	0.5										2.5	72.7	<0.5	<0.5	<0.5	4.5	5	<0.5
Benzo(a)pyrene TEQ calc (LOR)	mg/kg	0.5			3	4	3	40				2.22	53.527	1.16	1.11	1.16	6.54	4.715	1.16
Benzo(a)pyrene TEQ calc (Zero)	mg/kg	0.5			3	4	3	40				1.72	53.527	0	0	0	6.54	4.715	0
henols (Total Halogenated)	mg/kg	0.03										_	_	_	<0.03	_	_	-	-
Phenois (Total Non Halogenated)	mg/kg	1										-	-	-	<1	-	-	-	-
ychlorinated Biphenyls			<u> </u>																
Arochlor 1016	mg/kg	0.1										-	-	-	-	-	-	-	-
Arochlor 1221 Arochlor 1232	mg/kg mg/kg	0.1										-	-	-	-	-	-	-	-
Arochlor 1242	mg/kg	0.1										-		-	<u> </u>			-	
Arochlor 1248	mg/kg	0.1										-	-	-	-	-	-	-	-
Arochlor 1254	mg/kg	0.1										-	-	-	-	-	-	-	-
Arochlor 1260 PCBs (Sum of total)	mg/kg mg/kg	0.1	1.3#8	33#9	1	1	1	7				-	-	-	<0.1	-	-		-
vents	ilig/kg	0.1	1.3	33"		'		,						<u> </u>	~0.1				
Methyl Ethyl Ketone	mg/kg	0.5	35 ^{#6}	70 ^{#7}								-	-	-	-	-	-	-	-
-Methyl-2-pentanone	mg/kg	0.5										-	-	-	-	-	-	-	-
Acetone Allyl chloride	mg/kg mg/kg	0.5										-	-	-	-	-	-		-
arbon disulfide	mg/kg	0.5										-		<u> </u>		<u>-</u>			
Il Petroleum Hydrocarbons (TPHs)	3 3																		
:10-C16	mg/kg	50	120	170	3300#3	4200#3	3800#3	20000#3	1000	1000		-	-	-	<50	-	-	-	-
216-C34 234-C40	mg/kg	100	300#1	1700#1	4500#3	5800#3	5300#3	27000#3	2500#21	3500#21		-	-	-	<100	-	-	-	-
2-NAPHTHALENE	mg/kg mg/kg	100 50	2800#1	3300#1	6300 ^{#3} 110 ^{#2}	8100 ^{#3} 110 ^{#5}	7400#3	38000#3	10000	<u>10000</u>		-	-	-	<100	-		-	-
6 - C9	mg/kg	10			110	110						<10	-		<10		<10	-	
C10 - C14	mg/kg	50										<50	-	-	<50	-	<50	-	-
:15 - C28	mg/kg	100										100	-	-	<100	-	440	-	-
C29-C36 -C10 - C36 (Sum of total)	mg/kg mg/kg	100 50										180 180	-	-	<100 <50	-	740 1180	-	-
	mg/kg	50										-	-	-	<50		-	-	-
C10 - C40 (Sum of total)	mg/kg	20	-		4400#3	5600#3	5100 ^{#3}	26000#3	700#21	700#21		-	-	-	-	-	-	-	-



Table R2 Summary of Analytical Results for Groundwater Samples (1 of 3)

		(40) (0)40	(44) (0)40 0	(400) (014)	(40) (0)40	(44) 10147	(47) 10)40	(40) (0)40	(40) (0)40.44	Location ID		GW02 26/05/2020	GW03 26/05/2020
		[10] [GW] Water Dependent Ecosystems and Species	{11} [GW] Potable Water Supply: Desirable/ Acceptable	{120} [GW] Aesthetics	{13} [GW] Agriculture and irrigation (irrigation)	{14} [GW] Agriculture and irrigation (stock watering)	{17} [GW] Industrial and commercial	{18} [GW] Buildings and Structures	[19] [GW] Water- Based Recreation (Primary Contact Recreation)	(21) [GW] Vapour Intrusion HSL A and HSL B			
nalyte	Units EQL	Species	Acceptable		(imgation)	watering)			Recreation				
Tokuthion	mg/L 0.002									-	<0.002	<0.002	<0.002
Nitrogen (Organic)	mg/L 0.2										1.2	0.7	1
TEX		1300	4			10			#1	#2	-4	-44	-4
Ethylbenzene	μg/L 1 μg/L 1	110#3	300	3		10			10 ^{#1}	800#2	<1	<1 <1	<1
Toluene	μg/L 1	230#3	800	25							<1	<1	<1
Xylene (m & p)	μg/L 2										<2	<2	<2
Xylene (o)	μg/L 1	470									<1	<1	<1
Xylene Total C6-C10 less BTEX (F1)	μg/L 3 mg/L 0.02	100 ^{#4}	600	20						1 ^{#2}	<0.02	<3 <0.02	< 3
hlorinated Hydrocarbons	IIIg/L 0.02									<u>1</u>	~0.0Z	VO.02	-0.02
1,1,1,2-tetrachloroethane	μg/L 1										<1	<1	<1
1,1,1-trichloroethane	μg/L 1	400 ^{#3}									<1	<1	<1
1,1,2,2-tetrachloroethane	μg/L 1	500 ^{#3}									<1	<1	<1
1,1,2-trichloroethane 1,1-dichloroethane	μg/L 1 μg/L 1	7300									<1	<1 <1	<1
1,1-dichloroethene	μg/L 1	90 ^{#3}	30			0.3			0.3 ^{#1}		<1	<1	<1
1,2,3-trichloropropane	μg/L 1	300							0.5		<1	<1	<1
1,2-dichloroethane	μg/L 1	2600 ^{#3}	3			10			10 ^{#1}		<1	<1	<1
1,2-dichloropropane	μg/L 1	1200#3									<1	<1	<1
1,3-dichloropropane Bromochloromethane	μg/L 1	1400#3									<1	<1 <1	<1
Bromodichloromethane	μg/L 1 μg/L 1										<1	<1	<1
Bromoform	μg/L 1										<1	<1	<1
Carbon tetrachloride	μg/L 1	320#3	3			3			3 ^{#1}		<1	<1	<1
Chlorodibromomethane	μg/L 1										<1	<1	<1
Chloroethane Chloroform	μg/L 1	a=a#3									<1 <5	<1 <5	<1 <5
Chloromethane	μg/L 5 μg/L 1	370#3									<1	<1	<1
cis-1,2-dichloroethene	μg/L 1										<1	<1	<1
cis-1,3-dichloropropene	μg/L 1										<1	<1	<1
Dibromomethane	μg/L 1										<1	<1	<1
Dichloromethane Trichloroethene	μg/L 1	5000 ^{#3}	4			20			#1		<1	<1	<1
Tetrachloroethene	μg/L 1 μg/L 1	400 ^{#3}	50			30 10			30 ^{#1} 10 ^{#1}		<1	<1 <1	<1
trans-1,2-dichloroethene	μg/L 1	100	30			10			10		<1	<1	<1
trans-1,3-dichloropropene	μg/L 1										<1	<1	<1
Vinyl chloride	μg/L 1	140 ^{#3}	0.3								<1	<1	<1
alogenated Benzenes 1.2-dichlorobenzene		200	1500								-4		-4
1,3-dichlorobenzene	μg/L 1 μg/L 1	350	1500	20							<1 <1	<1 <1	<1
1,4-dichlorobenzene	μg/L 1	75	40	0.3							<1	<1	<1
4-chlorotoluene	μg/L 1										<1	<1	<1
Bromobenzene	μg/L 1										<1	<1	<1
Chlorobenzene Hexachlorobenzene	μg/L 1	100#3	300	10							<0.1	<1 <0.1	<1
alogenated Hydrocarbons	μg/L 0.1	0.05 ^{#5}									<0.1	<0.1	<0.1
1,2-dibromoethane	μg/L 1		1								<1	<1	<1
Bromomethane	μg/L 1		1								<1	<1	<1
Dichlorodifluoromethane	μg/L 1										<1	<1	<1
Iodomethane Triphlarefluoremethane	μg/L 1										<1	<1	<1
Trichlorofluoromethane alogenated Phenols	μg/L 1										<1	<1	<1
2,4,5-trichlorophenol	μg/L 10	0.5 ^{#5}				1			1 ^{#1}		<10	<10	<10
2,4,6-trichlorophenol	μg/L 10	3 ^{#6}	20	2		10			10 ^{#1}		<10	<10	<10
2,4-dichlorophenol	μg/L 3	120 ^{#7}	200	0.3	•				•		<3	<3	<3
2,6-dichlorophenol	µg/L 3	34 ^{#3}	200	0.4					41		<3	<3	<3
2-chlorophenol Pentachlorophenol	μg/L 3 μg/L 10	340 ^{#7} 3.6 ^{#7}	300 10	0.1		10			1000 ^{#1}		<3 <10	<3 <10	<3 <10
tetrachlorophenols	μg/L 10	3.0	10			10			10"		<30	<30	<30
erbicides	10												
Dinoseb	μg/L 100										<100	<100	<100
organics	mall 0.05											C 1	
Nitrite + Nitrate as N Ammonia as N	mg/L 0.05 μg/L 10	1430		500					100 ^{#1}		7 <10	6.1 <10	6.4 <10
Kjeldahl Nitrogen Total	μg/L 10 mg/L 0.2	1-100		000					100		1.2	0.7	1
Nitrate (as N)	mg/L 0.02	3.8 ^{#8}	13.5			90			100 ^{#9}		6.9	6	6.3
Nitrite (as N)	mg/L 0.02		1.1			10			10 ^{#9}		0.11	0.08	0.04
Nitrogen (Total)	μg/L 200	500 ^{#10}			5000#11		500				8200	6800	7400
Total Solids	μg/L 10000										1,300,000	1,100,000	1,000,0
ead	mg/L 0.001	0.0056	0.01		2#11	0.1			0.5 ^{#9}		<0.001	<0.001	<0.00
Lead (Filtered)		0.0000	0.0.			· · ·			0.0		2.001	0.001	-5.00
Lead (Filtered) AH	J 111												
AH 1,2,4-trimethylbenzene	μg/L 1										<1	<1	<1
AH											<1 <0.003 <1	<1 <0.003 <1	<1 <0.003 <1



Table R2 Summary of Analytical Results for Groundwater Samples (2 of 3)

										Sample Name 9 Location ID G Sample Date 2	3W01	GW02	991/GW GW03 26/05/20
		Dependent Ecosystems and	{11} [GW] Potable Water Supply: Desirable/	{120} [GW] Aesthetics	{13} [GW] Agriculture and irrigation	{14} [GW] Agriculture and irrigation (stock	{17} [GW] Industrial and commercial	{18} [GW] Buildings and Structures	Based Recreation (Primary Contact	{21} [GW] Vapour			
alyte	Units EQL	Species	Acceptable		(irrigation)	watering)			Recreation)				
Styrene	μg/L 1		30	4							<1	<1	<1
als	P9' '		- 55	•									
Arsenic (Filtered)	mg/L 0.001	0.042#12	0.01		0.1*11	0.5			0.05 ^{#1}		0.002	0.002	0.00
Beryllium (Filtered)	mg/L 0.001	0.00013 ^{#13}	0.06		0.1 ^{#11}						<0.001	<0.001	<0.0
Boron (Filtered)	mg/L 0.05	0.68	4		0.5 ^{#11}	5			1#1		0.2	0.23	0.1
Cadmium (Filtered)	mg/L 0.0002	0.0004#14	0.002		0.01#11	0.01			0.005 ^{#1}		<0.0002	<0.0002	<0.00
Chromium (hexavalent) Cobalt (Filtered)	mg/L 0.005 mg/L 0.001	0.006	0.05		#11	1					<0.005	<0.005 <0.001	<0.0
Copper (Filtered)	mg/L 0.001	0.0014 ^{#3} 0.0018	2	1	0.05 ^{#11} 0.2 ^{#11}	0.4			10 ^{#9}		0.002	0.006	0.0
Manganese (Filtered)	mg/L 0.005	2.5	0.5	0.1	2 ^{#11}	0.4	0.02		1 ^{#9}		0.068	0.014	0.0
Mercury (Filtered)	mg/L 0.0001	0.00005 ^{#15}	0.001		0.002 ^{#11}	0.002			0.001 ^{#1}		<0.0001	<0.0001	<0.00
Nickel (Filtered)	mg/L 0.001	0.013	0.02		0.2 ^{#11}	1			0.1 ^{#1}		0.006	0.012	0.00
Selenium (Filtered)	mg/L 0.001	0.005 ^{#16}	0.01		0.02 ^{#11}	0.02			0.01 ^{#1}		< 0.001	0.001	<0.0
Zinc (Filtered)	mg/L 0.005	0.015		3	2#11	20			5 ^{#1}		0.041	0.085	0.0
anochlorine Pesticides													
4,4-DDE	μg/L 0.1										<0.1	<0.1	<0.
a-BHC	μg/L 0.1	ue							ш,		<0.1	<0.1	<0.
Aldrin	μg/L 0.1	0.001 ^{#5}	0.0			1			1 ^{#1}		<0.1	<0.1	<0
Aldrin + Dieldrin	μg/L 0.1		0.3								<0.1	<0.1	<0
o-BHC chlordane	μg/L 0.1	0.00#R	2			6			6 ^{#1}		<0.1	<0.1	<0
chlordane d-BHC	μg/L 1 μg/L 0.1	0.03 ^{#6}	۷			6			6" '		<0.1	<1	<0
DDD	μg/L 0.1										<0.1	<0.1	<0
DDT	μg/L 0.1 μg/L 0.1	0.006#6	9			3			3 ^{#1}		<0.1	<0.1	<0
DDT+DDE+DDD	μg/L 0.1	0.006	Ŭ			•			ა		<0.1	<0.1	<0
Dieldrin	μg/L 0.1	0.01#5				1			1 ^{#1}		<0.1	<0.1	<0
Endosulfan I	μg/L 0.1	0.0002 ^{#5}				*			•		<0.1	<0.1	<0
Endosulfan II	μg/L 0.1	0.007 ^{#5}									<0.1	<0.1	<0
Endosulfan sulphate	μg/L 0.1										<0.1	<0.1	<0
Endrin	μg/L 0.1	0.01#6				1			1 ^{#1}		<0.1	<0.1	<0
ndrin aldehyde	μg/L 0.1										<0.1	<0.1	<0
Endrin ketone	μg/L 0.1										<0.1	<0.1	<0
g-BHC (Lindane)	μg/L 0.1	0.4	10			10			10 ^{#1}		<0.1	<0.1	<0
Heptachlor	μg/L 0.1	0.01 ^{#6}	0.3			3			3 ^{#1}		<0.1	<0.1	<0
Heptachlor epoxide	μg/L 0.1										<0.1	<0.1	<0
Methoxychlor	μg/L 0.1	0.005#5	300								<0.1	<0.1	<0.
Toxaphene anophosphorous Pesticides	mg/L 0.01	0.0001#6									<0.01	<0.01	<0.0
Azinophos methyl	μg/L 2	0.01#7	30			10			100 ^{#9}		<2	<2	<,
Bolstar (Sulprofos)	μg/L 2	0.01"	10			20			20#1		<2	<2	<
Chlorfenvinphos	μg/L 2		2			10			100 ^{#9}		<2	<2	<
Chlorpyrifos	μg/L 20	0.00004#6	10			2			2 ^{#1}		<20	<20	<2
Chlorpyrifos-methyl	mg/L 0.002	0.00004									<0.002	<0.002	<0.0
Coumaphos	μg/L 20										<20	<20	<2
Demeton-O	μg/L 2										<2	<2	<,
Demeton-S	μg/L 20	0.04 ^{#3}									<20	<20	<2
Diazinon	μg/L 2	0.2	4			10			10 ^{#1}		<2	<2	<'
Dichlorvos	μg/L 2		5			20			200 ^{#9}		<2	<2	<,
Dimethoate	μg/L 2	0.2	7			100			1000 ^{#9}		<2	<2	<
Disulfoton	μg/L 2		4			6			6 ^{#1}		<2	<2	<
Ethion	μg/L 2		4	-	-	6			6 ^{#1}		<2	<2	<
Ethoprop	μg/L 2		1			1			1#1		<2	<2	<
Fenitrothion	μg/L 2	0.3	7			20			200 ^{#9}		<2	<2	<
Fensulfothion Fonthion	μg/L 2		10 7			20			200#9		<2	<2	<
Fenthion Malathion	μg/L 2	0.2				100			4000#9		<2 <2	<2 <2	<
vialatrilon Merphos	μg/L 2 mg/L 0.002	0.2	70			100			1000 ^{#9}		<0.002	<0.002	<0.0
Methyl parathion	μg/L 0.002		0.7			6			60 ^{#9}		<2	<2	< 0.1
Mevinphos (Phosdrin)	μg/L 2		5			6			60 ^{#9}		<2	<2	<
Monocrotophos	μg/L 2		2			2			20 ^{#9}		<2	<2	<
Naled (Dibrom)	μg/L 2								20		<2	<2	<
Omethoate	μg/L 2		1			0.4			4 ^{#9}		<2	<2	<
Phorate	μg/L 2										<2	<2	<
yrazophos	μg/L 2		20			1000			10000 ^{#9}		<2	<2	<
connel	μg/L 2					60			60 ^{#1}		<2	<2	<
erbufos	μg/L 2		0.9								<2	<2	<
richloronate	μg/L 2										<2	<2	<
etrachlorvinphos	mg/L 0.002		0.1								<0.002	<0.002	<0.0
enzo(b+j)fluoranthene	mg/L 0.001										<0.001	<0.001	<0.
	μg/L 3	2 ^{#3}									<3	<3	<
													<0
,4-dimethylphenol		0.08									< 0.03	< 0.03	~().
#/Phenols 2,4-dimethylphenol 2,4-dinitrophenol 2-methylphenol	mg/L 0.03 μg/L 3										<0.03	<0.03	< .
r,4-dimethylphenol r,4-dinitrophenol	mg/L 0.03												



Table R2 Summary of Analytical Results for Groundwater Samples (3 of 3)

										Sample Name 991/GW Location ID GW01 Sample Date 26/05/20	GW02	991/GW03 GW03 26/05/2020
		{10} [GW] Water Dependent Ecosystems and Species	{11} [GW] Potable Water Supply: Desirable/ Acceptable	{120} [GW] Aesthetics	{13} [GW] Agriculture and irrigation (irrigation)	{14} [GW] Agriculture and irrigation (stock watering)	{17} [GW] Industrial and commercial	{18} [GW] Buildings and Structures	{19} [GW] Water- Based Recreation (Primary Contact Recreation)	{21} [GW] Vapour Intrusion HSL A and HSL B	20/03/2020	20/03/2020
Analyte	Units EQL											
4-chloro-3-methylphenol	μg/L 10									<1		<10
4-nitrophenol	μg/L 30	58 ^{#3}								<3	<30	<30
Acenaphthene	μg/L 1									<1	<1	<1
Acenaphthylene	μg/L 1									<1	<1	<1
Anthracene	μg/L 1	0.01#5								<1	<1	<1
Benz(a)anthracene	μg/L 1									<1	<1	<1
Benzo(a) pyrene	μg/L 1	0.1 ^{#5}	0.01			0.01			0.01#1	<1	<1	<1
Benzo(g,h,i)perylene	μg/L 1									<1	<1	<1
Benzo(k)fluoranthene	μg/L 1									<1	<1	<1
Chrysene	μg/L 1									<1	<1	<1
Dibenz(a,h)anthracene	μg/L 1									<1	<1	<1
Fluoranthene	μg/L 1	1 ^{#5}								<1	<1	<1
Fluorene	μg/L 1									<1	<1	<1
Indeno(1,2,3-c,d)pyrene	μg/L 1									<1	<1	<1
Naphthalene	μg/L 1	37								<1	<1	<1
PAHs (Sum of total)	μg/L 1		0.01							<1	<1	<1
Phenanthrene	μg/L 1	0.6#5								<1	<1	<1
Phenol	μg/L 3	600								<3	<3	<3
Pyrene	μg/L 1									<1	<1	<1
Pesticides												
Parathion	μg/L 2	0.01	20			30			30#1	<2	<2	<2
Pirimiphos-methyl	mg/L 0.02		0.09			0.06			0.06 ^{#1}	<0.0		<0.02
Phenolics	3, 11								0.00			
Phenols (Total Halogenated)	mg/L 0.01									<0.0	1 <0.01	< 0.01
Phenols (Total Non Halogenated)	mg/L 0.1									<0.		<0.1
Polychlorinated Biphenyls	9,2 0.1											
Arochlor 1016	μg/L 1	0.001#5								<1	<1	<1
Arochlor 1221	μg/L 1	1 ^{#5}								<1		<1
Arochlor 1232	μg/L 1	0.3#5								<1		<1
Arochlor 1242	μg/L 1	0.3								<1		<1
Arochlor 1248	μg/L 1	0.3**								<1		<1
Arochlor 1254	μg/L 1	0.01 ^{#6}								<1		<1
Arochlor 1260	μg/L 1	0.01" ⁵								<1		<1
PCBs (Sum of total)	μg/L 1	25"				0.1			1 ^{#9}	<1		<1
Solvents	ру/с т					0.1			1""		<u> </u>	
										-4	-4	
Methyl Ethyl Ketone 4-Methyl-2-pentanone	μg/L 1									<1		<1
	μg/L 1									<1		<1
Acetone	mg/L 0.001	#2								<0.0		<0.001
Allyl chloride	mg/L 0.001	0.003#3								<0.0		<0.001
Carbon disulfide	μg/L 1	20#3								<1	<1	<1
SVOCs												
EPN	μg/L 2									<2	<2	<2
Total Petroleum Hydrocarbons (TPHs)												
C10-C16	mg/L 0.05		0.09#17						0.09 ^{#1}	<0.0		<0.05
C16-C34	mg/L 0.1		0.09 ^{#18}						0.09 ^{#1}	<0.		<0.1
C34-C40	mg/L 0.1			-						<0.	1 <0.1	<0.1
F2-NAPHTHALENE	mg/L 0.05									<u>1^{#2}</u> <0.(0.05	<0.05
C10 - C40 (Sum of total)	μg/L 100									<10	0 <100	<100
C6-C10	mg/L 0.02									<0.0	2 <0.02	<0.02

Env Stds Comments

Env Stds Comments
#1:Drinking water guideline, unadjusted on the basis of high permeability, volatility or toxicity to skin.
#2:HSL for vapour intrusion for a sand soil and a groundwater depth of 8+ m.
#3:Low reliability trigger value adopted in the absence of a high reliability one.
#4:Trigger value for m-xylene.
#5:Low reliability trigger value adopted in the absence of a high reliability one. Bioaccumulating chemical (99% species protection was adopted).
#6:Bioaccumulating chemical (99% species protection was adopted).
#7:99% species protection trigger value adopted as recommended by ANZECC 2000.
#8:Grading concentration from National Institute of Water and Atmospheric Research 2013 (criterion only available for freshwater).
#9:Drinking water guideline, adjusted to an ingestion rate of 200 mL/day as described in NHMRC (2008).
#10:Trigger value for lowland rivers in south-east Australia.
#11:Long-term trigger value.
#12:Trigger value for arsenic (V).
#13:Environmental Concern Level adopted as a low reliability trigger value.
#14:199% species protection trigger value adopted as recommended by ANZECC 2000.
#15:Table 2 of Schedule F7 SEPP - Waters of the Yarra Catchment.
#16:Bioaccumulating chemical (99% species protection was adopted).
#17:WHO (2008) Drinking Water Guideline for aromatic TRH >C10-C16.
#18:WHO (2008) Drinking Water Guideline for aromatic TRH >C16-C35.



Table R3 Summary of Analytical Results for Soil Samples – Classification Criteria (1 of 15)

					Sample Name 991/GW01_0.0 Sample Location GW01 Sample Depth 0-0.1 Monitoring Round	0_0.1991/GW01_3.2 GW01 3.2-3.4	2_3.4991/GW02_0.1 GW02 0.1-0.2	1_0.2991/GW03_0.0 GW03 0-0.1	0_0.1991/GW03_3.0_3 GW03 3-3.1	991/SB01_0.0_0. SB01 0-0.1	.1 991/SB02_0.0_0 SB02 0-0.1	1 991/SB02_0.4_0.9 SB02 0.4-0.5	5 991/SB03_0.0_0. SB03 0-0.1	.1 991/SB03_0.4_0 SB03 0.4-0.5	0.5 991/SB04_0.0_0 SB04 0-0.1	991/SB05_0.2_0 SB05 0.2-0.3	991/SB05_0.3_0.4 SB05 0.3-0.4	.4 991/SB0 SB06 0.1-0.2
		EPAVic Cat B	EPAVic Cat C	EPAVic Fill Upper	SampleComments FILL Sample Date 19/05/2020	NAT 19/05/2020	FILL 19/05/2020	FILL 19/05/2020	NAT 19/05/2020	FILL 20/05/2020	FILL 20/05/2020	NAT 20/05/2020	FILL 20/05/2020	NAT 20/05/2020	FILL 20/05/2020	FILL 20/05/2020	NAT 20/05/2020	FILL 20/05/20
te	U-1- 501	Upper Limit (TC2)	Upper Limit (TC1)	Limit (TC0)	Leached x 20													
e	Units EQI	-																
ro(a)pyrene TEQ calc (LOR)	mg/kg 0.5				-	1.2	-	-	1.2	13	46	1.6	1.4	1.2	1.2	1.2	1.2	
o(a)pyrene TEQ calc (Zero)	mg/kg 0.5				-	<0.5	-	-	<0.5	13	46	1	0.9	<0.5	<0.5	<0.5	<0.5	
of test sample	meq/100g 0.05				27 39	-	- 44	19	-	29	-	-	-	-	-	31 51		
or test sumple	9				55					25						01		
nochlorine pesticides EPAVic	mg/kg			1	-	-	-	-	-	-	-	-	-	-	-	-	<1	
organochlorine pesticides EPAVic	mg/kg	50	10		-	-	-	=	-	-	-	-	-	-	-	-	<0.75	
PA IWRG 621 OCP (Total)* PA IWRG 621 Other OCP (Total)*	mg/kg 0.03 mg/kg 0.03				-		<u>-</u>	-	-	-	0.14 <0.1		<0.1 <0.1			<u>-</u>	<0.1 <0.1	
lic Aromatic Hydrocarbons (PAHs)	ilig/kg 0.00				-						~0.1	-	~0.1				~0.1	
ylic aromatic hydrocarbons EPAVic	mg/kg			20	-	-	-	-	-	102.3	-	7.25	-	<7.5	<7.5	<7.5	<7.5	
ols (non-halogenated) EPAVic ols(halogenated) EPAVic	mg/kg mg/kg	2200 320	560 10	60	280 -	-	-	-	-		-		-	-	-	-	<37.2 <5.5	
DIS(Halogerlated) EFAVIC	IIIg/kg	320	10	'	40 -	-	-	-	-	-	-	-	-	-	-	-	< 5.5	
lohexyl-4.6-dinitrophenol	mg/kg 5				-	-	-	-	-	-	<20	-	<20	-	-	-	<20	
PA IWRG 621 CHC (Total)* PA IWRG 621 Other CHC (Total)*	mg/kg 0.5				-	-	-	-	-	-	<0.5	-	<0.5	-	-	-	<0.5	
Organic Compounds - U	mg/kg 0.5				-	-	-	-	-	-	<0.5	-	<0.5	-	-	-	<0.5	
of monocyclic aromatic hydrocarbons	mg/kg 0.2				-	-	-	-	-	-	-	-	-	-	-	-	-	
of other chlorinated hydrocarbons	mg/kg 0.01				-	-	-	-	-	-	-	-	-	-	-	-	-	
of volatile chlorinated hydrocarbons	mg/kg 0.01				-	-	-	-	-	-	-	-	=	=	-	-	-	
s Comment	Comment				1		1		-	1		-	-	-		1	-	
- Comment	Comment				1		1		-	1		-	-	-		1		
estos fibres	Comment				1	-	1	-	-	1	-	-	-	-	-	1	-	
estos from ACM in Soil	%w/w				0	-	0		-	0	-	-	-	-	-	0	-	
estos from FA & AF in Soil Comment	%w/w Comment				0	-	0	-	-	0	-	-	-	-	-	0	-	
nic Fibres - Comment	Comment				1	-	1	-	-	1 1	-		-	-		1		
ACM	g				0	-	0	-	-	0	-	-	-	-	-	0	-	
; AF	g				0	-	0	-	-	0	-	-	-	-	-	0	-	
s Asbestos in ACM	g				0	-	0	_	-	0	-	-	-	-	-	0	-	
s Asbestos in AF s Asbestos in FA	g 				0	-	0	-	-	0	-	-	-	-	-	0	-	
ss Asbestos in FA ss Asbestos in FA & AF	g g				0	-	0	-	-	0	-		-	-		0		
ss FA	g				0	-	0	-	-	0	-	-	-	-	-	0	-	
pirable Fibres - Comment	Comment				0	-	1	-	-	1	-	-	-	-	-	1	-	
thetic Fibres - Comment	Comment				1	-	1		-	1	-	-	-	-	-	1	-	
zene	mg/kg 0.1	16	4	1	2 -	<0.1	-	_	<0.1	<0.1	<0.1	<0.1	<0.1	<0.1	<0.1	<0.1	<0.1	
/lbenzene	mg/kg 0.1		-		-	<0.1			<0.1	<0.1	<0.1	<0.1	<0.1	<0.1	<0.1	<0.1	<0.1	
uene	mg/kg 0.1				-	<0.1	-	-	<0.1	<0.1	<0.1	<0.1	<0.1	<0.1	<0.1	<0.1	<0.1	
ne (m & p)	mg/kg 0.2				-	<0.2	-	=	<0.2	<0.2	<0.2	<0.2	<0.2	<0.2	<0.2	<0.2	<0.2	
ne (o) ne Total	mg/kg 0.1 mg/kg 0.3				-	<0.1	-	-	<0.1 <0.3	<0.1 <0.3	<0.1	<0.1 <0.3	<0.1 <0.3	<0.1	<0.1 <0.3	<0.1 <0.3	<0.1 <0.3	
C10 less BTEX (F1)	mg/kg 0.3 mg/kg 20				-	<20	-	-	<20	<20	<20	<20	<20	<20	<20	<20	<20	
nated Hydrocarbons																		
orinated hydrocarbons EPAVic	mg/kg			1	-	-	-	-	-	-	-	-	-	-	-	-	<8.5	
er chlorinated hydrocarbons EPAVic	mg/kg	50	10		•	-	-	-	-	-	-	-	-	-	-	-	<7.5	
1,2-tetrachloroethane 1-trichloroethane	mg/kg 0.01 mg/kg 0.01				-	-	-	-	-		<0.5 <0.5		<0.5 <0.5	-	<u>-</u>	-	<0.5 <0.5	
t,2-tetrachloroethane	mg/kg 0.02				-				-		<0.5		<0.5	-			<0.5	
2-trichloroethane	mg/kg 0.04				-	-	-	-	-	-	<0.5	-	<0.5	-	-	-	<0.5	
dichloroethane	mg/kg 0.5				-	-	-	-	-	-	<0.5	-	<0.5	-	-	-	<0.5	
dichloroethene 3-trichloropropane	mg/kg 0.01 mg/kg 0.5				-	-	-	-	-		<0.5 <0.5	-	<0.5 <0.5			-	<0.5 <0.5	
dichloroethane	mg/kg 0.02				-					-	<0.5		<0.5	-	-	-	<0.5	
dichloropropane	mg/kg 0.5				-	-	-	-	-	-	<0.5	-	<0.5	-	-	-	<0.5	
dichloropropane	mg/kg 0.5				-	-	-	-	-	-	<0.5	-	<0.5	-	-	-	<0.5	
nochloromethane nodichloromethane	mg/kg 0.5 mg/kg 0.5					-	-	-	-		<0.5 <0.5		<0.5 <0.5		<u> </u>	-	<0.5 <0.5	
noform	mg/kg 0.5 mg/kg 0.5				-		-		-	-	<0.5		<0.5	-		-	<0.5	
IOIOIIII	mg/kg 0.01				-	-	-	-	-	-	<0.5	-	<0.5	-	-	-	<0.5	
oon tetrachloride					-	-	-	-	-	-	<0.5	-	<0.5	-	-	-	<0.5	
on tetrachloride rodibromomethane	mg/kg 0.5				-	-			-	-	<0.5 <0.5	-	<0.5 <0.5	-	-	-	<0.5 <0.5	
on tetrachloride odibromomethane oethane	mg/kg 0.5						-	-	-	-	<0.5		<0.5	-		-	<0.5	
on tetrachloride odibromomethane oethane oform	mg/kg 0.5 mg/kg 0.02						-	-										
on tetrachloride odibromomethane oethane oform omethane	mg/kg 0.5	2					-	-	-	-	<0.5	-	<0.5	-	-	-	<0.5	
on tetrachloride odibromomethane oethane oform omethane 2-dichloroethene 3-dichloropropene	mg/kg 0.5 mg/kg 0.02 mg/kg 0.5 mg/kg 0.01 mg/kg 0.5				-	-				-	<0.5	-	<0.5 <0.5				<0.5 <0.5	
on tetrachloride odibromomethane oethane oform omethane 2-dichloroethene 3-dichloropropene momethane	mg/kg 0.5 mg/kg 0.02 mg/kg 0.5 mg/kg 0.01 mg/kg 0.5 mg/kg 0.5				- - - -	- - -	- - -	- - -	- - -	-	<0.5 <0.5	-	<0.5 <0.5 <0.5	- - -	- - -	- - -	<0.5 <0.5 <0.5	
on tetrachloride rodibromomethane rotethane roform romethane 2-dichloroethene 3-dichloropropene momethane oromethane	mg/kg 0.5 mg/kg 0.02 mg/kg 0.5 mg/kg 0.01 mg/kg 0.5 mg/kg 0.5 mg/kg 0.5	2	200		: : :	- - - -	- - -	- - -	- - -	- - -	<0.5 <0.5 <0.5	- - -	<0.5 <0.5 <0.5 <0.5	- - -	- - -	- - -	<0.5 <0.5 <0.5 <0.5	
on tetrachloride rodibromomethane rotethane roform romethane ,2-dichloroethene ,3-dichloropropene romomethane romomethane	mg/kg 0.5 mg/kg 0.02 mg/kg 0.05 mg/kg 0.5 mg/kg 0.5 mg/kg 0.5 mg/kg 0.5 mg/kg 0.4	11	2.8		- - - - 1.4 -	- - - -	- - - -	- - - -	- - - -	- - -	<0.5 <0.5 <0.5 <0.5	- - -	<0.5 <0.5 <0.5 <0.5 <0.5	- - - -	- - - -	- - - -	<0.5 <0.5 <0.5 <0.5 <0.5	
on tetrachloride rodibromomethane rotehane roform romethane ,2-dichloroethene ,3-dichloropropene omomethane loromethane loromethane loromethane loromethane	mg/kg 0.5 mg/kg 0.02 mg/kg 0.02 mg/kg 0.5 mg/kg 0.01 mg/kg 0.5 mg/kg 0.5 mg/kg 0.5 mg/kg 0.4 mg/kg 0.00 mg/kg 0.00 mg/kg 0.00	11	2.8		: : :	- - - -	- - -	- - -	- - -	- - -	<0.5 <0.5 <0.5	- - -	<0.5 <0.5 <0.5 <0.5	- - -	- - -	- - -	<0.5 <0.5 <0.5 <0.5	
on tetrachloride rodibromomethane rotehane roform romethane ,2-dichloroethene ,3-dichloropropene momethane loromethane loromethane schlorobutadiene slohorobutadiene slohoroethene schloroethene	mg/kg 0.5 mg/kg 0.02 mg/kg 0.5 mg/kg 0.5 mg/kg 0.5 mg/kg 0.5 mg/kg 0.5 mg/kg 0.4 mg/kg 0.02	11	2.8		- - - - 1.4 -	- - - - - -	- - - -		- - - - -	- - - -	<0.5 <0.5 <0.5 <0.5 <0.5 <0.5 <0.5 <0.5	- - - -	<0.5 <0.5 <0.5 <0.5 <0.5 <0.5	- - - - -	- - - -	- - - - -	<0.5 <0.5 <0.5 <0.5 <0.5 <0.5	
on tetrachloride ordibromomethane oroethane oform omethane 2-dichloroethene 3-dichloropropene omomethane oromethane oromethane oromethane chlorobutadiene loroethene -1,2-dichloroethene -1,3-dichloropropene	mg/kg 0.5 mg/kg 0.02 mg/kg 0.02 mg/kg 0.5 mg/kg 0.5 mg/kg 0.5 mg/kg 0.5 mg/kg 0.5 mg/kg 0.4 mg/kg 0.04 mg/kg 0.02 mg/kg 0.02 mg/kg 0.02 mg/kg 0.02 mg/kg 0.02 mg/kg 0.02	11			1.4 -	- - - - - - - - - - - - - - - - - - -	- - - - - - - -	- - - - - - - -	- - - - - - - -		<0.5 <0.5 <0.5 <0.5 <0.5 <0.5 <0.5 <0.5	- - - - - -	<0.5 <0.5 <0.5 <0.5 <0.5 <0.5 <0.5 <0.5		- - - - - - - -	- - - - - - -	<0.5 <0.5 <0.5 <0.5 <0.5 <0.5 <0.5 <0.5	
on tetrachloride rodibromomethane rotethane roform romethane ,2-dichloroethene ,3-dichloropropene omomethane loromethane loromethane loromethane loromethane loromethane loroethene	mg/kg 0.5 mg/kg 0.02 mg/kg 0.5 mg/kg 0.5 mg/kg 0.5 mg/kg 0.5 mg/kg 0.5 mg/kg 0.4 mg/kg 0.02 mg/kg 0.02 mg/kg 0.02	11	2.8		1.4 -	- - - - - - -	- - - - - - -	- - - - - - -	- - - - - -		<0.5 <0.5 <0.5 <0.5 <0.5 <0.5 <0.5 <0.5	- - - - -	<0.5 <0.5 <0.5 <0.5 <0.5 <0.5 <0.5 <0.5	- - - - - -	- - - - - - -	- - - - - -	<0.5 <0.5 <0.5 <0.5 <0.5 <0.5 <0.5 <0.5	
on tetrachloride ordibromomethane oroethane oform omethane 2-dichloroethene 3-dichloropropene omomethane oromethane oromethane oromethane chlorobutadiene loroethene -1,2-dichloroethene -1,3-dichloropropene	mg/kg 0.5 mg/kg 0.02 mg/kg 0.02 mg/kg 0.5 mg/kg 0.5 mg/kg 0.5 mg/kg 0.5 mg/kg 0.5 mg/kg 0.5 mg/kg 0.6 mg/kg 0.0 mg/kg 0.0 mg/kg 0.0 mg/kg 0.02 mg/kg 0.02 mg/kg 0.02 mg/kg 0.02 mg/kg 0.02	11			1.4 -	- - - - - - - - - - - - - - - - - - -	- - - - - - - -	- - - - - - - -	- - - - - - -		<0.5 <0.5 <0.5 <0.5 <0.5 <0.5 <0.5 <0.5	- - - - - -	<0.5 <0.5 <0.5 <0.5 <0.5 <0.5 <0.5 <0.5		- - - - - - - -	- - - - - - -	<0.5 <0.5 <0.5 <0.5 <0.5 <0.5 <0.5 <0.5	
on tetrachloride odibromomethane oethane oform omethane 2-dichloroptropene dichloroptropene momethane oromethane oromethane orothene chlorobutadiene oroethene 1,2-dichloropthene 1,3-dichloroptropene bilorobutadiene oroethene thiorobutadiene oroethene thiorobutadiene oroethene thiorobutadiene oroethene	mg/kg 0.5 mg/kg 0.02 mg/kg 0.02 mg/kg 0.5 mg/kg 0.5 mg/kg 0.5 mg/kg 0.5 mg/kg 0.5 mg/kg 0.4 mg/kg 0.04 mg/kg 0.02 mg/kg 0.02 mg/kg 0.02 mg/kg 0.02 mg/kg 0.02 mg/kg 0.02	11 11 11 11 11 11 11 11 11 11 11 11 11			1.4 -					- - - - - - - -	<0.5 <0.5 <0.5 <0.5 <0.5 <0.5 <0.5 <0.5		<0.5 <0.5 <0.5 <0.5 <0.5 <0.5 <0.5 <0.5				<0.5 <0.5 <0.5 <0.5 <0.5 <0.5 <0.5 <0.5	
on tetrachloride odibromomethane oeethane oform omethane 2-dichloroethene 3-dichloropropene momethane oromethane oromethane	mg/kg 0.5 mg/kg 0.02 mg/kg 0.02 mg/kg 0.5 mg/kg 0.5 mg/kg 0.5 mg/kg 0.5 mg/kg 0.5 mg/kg 0.5 mg/kg 0.0 mg/kg 0.0 mg/kg 0.0 mg/kg 0.0 mg/kg 0.02 mg/kg 0.02 mg/kg 0.02 mg/kg 0.02 mg/kg 0.02 mg/kg 0.02 mg/kg 0.05 mg/kg 0.05	4.8			1.4 - - - 1.4 - - - - 0.6 -						<0.5 <0.5 <0.5 <0.5 <0.5 <0.5 <0.5 <0.5	-	<0.5 <0.5 <0.5 <0.6 <0.6 <0.5 <0.5 <0.5 <0.5 <0.5 <0.5 <0.5 <0.5				<0.5 <0.5 <0.5 <0.5 <0.5 <0.5 <0.5 <0.5	



Table R3 Summary of Analytical Results for Soil Samples – Classification Criteria (2 of 15)

										0.1991/GW03_3.0_3.1				991/SB03_0.0_0.1		5 991/SB04_0.0_0.		991/SB05_0.3_0.4	
					Sample Location GW0 Sample Depth 0-0.1		GW01 3.2-3.4	GW02 0.1-0.2	GW03 0-0.1	GW03 3-3.1	SB01 0-0.1	SB02 0-0.1	SB02 0.4-0.5	SB03 0-0.1	SB03 0.4-0.5	SB04 0-0.1	SB05 0.2-0.3	SB05 0.3-0.4	SB06 0.1-0.2
					Monitoring_Round SampleComments Sample Date 19/0		NAT 19/05/2020	FILL 19/05/2020	FILL 19/05/2020	NAT 19/05/2020	FILL 20/05/2020	FILL 20/05/2020	NAT 20/05/2020	FILL 20/05/2020	NAT 20/05/2020	FILL 20/05/2020	FILL 20/05/2020	NAT 20/05/2020	FILL 20/05/2020
		EPAVic Cat B Upper Limit (TC2)	EPAVic Cat C Upper Limit (TC1)	EPAVic Fill Upper Limit (TC0)		0/2020 I	19/03/2020	19/05/2020	19/03/2020	19/03/2020	20/03/2020	20/03/2020	20/03/2020	20/03/2020	20/03/2020	20/03/2020	20/03/2020	20/03/2020	20/03/2020
Analyte	Units EQL																		
Bromobenzene	mg/kg 0.5						-	-	-	-	-	<0.5	-	<0.5	-	-	-	<0.5	-
Chlorobenzene	mg/kg 0.02					-	-	-	-	-	-	<0.5	-	<0.5	-	-	-	<0.5	-
Hexachlorobenzene	mg/kg 0.03					-	-	-	-	-	-	< 0.05	-	< 0.05	-	-	-	< 0.05	-
Halogenated Hydrocarbons																			
1,2-dibromoethane	mg/kg 0.5					-	-	-	-	-	-	<0.5	-	<0.5	-	-	-	<0.5	-
Bromomethane	mg/kg 0.5					-	-	-	-	-	-	<0.5	-	<0.5	-	-	-	<0.5	-
Dichlorodifluoromethane	mg/kg 0.5					-	-	-	-	-	-	<0.5	-	<0.5	-	-	-	<0.5	-
Iodomethane	mg/kg 0.5					-	-	-	-	-	-	<0.5	-	<0.5	-	-	-	<0.5	-
Trichlorofluoromethane	mg/kg 0.5					-	-	-	-	-	-	<0.5	-	<0.5	-	-	-	<0.5	-
lalogenated Phenois																			
2,3,5,6-Tetrachlorophenol	mg/kg 0.03					-	-	-	-	-	-	-	-	-	-	-	-		-
2,4,5-trichlorophenol	mg/kg 0.05					-	-	-	-	-	-	<1	-	<1	-	-	-	<1	-
2,4,6-trichlorophenol	mg/kg 0.05					-	-	-	-	-	-	<1	-	<1	-	-	-	<1	-
2,4-dichlorophenol	mg/kg 0.03					-	-	-	-	-	-	<0.5	-	<0.5	-	-	-	<0.5	-
2,6-dichlorophenol	mg/kg 0.03					-		-	-	-	-	<0.5	-	<0.5	-	-	-	<0.5	-
2.3.4.5 & 2.3.4.6-Tetrachlorophenol	mg/kg 0.05					-	-	-	-	-	-	-	-	-	-	-	-	-	-
2-chlorophenol	mg/kg 0.03					-	-	-	-	-	-	<0.5	-	<0.5	-	-	-	<0.5	-
Pentachlorophenol	mg/kg 0.2					-	-	-	-	-	-	<1	-	<1	-	-	-	<1	-
tetrachlorophenols	mg/kg 10					-	-	-	-	-	-	<10	-	<10	-	-	-	<10	-
Herbicides																			
Dinoseb	mg/kg 5					-	-	-	-	-	-	<20	-	<20	-	-	-	<20	-
Inorganics																			
% Moisture	% 1					19	15	-	11	14	17	16	8.5	14	7	14	12	9.3	13
Cyanide Total	mg/kg 1	10000	2500	50	160	-	-	-	-	-	-	<5	-	<5	-	-	-	<5	-
Fluoride	mg/kg 40	40000	10000	450	3000	-	-	-	-	-	-	<100	-	<100	-	-	-	<100	-
Moisture Content (dried @ 103°C)	% 1					-	-	-	-	-	-		-	-	-	-	-	-	-
pH (aqueous extract) MAH	pH_Units 0.1					-	-	-	-	-	-	7.4	-	9.3	-	-	-	8.9	-
		240	70	7							-0.0		40.C		<0.6	-0.0	10.0	<1.1	40.C
Monocylic aromatic hydrocarbons EPAVic	mg/kg	240	70	- 1		-	-	-	-	-	<0.6	-	<0.6	-		<0.6	<0.6		<0.6
1,2,4-trimethylbenzene	mg/kg 0.5					-	-	-	-	-	-	<0.5	-	<0.5	-	-	-	<0.5	-
Total MAH	mg/kg 0.5					-	-	-	-	-	-	<0.5	-	<0.5	-	-	-	<0.5	-
1,3,5-trimethylbenzene	mg/kg 0.5					-	-	-	-	-	-	<0.5	-	<0.5	-	-	-	<0.5	-
Isopropylbenzene	mg/kg 0.5					-	-	-	-	-	-	<0.5	-	<0.5	-	-	-	<0.5	-
Styrene	mg/kg 0.5								-	-	-	<0.5	-	<0.5	-	-	-	<0.5	-
Metals	// 0	2000	500	20	14		7			2.0	40	9.2	13	7	2.5				0.0
Arsenic Barium	mg/kg 2	2000	500	20	14	-	/	-	_	2.9	16						-0	2.2	
Beryllium	mg/kg 10 mg/kg 1															5.5	<2	2.2	8.8
						-	-	-	-	-	-	-	-	-	-	-	-	-	-
Codmium		400	100	2	4	-	-	-	-	-	-	-	-	-	-	-	-	-	-
Cadmium Chromium (hovayalent)	mg/kg 0.4		100	3	4	-	<0.4	-	-	- <0.4	0.5	- - 0.7	<0.4	- - <0.4	<0.4	- <0.4	<0.4	- - <0.4	- - <0.4
Chromium (hexavalent)	mg/kg 0.4 mg/kg 0.5		100 500	3	4 100	- -	- <0.4 -	- - -	- - -	- <0.4 -	- 0.5 -	- 0.7 <1	- - <0.4	- - <0.4 <1	- - <0.4 -	- - <0.4 -	<0.4	- - <0.4 <1	- - <0.4
Chromium (hexavalent) Chromium (III+VI)	mg/kg 0.4 mg/kg 0.5 mg/kg 2					- - -	- <0.4 - 89	- - -	- - -	- <0.4 - 21	- 0.5 - 16	- - 0.7 <1	- - <0.4 - 6.8	- <0.4 <1 21	- - <0.4 - <5	- <0.4 - 18	- - <0.4 - 23	- <0.4 <1 8.7	- - <0.4 - 11
Chromium (hexavalent) Chromium (III+VI) Cobalt	mg/kg 0.4 mg/kg 0.5 mg/kg 2 mg/kg 2	2000	500	1	100	- - - -	- <0.4 - 89 -	- - -	- - - -	- <0.4 - 21 -	- 0.5 - 16 -	- 0.7 <1 17	- <0.4 - 6.8	- - <0.4 <1 21	- <0.4 - <5 -	- - <0.4 - 18 -	- - <0.4 - 23 -	- <0.4 <1 8.7	- - <0.4 - 11
Chromium (hexavalent) Chromium (III+VI) Cobalt Copper	mg/kg 0.4 mg/kg 0.5 mg/kg 2 mg/kg 2 mg/kg 5	2000	500	100	100 4000	- - - -	- <0.4 - 89 - <5	-	- - - - -	- <0.4 - 21 - <5	- 0.5 - 16 - 95	- 0.7 <1 17 -	- - <0.4 - 6.8 - 12	- <0.4 <1 21 - 23	- <0.4 - <5 - <5	- <0.4 - 18 -	- <0.4 - 23 - 33	- <0.4 <1 8.7 - 14	- <0.4 - 11 - 39
Chromium (hexavalent) Chromium (III+VI) Cobalt Copper Lead	mg/kg 0.4 mg/kg 0.5 mg/kg 2 mg/kg 2 mg/kg 5 mg/kg 5	2000	500	1	100		- <0.4 - 89 -	- - - - -	- - - - - -	- <0.4 - 21 - <5 6.4	- 0.5 - 16 - 95	- 0.7 <1 17	- <0.4 - 6.8	- <0.4 <1 21 - 23	- <0.4 - <5 - <5 21	- <0.4 - 18 - 19 23	- <0.4 - 23 - 33 <5	- <0.4 <1 8.7	- - <0.4 - 11
Chromium (hexavalent) Chromium (III+VI) Cobalt Copper Lead Manganese	mg/kg 0.4 mg/kg 0.5 mg/kg 2 mg/kg 2 mg/kg 5 mg/kg 5 mg/kg 5	2000 20000 6000	5000 5000 1500	100	100 4000		- <0.4 - 89 - <5 6.6	- - - - - -	- - - - -	- <0.4 - 21 - <5 6.4	- 0.5 - 16 - 95 1500	- 0.7 <1 17 - 180	- <0.4 - 6.8 - 12 120	- <0.4 <1 21 - 23 120	- <0.4 - <5 - <5 21	- <0.4 - 18 - 19 23			- <0.4 - 11 - 39 530
Chromium (hexavalent) Chromium (III+VI) Cobalt Copper Lead Manganese Mercury	mg/kg 0.4 mg/kg 0.5 mg/kg 2 mg/kg 2 mg/kg 5 mg/kg 5 mg/kg 5 mg/kg 0.1	2000 20000 6000	500 5000 1500 75	1 100 300	100 4000 20 2	- - - - - -	- <0.4 - 89 - <5 6.6 - <0.1	- - - - - - -			- 0.5 - 16 - 95 1500 - 1.6	- 0.7 <1 17 - 180 1900		- <0.4 <1 21 - 23 120 - <0.1	<pre> <0.4 - <5 - <5 - <5 - <5 - <1 - </pre>	- <0.4 - 18 - 19 23 - <0.1	- <0.4 - 23 - 33 - <5 - <0.1		
Chromium (hexavalent) Chromium (III+VI) Cobalt Copper Lead Manganese Mercury Molybdenum	mg/kg 0.4 mg/kg 0.5 mg/kg 2 mg/kg 2 mg/kg 5 mg/kg 5 mg/kg 5 mg/kg 0.1 mg/kg 0.1	2000 20000 6000 300 4000	500 5000 1500 75 1000	1 100 300 1 40	4000 20 2 100	- - - - - - -	- <0.4 - 89 - <5 6.6 - <0.1	- - - - - - - - -		- <0.4 - 21 - <5 6.4 - <0.1	- 0.5 - 16 - 95 1500 - 1.6	- 0.7 <1 17 - 180 1900 - 0.7 <5			<pre> <0.4 <5 <5 21 <0.1 </pre>	- -0.4 - 18 - 19 23 - - -0.1			
Chromium (hexavalent) Chromium (III+VI) Cobalt Copper Lead Manganese Mercury Molybdenum Nickel	mg/kg 0.4 mg/kg 0.5 mg/kg 2 mg/kg 2 mg/kg 5 mg/kg 5 mg/kg 5 mg/kg 0.1 mg/kg 0.1	2000 20000 6000 300 4000 12000	500 5000 1500 75 1000 3000	1 100 300 1 40 60	4000 20 2 100 40	-	- <0.4 - 89 - <5 6.6 - <0.1 -	- - - - - - - - - -		- <0.4 - 21 - <5 6.4 - <0.1 - 7.5	- 0.5 - 16 - 95 1500 - 1.6 - 16	- 0.7 <1 17 - 180 1900 - 0.7 <5 21			<pre> <0.4 <5 <5 <5 21 <0.1 <5 </pre>	- <0.4 - 18 - 19 23 - <0.1			
Chromium (hexavalent) Chromium (III+VI) Cobalt Copper Lead Manganese Mercury Molybdenum Nickel Selenium	mg/kg 0.4 mg/kg 0.5 mg/kg 2 mg/kg 2 mg/kg 5 mg/kg 5 mg/kg 5 mg/kg 0.1 mg/kg 0.1 mg/kg 2 mg/kg 2 mg/kg 2	2000 20000 6000 300 4000 12000 200	500 5000 1500 75 1000 3000 50	1 100 300 1 40 60 10	4000 20 2 100	- - - - - - -	- <0.4 - 89 - <5 6.6 - <0.1	- - - - - - - - -		- <0.4 - 21 - <5 6.4 - <0.1	- 0.5 - 16 - 95 1500 - 1.6	- 0.7 <1 17 - 180 1900 - 0.7 <5 21		- <0.4 <1 21 - 23 120 - <0.1 <55 52 <2	<pre> <0.4 <5 <5 21 <0.1 </pre>	- -0.4 - 18 - 19 23 - - -0.1			
Chromium (hexavalent) Chromium (III+VI) Cobalt Copper Lead Manganese Mercury Molybdenum Nickel Selenium Silver	mg/kg 0.4 mg/kg 0.5 mg/kg 2 mg/kg 2 mg/kg 5 mg/kg 5 mg/kg 5 mg/kg 0.1 mg/kg 2 mg/kg 2 mg/kg 0.2 mg/kg 2	2000 20000 6000 300 4000 12000	500 5000 1500 75 1000 3000 50 180	1 100 300 1 40 60 10	4000 20 2 100 40		- <0.4 - 89 - <5 6.6 - <0.1 - 19			- <0.4 - 21 - <5 6.4 - <0.1 - 7.5	- 0.5 - 16 - 95 1500 - 1.6 - 16	- 0.7 <1 17 - 180 1900 - 0.7 <5 21 <2 0.4			<0.4 - <5 - <5 21 - <0.1 - <5 <5			- <0.4 <1 8.7 - 14 63 - <0.1 <5 34 <2 <0.2 <0.2	<0.4 111 - 39 - 530 0.5 - 19
Chromium (hexavalent) Chromium (III+VI) Cobalt Copper Lead Manganese Mercury Molybdenum Nickel Selenium Silver	mg/kg 0.4 mg/kg 0.5 mg/kg 2 mg/kg 2 mg/kg 5 mg/kg 5 mg/kg 5 mg/kg 0.1 mg/kg 0.1 mg/kg 2 mg/kg 0.2 mg/kg 2 mg/kg 2 mg/kg 2 mg/kg 15	2000 20000 6000 300 4000 12000 200 720	500 5000 1500 75 1000 3000 50	1 100 300 1 40 60 10	4000 20 2 100 40		- <0.4 - 89 - <5 6.6 - <0.1 - 19			- <0.4 - 21 <5 - 6.4 <0.1 <7.5	- 0.5 - 16 - 95 1500 - 1.6 - 16 					- <0.4 - 18 - 19 23 - <0.1 - 31			<0.4 111 - 39 530 0.5 - 19
Chromium (hexavalent) Chromium (III+VI) Cobalt Copper Lead Manganese Mercury Molybdenum Nickel Selenium Silver Tin Vanadium	mg/kg 0.4 mg/kg 0.5 mg/kg 2 mg/kg 2 mg/kg 5 mg/kg 5 mg/kg 5 mg/kg 0.1 mg/kg 0.1 mg/kg 2 mg/kg 2 mg/kg 2 mg/kg 0.2 mg/kg 5 mg/kg 5	2000 20000 6000 300 4000 12000 200 720	500 5000 1500 75 1000 3000 50 180 500	1 100 300 1 40 60 10 10 50	100 4000 20 2 100 40 20 200		<0.4			- <0.4 - 21 - <5 - 6.4 - <0.1 - <5 - <0.1 - < < < < < < < <	- 0.5 - 16 - 95 1500 - 1.6 - 16 	- 0.7 <1 17 - 180 1900 - 0.7 <5 21 <2 0.4 29			<0.4				
Chromium (hexavalent) Chromium (III+VI) Cobalt Copper Lead Manganese Mercury Molybdenum Nickel Selenium Silver Tin Vanadium Zinc	mg/kg 0.4 mg/kg 0.5 mg/kg 2 mg/kg 2 mg/kg 5 mg/kg 5 mg/kg 5 mg/kg 0.1 mg/kg 0.1 mg/kg 2 mg/kg 0.2 mg/kg 2 mg/kg 2 mg/kg 2 mg/kg 15	2000 20000 6000 300 4000 12000 200 720	500 5000 1500 75 1000 3000 50 180	1 100 300 1 40 60 10	4000 20 2 100 40		- <0.4 - 89 - <5 6.6 - <0.1 - 19			- <0.4 - 21 <5 - 6.4 <0.1 <7.5	- 0.5 - 16 - 95 1500 - 1.6 - 16 					- <0.4 - 18 - 19 23 - <0.1 - 31			<0.4 111 - 39 530 0.5 - 19
Chromium (hexavalent) Chromium (III+VI) Cobalt Copper Lead Manganese Mercury Molybdenum Nickel Selenium Silver Tin Vanadium Zinc Drganochlorine Pesticides	mg/kg 0.4 mg/kg 0.5 mg/kg 2 mg/kg 2 mg/kg 5 mg/kg 5 mg/kg 5 mg/kg 0.1 mg/kg 2 mg/kg 5 mg/kg 5 mg/kg 5	2000 20000 6000 300 4000 12000 200 720 140000	500 5000 1500 75 1000 3000 50 180 500	1 100 300 1 40 60 10 10 50	100 4000 20 2 100 40 20 200		- <0.4 - 89 - <5 6.6 - <0.1 - 19 18			- <0.4 - 21 - <5 6.4 - <0.1 - 7.5 	- 0.5 - 16 - 95 1500 - 1.6 16 940				<pre> <0.4 <5 <5 21 <0.1 <5 <16</pre>		- <0.4 - 23 - 33 - 45 - <0.1 - 110 60		
Chromium (hexavalent) Chromium (III+VI) Cobalt Copper Lead Manganese Mercury Molybdenum Nickel Selenium Silver Tin Vanadium Zinc Dorganochlorine Pesticides 4,4-DDE	mg/kg 0.4 mg/kg 0.5 mg/kg 2 mg/kg 2 mg/kg 5 mg/kg 5 mg/kg 5 mg/kg 0.1 mg/kg 0.1 mg/kg 2 mg/kg 2 mg/kg 2 mg/kg 5 mg/kg 0.2	2000 20000 6000 300 4000 12000 200 720 140000	500 5000 1500 75 1000 3000 50 180 500	1 100 300 1 40 60 10 10 50	100 4000 20 2 100 40 20 200		- <0.4 - 89 - <5 6.6 - <0.1 - 19 18			- <0.4 - 21 - 35 - 6.4 - 37.5 - 37.5 - 39.3	- 0.5 - 16 - 95 1500 - 1.6 - 16 940								
Chromium (hexavalent) Chromium (III+VI) Cobalt Copper Lead Manganese Mercury Molybdenum Nickel Selenium Silver Tin Vanadium Zinc Organochlorine Pesticides 4,4-DDE a-BHC	mg/kg 0.4 mg/kg 0.5 mg/kg 2 mg/kg 2 mg/kg 5 mg/kg 5 mg/kg 5 mg/kg 0.1 mg/kg 0.1 mg/kg 0.2 mg/kg 2 mg/kg 2 mg/kg 5 mg/kg 5	2000 20000 6000 300 4000 12000 200 720 140000	500 5000 1500 75 1000 3000 50 180 500	1 100 300 1 40 60 10 10 50	100 4000 20 2 100 40 20 200		- <0.4 89 <5 - 6.6 <0.1 - 19 18			- <0.4 - 21 - <5 - 6.4 <0.1 - 7.5 9.3	- 0.5 - 16 - 95 1500 - 1.6 16 940	- 0.7 <1 17 - 180 1900 - 0.7 <5 21 <2 0.4 29 - 850			<pre></pre>				
Chromium (hexavalent) Chromium (III+VI) Chromium (III+VI) Cobalt Copper Lead Manganese Mercury Molybdenum Nickel Selenium Silver Tin Vanadium Zinc Organochlorine Pesticides 4,4-DDE a-BHC Aldrin	mg/kg 0.4 mg/kg 0.5 mg/kg 2 mg/kg 2 mg/kg 5 mg/kg 5 mg/kg 5 mg/kg 0.1 mg/kg 0.1 mg/kg 2 mg/kg 0.2 mg/kg 2 mg/kg 5 mg/kg 5 mg/kg 5 mg/kg 5 mg/kg 5 mg/kg 5 mg/kg 0.2 mg/kg 5	2000 20000 6000 300 4000 12000 200 720 140000	500 5000 1500 75 1000 3000 50 180 500 35000	1 100 300 1 40 60 10 10 50	100 4000 20 2 100 40 20 200 6000		- <0.4 89 <5 - 6.6 <0.1 - 19 18			- <0.4 - 21 - <5 6.4 - - <0.1 - - - 9.3	- 0.5 - 16 - 95 1500 - 1.6 16 940				<pre> <0.4 <55 <5 21 <0.1 <55 16</pre>				
Chromium (hexavalent) Chromium (III+VI) Cropper Lead Manganese Mercury Molybdenum Nickel Selenium Silver Tin Vanadium Zinc Organochlorine Pesticides 4,4-DDE a-BHC Aldrin Aldrin + Dieldrin	mg/kg 0.4 mg/kg 0.5 mg/kg 2 mg/kg 2 mg/kg 5 mg/kg 5 mg/kg 5 mg/kg 0.1 mg/kg 0.1 mg/kg 2 mg/kg 2 mg/kg 2 mg/kg 5 mg/kg 5 mg/kg 5 mg/kg 5 mg/kg 5 mg/kg 0.03 mg/kg 0.03 mg/kg 0.03	2000 20000 6000 300 4000 12000 200 720 140000	500 5000 1500 75 1000 3000 50 180 500	1 100 300 1 40 60 10 10 50	100 4000 20 2 100 40 20 200		- <0.4 - 89 - <5 6.6 - <0.1 - 19 18			- <0.4 - 21 - 21 - <5 - 6.4 <0.1 7.5 9.3	- 0.5 - 16 - 95 1500 - 1.6 16								
Chromium (hexavalent) Chromium (III+VI) Cobalt Copper Lead Manganese Mercury Molybdenum Nickel Selenium Silver Tin Vanadium Zinc Organochlorine Pesticides 4,4-DDE a-BHC Aldrin + Dieldrin b-BHC	mg/kg 0.4 mg/kg 0.5 mg/kg 2 mg/kg 2 mg/kg 5 mg/kg 5 mg/kg 5 mg/kg 0.1 mg/kg 0.1 mg/kg 0.2 mg/kg 0.2 mg/kg 0.2 mg/kg 5 mg/kg 0.2 mg/kg 0.2 mg/kg 0.03	2000 20000 6000 300 4000 12000 200 720 140000	500 5000 1500 75 1000 3000 50 180 500 35000	1 100 300 1 40 60 10 10 50	100 4000 20 2 100 40 20 200 6000		<pre></pre>			- <0.4 - 21 <5 - 6.4 <0.1 - 7.5	- 0.5 - 16 - 95 1500 - 1.6 - 16 940								
Chromium (hexavalent) Chromium (III+VI) Chromium (III+VI) Cobalt Copper Lead Manganese Mercury Molybdenum Nickel Selenium Silver Tin Vanadium Zinc Organochlorine Pesticides 4,4-DDE a-BHC Aldrin Aldrin + Dieldrin b-BHC chlordane	mg/kg 0.4 mg/kg 0.5 mg/kg 2 mg/kg 2 mg/kg 5 mg/kg 5 mg/kg 5 mg/kg 0.1 mg/kg 0.1 mg/kg 0.2 mg/kg 2 mg/kg 2 mg/kg 5 mg/kg 5 mg/kg 5 mg/kg 5 mg/kg 0.2 mg/kg 5 mg/kg 0.2 mg/kg 0.2 mg/kg 0.03	2000 20000 6000 300 4000 12000 200 720 140000	500 5000 1500 75 1000 3000 50 180 500 35000	1 100 300 1 40 60 10 10 50	100 4000 20 2 100 40 20 200 6000		- <0.4 89 <5 - 6.6 <0.1 - 19 18			- <0.4 - 21 - <5 - 6.4 <0.1 - 7.5 9.3	- 0.5 - 16 - 95 1500 - 1.6 16	- 0.7 <1 17 - 180 1900 - 0.7 <5 21 <2 0.4 29 - 850 <0.05 <0.05 <0.05 <0.05 <0.05 <0.05							
Chromium (hexavalent) Chromium (III+VI) Cobalt Copper Lead Manganese Mercury Molybdenum Nikkel Selenium Silver Tin Vanadium Zinc Drganochlorine Pesticides 4,4-DDE a-BHC Aldrin Aldrin + Dieldrin b-BHC chlordane Chlordane Chlordane Chordane	mg/kg 0.4 mg/kg 0.5 mg/kg 2 mg/kg 2 mg/kg 5 mg/kg 5 mg/kg 0.1 mg/kg 0.1 mg/kg 0.2 mg/kg 0.2 mg/kg 2 mg/kg 2 mg/kg 5 mg/kg 0.2 mg/kg 5 mg/kg 0.2 mg/kg 0.2 mg/kg 0.03	2000 20000 6000 300 4000 12000 200 720 140000 4.8	500 5000 1500 75 1000 3000 50 180 500 35000	1 100 300 1 40 60 10 10 50	100 4000 20 2 100 40 20 200 6000		- <0.4 - 89 <5 - 6.6 <0.1 - 19 18			- <0.4 - <0.4 - 21 - < 5 - 6.4 - < 0.1 - 7.5 - 9.3	- 0.5 - 16 - 95 1500 - 1.6 16								
Chromium (hexavalent) Chromium (III+VI) Cobalt Copper Lead Manganese Mercury Molybdenum Nickel Selenium Silver Tin Vanadium Zince Organochlorine Pesticides 4,4-DDE a-BHC Aldrin Aldrin + Dieldrin b-BHC chlordane Chlordane (cis) Chlordane (trans)	mg/kg 0.4 mg/kg 0.5 mg/kg 2 mg/kg 2 mg/kg 5 mg/kg 5 mg/kg 5 mg/kg 0.1 mg/kg 0.1 mg/kg 0.2 mg/kg 2 mg/kg 0.2 mg/kg 5 mg/kg 5 mg/kg 0.2 mg/kg 0.2 mg/kg 0.2 mg/kg 0.03	2000 20000 6000 300 4000 12000 200 720 140000	500 5000 1500 75 1000 3000 50 180 500 35000	1 100 300 1 40 60 10 10 50	100 4000 20 2 100 40 20 200 6000		- <0.4 - 89 - <5 6.6 - <0.1 - 19 18			- <0.4 - <0.4 - 21 - < 5 - 6.4 - < 0.1 - < 5 - < 0.1 - < 0.1 - < 0.1 - < 0.1 - < 0.1 - < 0.1 - < 0.1 - < 0.1 - < 0.1 - < 0.1 - < 0.1 - < 0.1 - < 0.1 - < 0.1 - < 0.1 - < 0.1 - < 0.1 - < 0.1 - < 0.1 - < 0.1 - < 0.1 - < 0.1 - < 0.1 - < 0.1 - < 0.1 - < 0.1 - < 0.1 - < 0.1 - < 0.1 - < 0.1 - < 0.1 - < 0.1 - < 0.1 - < 0.1 - < 0.1 - < 0.1 - < 0.1 - < 0.1 - < 0.1 - < 0.1 - < 0.1 - < 0.1 - < 0.1 - < 0.1 - < 0.1 - < 0.1 - < 0.1 - < 0.1 - < 0.1 - < 0.1 - < 0.1 - < 0.1 - < 0.1 - < 0.1 - < 0.1 - < 0.1 - < 0.1 - < 0.1 - < 0.1 - < 0.1 - < 0.1 - < 0.1 - < 0.1 - < 0.1 - < 0.1 - < 0.1 - < 0.1 - < 0.1 - < 0.1 - < 0.1 - < 0.1 - < 0.1 - < 0.1 - < 0.1 - < 0.1 - < 0.1 - < 0.1 - < 0.1 - < 0.1 - < 0.1 - < 0.1 - < 0.1 - < 0.1 - < 0.1 - < 0.1 - < 0.1 - < 0.1 - < 0.1 - < 0.1 - < 0.1 - < 0.1 - < 0.1 - < 0.1 - < 0.1 - < 0.1 - < 0.1 - < 0.1 - < 0.1 - < 0.1 - < 0.1 - < 0.1 - < 0.1 - < 0.1 - < 0.1 - < 0.1 - < 0.1 - < 0.1 - < 0.1 - < 0.1 - < 0.1 - < 0.1 - < 0.1 - < 0.1 - < 0.1 - < 0.1 - < 0.1 - < 0.1 - < 0.1 - < 0.1 - < 0.1 - < 0.1 - < 0.1 - < 0.1 - < 0.1 - < 0.1 - < 0.1 - < 0.1 - < 0.1 - < 0.1 - < 0.1 - < 0.1 - < 0.1 - < 0.1 - < 0.1 - < 0.1 - < 0.1 - < 0.1 - < 0.1 - < 0.1 - < 0.1 - < 0.1 - < 0.1 - < 0.1 - < 0.1 - < 0.1 - < 0.1 - < 0.1 - < 0.1 - < 0.1 - < 0.1 - < 0.1 - < 0.1 - < 0.1 - < 0.1 - < 0.1 - < 0.1 - < 0.1 - < 0.1 - < 0.1 - < 0.1 - < 0.1 - < 0.1 - < 0.1 - < 0.1 - < 0.1 - < 0.1 - < 0.1 - < 0.1 - < 0.1 - < 0.1 - < 0.1 - < 0.1 - < 0.1 - < 0.1 - < 0.1 - < 0.1 - < 0.1 - < 0.1 - < 0.1 - < 0.1 - < 0.1 - < 0.1 - < 0.1 - < 0.1 - < 0.1 - < 0.1 - < 0.1 - < 0.1 - < 0.1 - < 0.1 - < 0.1 - < 0.1 - < 0.1 - < 0.1 - < 0.1 - < 0.1 - < 0.1 - < 0.1 - < 0.1 - < 0.1 - < 0.1 - < 0.1 - < 0.1 - < 0.1 - < 0.1 - < 0.1 - < 0.1 - < 0.1 - < 0.1 - < 0.1 - < 0.1 - < 0.1 - < 0.1 - < 0.1 - < 0.1 - < 0.1 - < 0.1 - < 0.1 - < 0.1 - < 0.1 - < 0.1 - < 0.1 - < 0.1 - < 0.1 - < 0.1 - < 0.1 - < 0.1 - < 0.1 - < 0.1 - < 0.1 - < 0.1 - < 0.1 - < 0.1 - < 0.1 - < 0.1 - < 0.1 - < 0.1 - < 0.1 - < 0.1 - < 0.1 - < 0.1 - < 0.1 - < 0.1 - < 0.1 - < 0.1 - < 0.1 - < 0.1 - < 0.1 - < 0.1 - < 0.1 -	- 0.5 - 16 - 95 - 1500 - 1.6 - 16								
Chromium (hexavalent) Chromium (III+VI) Cobalt Copper Lead Manganese Mercury Molybdenum Nikkel Selenium Silver Tin Vanadium Zinc Drganochlorine Pesticides 4,4-DDE a-BHC Aldrin Aldrin + Dieldrin b-BHC chlordane Chlordane Chlordane Chordane	mg/kg 0.4 mg/kg 0.5 mg/kg 2 mg/kg 2 mg/kg 5 mg/kg 5 mg/kg 0.1 mg/kg 0.1 mg/kg 0.2 mg/kg 0.2 mg/kg 2 mg/kg 2 mg/kg 5 mg/kg 0.2 mg/kg 5 mg/kg 0.2 mg/kg 0.2 mg/kg 0.03	2000 20000 6000 300 4000 12000 200 720 140000 4.8	500 5000 1500 75 1000 3000 50 180 500 35000	1 100 300 1 40 60 10 10 50	100 4000 20 2 100 40 20 200 6000		- <0.4 - 89 <5 - 6.6 <0.1 - 19 18			- <0.4 - <0.4 - 21 - < 5 - 6.4 - < 0.1 - 7.5 - 9.3	- 0.5 - 16 - 95 1500 - 1.6 16								



Table R3 Summary of Analytical Results for Soil Samples – Classification Criteria (3 of 15)

				Sample Name 991/GW0 ⁻ Sample Location GW01 Sample Depth 0-0.1 Monitoring Round	I_0.0_0.1991/GW01_3.2 GW01 3.2-3.4	2_3.4991/GW02_0.1 GW02 0.1-0.2	_0.2991/GW03_0.0 GW03 0-0.1	0_0.1991/GW03_3.0_3.1 GW03 3-3.1	1 991/SB01_0.0_0. SB01 0-0.1	1 991/SB02_0.0_0. [.] SB02 0-0.1	1 991/SB02_0.4_0.4 SB02 0.4-0.5	5 991/SB03_0.0_0.1 SB03 0-0.1	1 991/SB03_0.4_0.5 SB03 0.4-0.5	991/SB04_0.0_0. SB04 0-0.1	1 991/SB05_0.2_0.3 SB05 0.2-0.3	991/SB05_0.3_0.4 SB05 0.3-0.4	991/SB06_0.1_0. SB06 0.1-0.2
		EPAVic Cat B	EPAVic Cat C EPAVic Fill Upper	SampleComments FIL Sample Date 19/05/202		FILL 19/05/2020	FILL 19/05/2020	NAT 19/05/2020	FILL 20/05/2020	FILL 20/05/2020	NAT 20/05/2020	FILL 20/05/2020	NAT 20/05/2020	FILL 20/05/2020	FILL 20/05/2020	NAT 20/05/2020	FILL 20/05/2020
		Upper Limit (TC2)	Upper Limit (TC1) Limit (TC0)	Leached x 20													
Analyte	Units EQ	L															
DDT+DDE+DDD Dieldrin	mg/kg 0.0		50	40 -		-	-	-	-	0.14 <0.05	-	<0.05 <0.05	-	-	-	<0.05	-
Endosulfan	mg/kg 0.00 mg/kg 0.00			-		-	-			<0.05 -	<u>-</u>	<0.05 -	<u>-</u>	<u>-</u>	<u>-</u>	<0.05 -	<u>-</u>
Endosulfan I	mg/kg 0.0				-	-	-	-	-	<0.05	-	<0.05	-	-	-	<0.05	-
Endosulfan II Endosulfan sulphate	mg/kg 0.00 mg/kg 0.00			-	-	-				<0.05 <0.05		<0.05 <0.05	-	-		<0.05 <0.05	-
Endrin	mg/kg 0.0			-		-	-	-	-	<0.05	-	<0.05	-	-	-	<0.05	-
Endrin aldehyde	mg/kg 0.0			-		-	-	-	-	<0.05	-	<0.05	-	-	-	<0.05	-
Endrin ketone g-BHC (Lindane)	mg/kg 0.00 mg/kg 0.00			-	-	-	-	-		<0.05 <0.05	-	<0.05 <0.05			-	<0.05 <0.05	-
Heptachlor	mg/kg 0.0		1.2	0.6 -	-	-	-	-	-	<0.05	-	<0.05	-	-	-	<0.05	-
Heptachlor epoxide	mg/kg 0.0			-		-	-	-	=	<0.05	÷	<0.05	-	-	-	<0.05	-
Methoxychlor Toxaphene	mg/kg 0.03 mg/kg 1	3		-		-	-	-	-	<0.05 <1		<0.05 <1			-	<0.05	
РАН																	
Benzo(b+j)fluoranthene	mg/kg 0.5			-	<0.5	-	-	<0.5	6	24	0.6	0.8	<0.5	<0.5	<0.5	<0.5	3.3
PAH/PhenoIs 2,4-dimethylphenol	mg/kg 0.5			-	-			-	-	<0.5	-	<0.5	-	-	-	<0.5	-
2,4-dinitrophenol	mg/kg 5			-		-	-	-	-	<5	-	<5	-	-	-	<5	-
2-methylphenol	mg/kg 0.2			•		-	-	-	-	<0.2	-	<0.2	-	-	-	<0.2	-
2-nitrophenol 3-&4-methylphenol	mg/kg 0.5 mg/kg 0.4			-		-	-			<1 <0.4		<1 <0.4	<u>-</u>	<u>-</u>	<u>-</u>	<1 <0.4	<u>-</u>
4,6-Dinitro-2-methylphenol	mg/kg 5			-		-	-	-	-	<5	-	<5	-	-	-	<5	
4-chloro-3-methylphenol	mg/kg 0.0			-	-	-	-	-	=	<1	÷	<1	-	-	-	<1	-
4-nitrophenol Acenaphthene	mg/kg 5 mg/kg 0.5			-		-	-	<0.5	<0.5	<5 <0.5	<0.5	<5 <0.5	<0.5	<0.5	<0.5	<5 <0.5	<0.5
Acenaphthylene	mg/kg 0.5			-		-	-	<0.5	1.4	4	<0.5	<0.5	<0.5	<0.5	<0.5	<0.5	0.6
Anthracene	mg/kg 0.5			-		=	-	<0.5	3.8	9.9	<0.5	<0.5	<0.5	<0.5	<0.5	<0.5	0.8
Benz(a)anthracene Benzo(a) pyrene	mg/kg 0.5 mg/kg 0.5		5 1	0.02 -		-	-	<0.5 <0.5	8.5 9	27 32	0.6	0.6 0.6	<0.5 <0.5	<0.5 <0.5	<0.5 <0.5	<0.5 <0.5	3.8 4.5
Benzo(b+k)fluoranthene	mg/kg 0.5		0 1	- 0.02		-	-	-	-	-	-	-	-	-	-	-	-
Benzo(b)fluoranthene	mg/kg 0.5			-		-	-	-	-	-	-	-	-	-	-	-	-
Benzo(g,h,i)perylene Benzo(k)fluoranthene	mg/kg 0.5 mg/kg 0.5			-	-0.5	-	-	<0.5 <0.5	4.7 6.9	21	<0.5	<0.5 1.2	<0.5 <0.5	<0.5 <0.5	<0.5 <0.5	<0.5 <0.5	2.4 4.1
Chrysene	mg/kg 0.5			-		-	-	<0.5	8.7	24	0.7	0.7	<0.5	<0.5	<0.5	<0.5	3.9
Dibenz(a,h)anthracene	mg/kg 0.5			-		-	-	<0.5	1.2	4.1	<0.5	<0.5	<0.5	<0.5	<0.5	<0.5	0.7
Fluoranthene Fluorene	mg/kg 0.5 mg/kg 0.5			-		-	-	<0.5 <0.5	20 0.8	56 1.1	<0.5	1.4 <0.5	<0.5 <0.5	<0.5 <0.5	<0.5 <0.5	<0.5 <0.5	8.4 <0.5
Indeno(1,2,3-c,d)pyrene	mg/kg 0.5			-		-	-	<0.5	3.8	21	<0.5	<0.5	<0.5	<0.5	<0.5	<0.5	2
Naphthalene	mg/kg 0.5			-		-	-	<0.5	<0.5	<0.5	<0.5	<0.5	<0.5	<0.5	<0.5	<0.5	<0.5
PAHs (Sum of total) Phenanthrene	mg/kg 0.5 mg/kg 0.5		100	-		-	-	<0.5 <0.5	107.8 14	336.1 34	5.6 <0.5	8.1 1.1	<0.5 <0.5	<0.5 <0.5	<0.5 <0.5	<0.5 <0.5	46.4
Phenol	mg/kg 0.5			-		-	-	-	-	<0.5	-	<0.5	-	-	-	<0.5	-
Pyrene	mg/kg 0.5			-	<0.5	-	-	<0.5	19	55	1.1	1.7	<0.5	<0.5	<0.5	<0.5	8.9
Phenolics Phenols (Total Halogenated)	mg/kg 0.0	3			-		_	-		<1		<1	-		-	<1	-
Phenols (Total Non Halogenated)	mg/kg 1			-		-	-	-	-	<20	-	<20	-	-	-	<20	-
Polychlorinated Biphenyls	0.1									-0.1		.0.1				-0.4	
Arochlor 1016 Arochlor 1221	mg/kg 0.1 mg/kg 0.1				-	-	-	-	-	<0.1 <0.1		<0.1 <0.1		-	-	<0.1 <0.1	-
Arochlor 1232	mg/kg 0.1			-	-	-	-	-	-	<0.1	-	<0.1	-	-	-	<0.1	-
Arochlor 1242	mg/kg 0.1			-		-	-	-	-	<0.1	-	<0.1 <0.1	-	-	-	<0.1	-
Arochlor 1248 Arochlor 1254	mg/kg 0.1 mg/kg 0.1			-		-	-	-		<0.1 <0.1		<0.1 0.2		-	-	<0.1 <0.1	-
Arochlor 1260	mg/kg 0.1			-		-	-	-	-	<0.1	-	<0.1	-	-	-	<0.1	-
PCBs (Sum of total) Solvents	mg/kg 0.1	0	0 2	-	-	-	-	-	-	<0.1	-	0.2	-	-	-	<0.1	-
Methyl Ethyl Ketone	mg/kg 0.5			-	-	-	-		-	<0.5	-	<0.5				<0.5	-
4-Methyl-2-pentanone	mg/kg 0.5			-		-	-	-	-	<0.5	-	<0.5	-	-	-	<0.5	-
Acetone Allyl chloride	mg/kg 0.5 mg/kg 0.5			-		-	-	-		<0.5 <0.5		<0.5	-	-	-	<0.5 <0.5	-
Carbon disulfide	mg/kg 0.5 mg/kg 0.5			-		-	-	-	-	<0.5	-	<0.5 <0.5	-	-	-	<0.5	-
Total Petroleum Hydrocarbons (TPHs)																	
C10-C16 C16-C34	mg/kg 50 mg/kg 100			-	100	-	-	<50 <100	<50 480	<50 1200	<50 <100	<50 <100	<50 <100	<50 <100	<50 <100	<50 <100	<50 180
C34-C40	mg/kg 100 mg/kg 100			-		-	-	<100	<100	150	<100	<100	<100	<100	<100	<100	<100
F2-NAPHTHALENE	mg/kg 50			-		-	-	<50	<50	<50	<50	<50	<50	<50	<50	<50	<50
C6 - C9 C10 - C14	mg/kg 10		650 100	-			-	-	-	-	-	-	-	-	-	-	-
C10 - C14 C15 - C28	mg/kg 50 mg/kg 100			-		-	-			-		-					-
C29-C36	mg/kg 100)		-	-	-	-	-	-	-	-	-	-	-	-	-	-
+C10 - C36 (Sum of total) C10 - C40 (Sum of total)	mg/kg 50		10000 1000	•		-	-	- 100	-	- 1250	- <100	- 100		- <100		-	-
C10 - C40 (Sum of total) C6-C10	mg/kg 50			-	<100	-	-	<100	480	1350	<100	<100	<100	<100	<100	<100	180



Table R3 Summary of Analytical Results for Soil Samples – Classification Criteria (4 of 15)

					Sample Name 991/SB07_0.1_ Sample Location SB07 Sample Depth 0.1-0.2	0.2 991/SB07_0.4_ SB07 0.4-0.5	0.5 991/SB08_0.0_0 SB08 0-0.1	0.1 991/SB08_0.7_0 SB08 0.7-0.8	.8 991/SB08_1.3_1 SB08 1.3-1.4	1.4 991/SB09_0.0_0 SB09 0-0.1	0.1 991/SB10_0.4_0 SB10 0.4-0.5	0.5 991/SB10_0.8_0 SB10 0.8-0.9	0.9 991/SB11_0.0_0 SB11 0-0.1	.1 991/SB12_0.0_0 SB12 0-0.1	.1 991/SB12_0.5_0 SB12 0.5-0.6	0.6 991/SB12_0.6_0 SB12 0.6-0.7	.7 BH1-0.0 BH1 0	BH1-0.4 BH1 0.4
					Monitoring_Round SampleComments FILL Sample Date 20/05/2020	FILL 20/05/2020	FILL 20/05/2020	FILL 20/05/2020	NAT 20/05/2020	FILL 20/05/2020	FILL 20/05/2020	NAT 20/05/2020	FILL 20/05/2020	FILL 20/05/2020	NAT 20/05/2020	NAT 20/05/2020	Due Dilligence	e Due Dillige
			EPAVic Cat C Upper Limit (TC1)		EPAVic Cat C Leached x 20													
lyte	Units EQ	lL .																
Benzo(a)pyrene TEQ calc (LOR)	mg/kg 0.5				1.2	4.6	1.2	2.2	1.2	4.6	3	1.2	1.2	5.2	-	1.2	-	_
lenzo(a)pyrene TEQ calc (Zero)	mg/kg 0.5				<0.5	4.1	<0.5	1.7	<0.5	4.6	2.4	<0.5	<0.5	5.2	-	<0.5	-	-
DEC Mass of test sample	meq/100g 0.0	15			-	-	-	-	-	29	-	-	- 33	- 46	12	-	-	-
nass or test sample	g				-			-	-	-			- 33	40				
Organochlorine pesticides EPAVic	mg/kg			1	<1	-	<1	-	-	-	<1	-	-	-	-	-	<1.2	-
Other organochlorine pesticides EPAVic (ic EPA IWRG 621 OCP (Total)*	mg/kg mg/kg 0.0	50	10		<0.75 <0.1	-	<0.75 <0.1	-	-	-	<0.75 <0.1		-	-	-	-	<0.8	-
(ic EPA IWRG 621 Other OCP (Total)*	mg/kg 0.0				<0.1	-	<0.1	-	-	-	<0.1	-	-	-	-	-	-	-
cyclic Aromatic Hydrocarbons (PAHs) olycylic aromatic hydrocarbons EPAVic	malka			20	<7.5	29.1	4.85		<7.5	28.85	20.65	<7.5	<7.5	30.9		<7.5	15.1	<8
nols	mg/kg			20	<1.5	29.1	4.65	-	<7.5	26.05	20.65	<7.5	<7.5	30.9		<7.5	15.1	<0
henols (non-halogenated) EPAVic	mg/kg	2200	560	60	280 <37.2	-	<37.2	-	-	-	<37.2	-	-	-	-	-	<2	-
henols(halogenated) EPAVic	mg/kg	320	10	1	40 <5.5	-	<5.5	-	-	-	<5.5	-	-	-	-	-	<5	-
-Cyclohexyl-4.6-dinitrophenol	mg/kg 5				<20	-	<20	-	-	-	<20	-	-	-	-	-	-	-
ic EPA IWRG 621 CHC (Total)*	malk- 0.5				<0.5		<0.5				<0.5							
c EPA IWRG 621 CHC (Total)*	mg/kg 0.5 mg/kg 0.5				<0.5 <0.5	-	<0.5	-			<0.5	<u> </u>			-		-	-
ile Organic Compounds - U																		
m of monocyclic aromatic hydrocarbons m of other chlorinated hydrocarbons	mg/kg 0.2 mg/kg 0.0				-	-		-		-	-	-	-	-	-			
um of volatile chlorinated hydrocarbons	mg/kg 0.0				-								<u>-</u> -				-	-
stos																	_	
A- Comment CM - Comment	Comment Comment				-	-	<u>-</u>			-		<u>-</u>	<u>1</u>	1			-	
bestos fibres	Comment				-	-	-	-	-	-	-	-	1	1	-	-	-	-
bestos from ACM in Soil bestos from FA & AF in Soil	%w/w %w/w				-	-	-	-	-	-	-	-	0	0	-	-	-	-
- Comment	70W/W Comment				-	-	<u> </u>	<u>-</u>				<u> </u>	1	1	<u>-</u>		-	-
ganic Fibres - Comment	Comment				-	-	-	-	-	-	-	-	1	1	-	-	-	-
ss ACM ss AF	g				-	-		-	-	-	-	-	0	0	-	-	-	
ss Asbestos in ACM	g g				-	-	-	-				-	0	0		-	-	-
ass Asbestos in AF	g				-	-	-	-	-	-	-	-	0	0	-	-	-	
ass Asbestos in FA ass Asbestos in FA & AF	g g				-	-			-				0	0		-	-	
ass FA	g 9				-	-	-	-	-	-	-	-	0	0	-	-	-	-
espirable Fibres - Comment Inthetic Fibres - Comment	Comment Comment				-	-	-			-	-	-	1	1	-	-	-	-
Titleac i bres - Comment	Comment						-	-				-				-		
enzene	mg/kg 0.1		4	1	2 <0.1	<0.1	<0.1	<0.1	<0.1	<0.1	<0.1	<0.1	<0.1	<0.1	-	<0.1	<0.2	<0
hylbenzene Juene	mg/kg 0.1 mg/kg 0.1				<0.1	<0.1 <0.1	<0.1 <0.1	<0.1 <0.1	<0.1	<0.1	<0.1	<0.1 <0.1	<0.1 <0.1	<0.1	-	<0.1 <0.1	<0.5 <0.5	<0
rlene (m & p)	mg/kg 0.2				<0.2	<0.2	<0.2	<0.2	<0.2	<0.2	<0.2	<0.2	<0.2	<0.2	-	<0.2	<0.5	<0
lene (o)	mg/kg 0.1 mg/kg 0.3				<0.1 <0.3	<0.1 <0.3	<0.1 <0.3	<0.1	<0.1 <0.3	<0.1	<0.1	<0.1 <0.3	<0.1 <0.3	<0.1	-	<0.1 <0.3	<0.5 -	<0
G-C10 less BTEX (F1)	mg/kg 0.3				<20	<20	<20	<20	<20	<20	<20	<20	<20	<20	-	<20	-	-
inated Hydrocarbons																		
her chlorinated hydrocarbons EPAVic	mg/kg mg/kg	50	10	1	<8.5 <7.5	-	<8.5 <7.5	-	-	-	<8.5 <7.5	-			-	-	-	
1,1,2-tetrachloroethane	mg/kg 0.0	11			<0.5	-	<0.5	-	-	-	<0.5	-	-	-	-	=	=	
1,1-trichloroethane 1,2,2-tetrachloroethane	mg/kg 0.0 mg/kg 0.0				<0.5 <0.5	-	<0.5 <0.5	-	-	-	<0.5 <0.5	-	-	-	-	-	-	
,2-trichloroethane	mg/kg 0.0				<0.5		<0.5	<u> </u>	<u> </u>	<u> </u>	<0.5		<u> </u>	<u> </u>		<u> </u>	-	
-dichloroethane	mg/kg 0.5				<0.5	-	<0.5	-	-	-	<0.5	-	-	-	-	-	-	
dichloroethene 3-trichloropropane	mg/kg 0.0 mg/kg 0.5				<0.5 <0.5	-	<0.5 <0.5			-	<0.5 <0.5			-			-	
dichloroethane	mg/kg 0.0	2			<0.5	-	<0.5	-	-	-	<0.5	-	-		-		-	
dichloropropane	mg/kg 0.5				<0.5 <0.5	-	<0.5 <0.5	-	-	-	<0.5 <0.5	-	-	-	-	-	-	
dichloropropane mochloromethane	mg/kg 0.5 mg/kg 0.5				<0.5		<0.5	<u> </u>	<u> </u>	<u> </u>	<0.5		<u> </u>	<u> </u>	<u> </u>	<u> </u>	-	
modichloromethane	mg/kg 0.5				<0.5	-	<0.5	-	-	-	<0.5	-	-	-	-	-	-	
moform pon tetrachloride	mg/kg 0.5 mg/kg 0.0				<0.5 <0.5	-	<0.5 <0.5		-	-	<0.5 <0.5	-	-	-	-	-	-	
prodibromomethane	mg/kg 0.5				<0.5	-	<0.5				<0.5							
proferm	mg/kg 0.5				<0.5	-	<0.5	-	-	-	<0.5	-	-	-	-	-	-	
roform romethane	mg/kg 0.0 mg/kg 0.5				<0.5 <0.5	-	<0.5 <0.5				<0.5 <0.5	<u> </u>			-		-	
,2-dichloroethene	mg/kg 0.0	1			<0.5	-	<0.5	-	-	-	<0.5	-	-	-	-	-	-	
I,3-dichloropropene omomethane	mg/kg 0.5 mg/kg 0.5				<0.5 <0.5	-	<0.5 <0.5	-	-	-	<0.5 <0.5	-	-		-			
omometnane iloromethane	mg/kg 0.5 mg/kg 0.4				<0.5		<0.5	<u> </u>	<u> </u>	<u> </u>	<0.5		<u> </u>	<u> </u>	<u> </u>	<u> </u>	-	
achlorobutadiene	mg/kg 0.0	2 11	2.8		1.4 <0.5	-	<0.5	-	-	-	<0.5	-	-	-	-	-	÷	
hloroethene rachloroethene	mg/kg 0.0 mg/kg 0.0				<0.5 <0.5	-	<0.5 <0.5	-		-	<0.5 <0.5		-	-	-	-	-	
s-1,2-dichloroethene	mg/kg 0.0 mg/kg 0.0				<0.5	-	<0.5	<u> </u>	<u> </u>	<u> </u>	<0.5		<u> </u>	<u> </u>		<u> </u>	-	
s-1,3-dichloropropene	mg/kg 0.5				<0.5	-	<0.5	-	-	-	<0.5	-	-	-	-	-	-	
d chloride	mg/kg 0.0	2 4.8	1.2		0.6 <0.5	-	<0.5	-	-	-	<0.5	-	-	-	-	-	-	
4-trichlorobenzene	mg/kg 0.0	1			<0.5	-	<0.5	-	-	-	<0.5	-	-	-	-	-	-	
dichlorobenzene	mg/kg 0.0				<0.5	-	<0.5	-	-	-	<0.5	-	-	-	-	-	-	
-dichlorobenzene -dichlorobenzene	mg/kg 0.5 mg/kg 0.0				<0.5 <0.5		<0.5 <0.5				<0.5 <0.5				-		-	
chlorotoluene	mg/kg 0.5				<0.5	-	<0.5	-	-	-	<0.5		-	-		-		



Table R3 Summary of Analytical Results for Soil Samples – Classification Criteria (5 of 15)

						Sample Name 991/SB07_0.1_0.											6 991/SB12_0.6_0.		BH1-0.4
						Sample Location SB07 Sample Depth 0.1-0.2	SB07 0.4-0.5	SB08 0-0.1	SB08 0.7-0.8	SB08 1.3-1.4	SB09 0-0.1	SB10 0.4-0.5	SB10 0.8-0.9	SB11 0-0.1	SB12 0-0.1	SB12 0.5-0.6	SB12 0.6-0.7	BH1 0	BH1 0.4
						Monitoring_Round SampleComments FILL	FILL	FILL	FILL	NAT	FILL	FILL	NAT	FILL	FILL	NAT	NAT	Due Dilligence	Due Dilligence
					EPAVic Fill Upper		20/05/2020	20/05/2020	20/05/2020	20/05/2020	20/05/2020	20/05/2020	20/05/2020	20/05/2020	20/05/2020	20/05/2020	20/05/2020	29/03/2011	29/03/2011
nalyte	Units	EQL	Upper Limit (TC2)	Opper Limit (TCT)	Limit (TC0)	Leached x 20													
Bromobenzene Chlorobenzene	mg/kg	0.5				<0.5 <0.5	-	<0.5 <0.5	-	-		<0.5 <0.5	-	-	-	-	-	-	-
Hexachlorobenzene	mg/kg	0.02				<0.05	-	<0.05	-	-	-	<0.05	-	-	-	-	-	<0.05	-
alogenated Hydrocarbons	mg/kg	0.03				<0.05	-	<0.03	-	-	-	<0.05	-	-	-	-	-	<0.05	
1,2-dibromoethane	mg/kg	0.5				<0.5		<0.5	_			<0.5		-		-		_	-
Bromomethane	mg/kg	0.5				<0.5	-	<0.5	-	-	-	<0.5	_	-	-	-	-	-	-
Dichlorodifluoromethane	mg/kg	0.5				<0.5	-	<0.5	-	-	_	<0.5	-	-	-	-	-	_	_
lodomethane	mg/kg	0.5				<0.5	-	<0.5	-	-	-	<0.5	-	-	-	-	-	-	-
Trichlorofluoromethane	mg/kg	0.5				<0.5	-	<0.5	-	-	-	<0.5	-	-	-	-	-	-	-
alogenated Phenols																			
2,3,5,6-Tetrachlorophenol	mg/kg	0.03				-	-	-	-	-	-	-	-	-	-	-	-	-	-
2,4,5-trichlorophenol	mg/kg	0.05				<1	-	<1	-	-	-	<1	-	-	-	-	-	<0.5	-
2,4,6-trichlorophenol	mg/kg	0.05				<1	-	<1	-	-	-	<1	-	-	-	-	-	<0.5	-
2,4-dichlorophenol	mg/kg	0.03				<0.5	-	<0.5	-	-	-	<0.5	-	-	-	-	-	<0.5	-
2,6-dichlorophenol	mg/kg	0.03				<0.5	-	<0.5	-	-	-	<0.5	-	-	-	-	-	<0.5	-
2.3.4.5 & 2.3.4.6-Tetrachlorophenol	mg/kg	0.05				-	-	-	-	-	-	-	-	-	-	-	-	-	-
2-chlorophenol	mg/kg	0.03				<0.5	-	<0.5	-	-	-	<0.5	-	-	-	-	-	<0.5	-
Pentachlorophenol	mg/kg	0.2				<1	-	<1	-	-	-	<1	_	-	-	-	-	<2	-
tetrachlorophenols	mg/kg	10				<10	-	<10	-	-	-	<10	-	-	-	-	-	-	-
erbicides																			
Dinoseb	mg/kg	5				<20	-	<20	-	-	-	<20	-	-	-	-	-	-	-
organics																			
% Moisture	%	1				4.7	6.5	11	15	18	12	9.4	11	18	13	11	20	-	-
Cyanide Total	mg/kg	1	10000	2500	50	160 <5	-	<5	-	-	-	<5	-	-	-	-	-	-	-
Fluoride	mg/kg	40	40000	10000	450	3000 <100	-	<100	-	-	-	<100	-	-	-	-	-	-	-
Moisture Content (dried @ 103°C)	%	1				-	-	-	-	-	-	-	-	-	-	-	-	9.7	17.8
pH (aqueous extract)	pH_Units	s 0.1				9.1	-	8.3	-	-	-	8.6	-	-	-	-	-	-	-
IAH																			
Monocylic aromatic hydrocarbons EPAVic	mg/kg		240	70	7	<1.1	<0.6	<1.1	-	<0.6	<0.6	<1.1	<0.6	<0.6	<0.6	-	<0.6	<2.2	<2.2
1,2,4-trimethylbenzene	mg/kg	0.5				<0.5	-	<0.5	-	-	-	<0.5	-	-	-	-	-	-	-
Total MAH	mg/kg	0.5				<0.5	-	<0.5	-	-	-	<0.5	-	-	-	-	-	-	-
1,3,5-trimethylbenzene	mg/kg	0.5				<0.5	-	<0.5	-	-	-	<0.5	-	-	-	-	-	-	-
Isopropylbenzene	mg/kg	0.5				<0.5	-	<0.5	-	-	-	<0.5	-	-	-	-	-	-	-
Styrene	mg/kg	0.5				<0.5	-	<0.5	-	-	-	<0.5	-	-	-	-	-	-	-
letals																			
Arsenic	mg/kg	2	2000	500	20	14 <2	17	10	10	4.1	7.2	4.9	2.4	3	10	-	10	6	5
Barium	mg/kg	10				-	-	-	-	-	-	-	-	-	-	-	-	90	140
Beryllium	mg/kg	1					-	-	-	-	-	-	-	-	-	-	-	<1	<1
Cadmium	mg/kg	0.4		100	3	4 <0.4	<0.4	<0.4	0.4	<0.4	<0.4	<0.4	<0.4	<0.4	1.1	-	<0.4	<1	<1
Chromium (hexavalent)	mg/kg	0.5	2000	500	1	100 <1	-	<1	-	-	-	<1	-	-	-	-	-	<0.5	-
Chromium (III+VI)	mg/kg	2				32	20	11	13	28	19	21	5.3	6.3	19	-	37	13	16
Cobalt	mg/kg	2	00000	FC.0.0	100	-	-	-	-	-	-	-	- 70	-	-	-	-	3	5
Copper	mg/kg	5	20000	5000	100	4000 29	54	17	28	<5	40	26	7.2	23	180	-	15	68	15
Lead	mg/kg	5	6000	1500	300	20 <5	770	98	270	9.4	210	160	120	470	840	-	50	461	28
Manganese	mg/kg	5	200	75		0.1	- 0.4	- 0.1	- 0.2		- 0.3	- 0.5	-0.1	- 0.2	- 0.7	-	- 0.1	56	29
Mercury	mg/kg	0.1		75	1	2 <0.1	0.4	0.1	0.3	<0.1	0.3	0.5	<0.1	0.2	0.7	-	0.1	0.4	0.1
Molybdenum	mg/kg	2	4000	1000	40	100 <5	- 40	<5	- 40	-	-	<5	-	-	-	-	-	- 7	-
Nickel	mg/kg	2	12000	3000	60	40 97	43	8.7	12	8.2	22	13	<5	<5	28	-	18	/	8
Selenium	mg/kg	2	200	50	10	20 <2	-	<2	-	-	-	<2	-	-	-	-	-	-	-
Tin Silver	mg/kg	0.2	720	180	10	200 <0.2	-	<0.2	-	-	-	<0.2	-	-	-	-	-	-	-
	mg/kg	5		500	50	<10	-	<10	-	-	-	<10	-	-	-	-	-	-	-
Vanadium Zinc	mg/kg	5	140000	25000	200	- 50	470	- 120	- 200	- 14	- 210	- 200	170	100	- 070	-	- 62	28	38
	mg/kg	5	140000	35000	200	6000 59	4/0	120	390	14	210	200	170	190	970	-	62	473	66
		0.05				-0.05		20.0E				-0 OF						-0.0E	
ganochlorine Pesticides		0.05				<0.05	-	<0.05 <0.05	-	-	-	<0.05 <0.05	-	-	-	-	-	<0.05	-
ganochlorine Pesticides 4,4-DDE	mg/kg						-	<0.05	-	-	-		-	-	-	-	-	< 0.05	-
rganochlorine Pesticides 4,4-DDE a-BHC	mg/kg	0.03				<0.05		40 OF										20 OF	
rganochlorine Pesticides 4,4-DDE a-BHC Aldrin	mg/kg mg/kg	0.03		4.0		<0.05	-	< 0.05	-	-	-	<0.05	-	-	-	-	-	<0.05	-
ganochlorine Pesticides 4,4-DDE a-BHC Aldrin Aldrin + Dieldrin	mg/kg mg/kg mg/kg	0.03 0.03 0.03	4.8	1.2		<0.05 0.6 <0.05	-	<0.05	-	-	-	<0.05	-	=	-	-	-	-	-
ganochlorine Pesticides 4,4-DDE a-BHC Aldrin Aldrin + Dieldrin b-BHC	mg/kg mg/kg mg/kg mg/kg	0.03 0.03 0.03 0.03	4.8			<0.05 0.6 <0.05 <0.05	-	<0.05 <0.05	-	-	-	<0.05 <0.05	-	-	-	-	-	<0.05	-
ganochlorine Pesticides 4,4-DDE a-BHC Aldrin + Dieldrin b-BHC chlordane	mg/kg mg/kg mg/kg mg/kg mg/kg	0.03 0.03 0.03 0.03 0.03	4.8	1.2		<0.05 0.6 <0.05 <0.05 <0.05 2 <0.1	- - -	<0.05 <0.05 <0.1		- - -	- - -	<0.05 <0.05 <0.1	- - -	- - -	- - -	- - -	- - -	- <0.05 -	- - -
ganochlorine Pesticides 4,4-DDE a-BHC Aldrin Aldrin + Dieldrin b-BHC chlordane Chlordane Chlordane (cis)	mg/kg mg/kg mg/kg mg/kg mg/kg mg/kg	0.03 0.03 0.03 0.03 0.03 0.03	4.8			<0.05 0.6 <0.05 <0.05 <0.05 2 <0.1 -	- - -	<0.05 <0.05 <0.1	- - -	- - -	- - -	<0.05 <0.05 <0.1	- - -	- - -	- - -		- - - -	<0.05 - <0.05	- - -
ganochlorine Pesticides 4,4-DDE a-BHC Aldrin Aldrin + Dieldrin b-BHC chlordane Chlordane (cis) Chlordane (trans)	mg/kg mg/kg mg/kg mg/kg mg/kg mg/kg mg/kg	0.03 0.03 0.03 0.03 0.03 0.03	4.8			<0.05 0.6 <0.05 <0.05 2 <0.1 -	- - - -	<0.05 <0.05 <0.1	- - - -	- - -		<0.05 <0.05 <0.1	- - - -		- - - -	- - - -	- - - -	<0.05 - <0.05 <0.05	- - - -
ganochlorine Pesticides 4,4-DDE a-BHC Aldrin Aldrin + Dieldrin b-BHC chlordane Chlordane (cis) Chlordane (trans) d-BHC	mg/kg	0.03 0.03 0.03 0.03 0.03 0.03 0.03	4.8			<0.05 0.6 <0.05 <0.05 2 <0.1		<0.05 <0.05 <0.1 - - <0.05	- - - -	- - - - -	- - - - -	<0.05 <0.05 <0.1 - - <0.05	- - - -	- - - - -	- - - -	- - - - -	- - - - - -	<0.05 - <0.05 <0.05 <0.05	- - - -
rganochlorine Pesticides 4,4-DDE a-BHC Aldrin Aldrin + Dieldrin b-BHC	mg/kg mg/kg mg/kg mg/kg mg/kg mg/kg mg/kg	0.03 0.03 0.03 0.03 0.03 0.03	4.8			<0.05 0.6 <0.05 <0.05 2 <0.1 -	- - - -	<0.05 <0.05 <0.1	- - - -	- - -		<0.05 <0.05 <0.1	- - - -		- - - -	- - - -	- - - -	<0.05 - <0.05 <0.05	- - - -



Table R3 Summary of Analytical Results for Soil Samples – Classification Criteria (6 of 15)

				Sample Name 991/SB07_ Sample Location SB07 Sample Depth 0.1-0.2 Monitoring_Round	0.1_0.2 991/SB07_0.4 SB07 0.4-0.5	_0.5 991/SB08_0.0_ SB08 0-0.1	0.1 991/SB08_0.7_0 SB08 0.7-0.8	0.8 991/SB08_1.3_1 SB08 1.3-1.4	.4 991/SB09_0.0_0 SB09 0-0.1	0.1 991/SB10_0.4_0 SB10 0.4-0.5	0.5 991/SB10_0.8_0 SB10 0.8-0.9	0.9 991/SB11_0.0_0 SB11 0-0.1	0.1 991/SB12_0.0_0 SB12 0-0.1	0.1 991/SB12_0.5_0 SB12 0.5-0.6	991/SB12_0.6_0 SB12 0.6-0.7	BH1 0	BH1-0.4 BH1 0.4 Due Dilligence
			EPAVic Cat C EPAVic Fill Uppe () Upper Limit (TC1) Limit (TC0)	SampleComments FILL Sample Date 20/05/2020	FILL 20/05/2020	FILL 20/05/2020	FILL 20/05/2020	NAT 20/05/2020	FILL 20/05/2020	FILL 20/05/2020	NAT 20/05/2020	FILL 20/05/2020	FILL 20/05/2020	NAT 20/05/2020	NAT 20/05/2020	29/03/2011	29/03/2011
Analyte	Units EG		, opper Emilit (101)	Leadiled X 20													
DDT+DDE+DDD	mg/kg 0.0		50	40 <0	.05 -	<0.05	-			<0.05	-	_	-	-	-		-
Dieldrin	mg/kg 0.0	03			.05 -	<0.05	-	-	-	<0.05	-	-	-	-	-	<0.05	-
Endosulfan Endosulfan I	mg/kg 0.0 mg/kg 0.0			<0		<0.05	-	-	-	<0.05	-			-		<0.05	-
Endosulfan II	mg/kg 0.0				.05 -	<0.05	-	-	-	<0.05	-	-	-	-	-	<0.05	-
Endosulfan sulphate Endrin	mg/kg 0.0 mg/kg 0.0				.05 -	<0.05 <0.05			-	<0.05 <0.05		-				<0.05 <0.05	
Endrin aldehyde	mg/kg 0.0	03		<0	.05 -	<0.05	-	-	-	<0.05	-	-	-	-	-	<0.05	-
Endrin ketone g-BHC (Lindane)	mg/kg 0.0 mg/kg 0.0			<0	.05 -	<0.05 <0.05		-	-	<0.05 <0.05		-	-			<0.05 <0.05	-
Heptachlor	mg/kg 0.0		1.2		.05 -	<0.05	-	-	-	<0.05	-	-	-	-	-	<0.05	-
Heptachlor epoxide Methoxychlor	mg/kg 0.0 mg/kg 0.0				.05 -	<0.05 <0.05	-	-	-	<0.05 <0.05	-	-	-	-	-	<0.05 <0.2	-
Toxaphene	mg/kg 0.0				1 -	<1		<u> </u>	-	<1		-				-0.2	
PAH Panza/hui)fluaranthana				.,		-0.5	4	-0 E	2.2	4.0	-0 E	-0.5	0.7		-0.5		
Benzo(b+j)fluoranthene PAH/PhenoIs	mg/kg 0.5	0		<(1.5 2.4	<0.5	1	<0.5	2.3	1.6	<0.5	<0.5	2.7	-	<0.5	-	-
2,4-dimethylphenol	mg/kg 0.5				1.5 -	<0.5	-	-	-	<0.5	-	-	-	-	-	<0.5	-
2,4-dinitrophenol 2-methylphenol	mg/kg 5 mg/kg 0.2			<(5 -	<5 <0.2	-	-	•	<5 <0.2	<u>-</u>	-	-	-	-	<0.5	-
2-nitrophenol	mg/kg 0.5				1 -	<1				<1				-		<0.5	
3-&4-methylphenol	mg/kg 0.4				1.4 -	<0.4	-	-	-	<0.4	-	-	-	-	-	<1	-
4,6-Dinitro-2-methylphenol 4-chloro-3-methylphenol	mg/kg 5 mg/kg 0.0			<	5 - 1 -	<5 <1	-			<5 <1		-				<0.5	-
4-nitrophenol	mg/kg 5				5 -	<5	-	-	-	<5	-	-	-	-	-	-	-
Acenaphthene	mg/kg 0.5			<(0.5 <0.5 0.5 0.5	<0.5 <0.5	<0.5 <0.5	<0.5 <0.5	<0.5 0.5	<0.5 <0.5	<0.5 <0.5	<0.5 <0.5	<0.5 <0.5	-	<0.5 <0.5	<0.5 <0.5	<0.5 <0.5
Acenaphthylene Anthracene	mg/kg 0.5 mg/kg 0.5			<(<0.5	<0.5	<0.5	0.8	0.8	<0.5	<0.5	0.7	<u>-</u>	<0.5	<0.5	<0.5
Benz(a)anthracene	mg/kg 0.5				1.5 2.3	<0.5	1.1	<0.5	2.4	1.7	<0.5	<0.5	2.6	-	<0.5	1.1	<0.5
Benzo(a) pyrene Benzo(b+k)fluoranthene	mg/kg 0.5 mg/kg 0.5		5 1		. 3.2	<0.5	1.3	<0.5 -	3.1	1.9	<0.5	<0.5	3.5	<u>-</u>	<0.5	1.3	<0.5
Benzo(b)fluoranthene	mg/kg 0.5 mg/kg 0.5				· -								-			1.6	<0.5
Benzo(g,h,i)perylene	mg/kg 0.5).5 1.8	<0.5	0.9	<0.5	1.6	<0.5	<0.5	<0.5	1.9	-	<0.5	1	<0.5
Benzo(k)fluoranthene Chrysene	mg/kg 0.5 mg/kg 0.5			<(1.5 2.7 1.5 2.7	<0.5 <0.5	1.1	<0.5 <0.5	2.8	1.9 1.5	<0.5 <0.5	<0.5 <0.5	3.1	-	<0.5 <0.5	0.6 1.1	<0.5 <0.5
Dibenz(a,h)anthracene	mg/kg 0.5				1.5 <0.5		<0.5	<0.5	0.6	<0.5	<0.5	<0.5	0.6	-	<0.5	<0.5	<0.5
Fluoranthene	mg/kg 0.5			<(0.8	2.4	<0.5	5.1	4.2	<0.5	<0.5	5.3 <0.5	-	<0.5	2.4 <0.5	<0.5
Fluorene Indeno(1,2,3-c,d)pyrene	mg/kg 0.5 mg/kg 0.5			<(<0.5 <0.5	<0.5	<0.5 <0.5	<0.5 1.3	<0.5 <0.5	<0.5 <0.5	<0.5 <0.5	1.6	<u>-</u>	<0.5 <0.5	0.8	<0.5 <0.5
Naphthalene	mg/kg 0.5	5		<(0.5	<0.5	<0.5	<0.5	<0.5	<0.5	<0.5	<0.5	<0.5	-	<0.5	<0.5	<0.5
PAHs (Sum of total) Phenanthrene	mg/kg 0.5 mg/kg 0.5		100	<(1.5 30.5 1.5 2	1.6 <0.5	13.1	<0.5 <0.5	30.4 1.7	20.5	<0.5 <0.5	<0.5 <0.5	32.6 1.6		<0.5 <0.5	1.2	<0.5
Phenol	mg/kg 0.5			<(<0.5	- 0.9		- 1.7	<0.5		-	-	-		<0.5	-
Pyrene	mg/kg 0.5	5		<(0.5 5.7	0.8	2.4	<0.5	5.6	3.8	<0.5	<0.5	5.9	-	<0.5	2.5	<0.5
Phenolics Phenols (Total Halogenated)	mg/kg 0.0	03		<	1 -	<1	-			<1	-		-	-			-
Phenols (Total Non Halogenated)	mg/kg 1			<',		<20	-	-	-	<20	-	-	-	-	-	-	-
Polychlorinated Biphenyls	malka 0.1	1		<(11	<0.1	_			<0.1							
Arochlor 1016 Arochlor 1221	mg/kg 0.1 mg/kg 0.1			<(<0.1		<u> </u>	-	<0.1	-	-	-		-	-	-
Arochlor 1232	mg/kg 0.1	1		<(.1 -	<0.1	-	-	-	<0.1	-	-	-	-	-	-	-
Arochlor 1242 Arochlor 1248	mg/kg 0.1 mg/kg 0.1			<().1 -).1 -	<0.1 <0.1			-	<0.1 <0.1	-	-		-	-	-	-
Arochlor 1254	mg/kg 0.1			<(1.1 -	<0.1	-	-		<0.1	-	-	<u> </u>	-	-	-	-
Arochlor 1260 PCBs (Sum of total)	mg/kg 0.1		0 3		.1 -	<0.1	-	-	-	<0.1	-	-	-	-	-	-0.15	-
Solvents	mg/kg 0.1	U	0 2	<().1 -	<0.1	-	-	-	<0.1	-	-	-	-	-	<0.15	-
Methyl Ethyl Ketone	mg/kg 0.5).5 -	<0.5	-	-	-	<0.5	-	-	-	-	-	-	-
4-Methyl-2-pentanone Acetone	mg/kg 0.5 mg/kg 0.5).5 - 1.5 -	<0.5 <0.5	-	-	-	<0.5 <0.5	-	-	-	-	-	-	-
Allyl chloride	mg/kg 0.5 mg/kg 0.5				1.5 -	<0.5		<u> </u>	-	<0.5	-	-	<u> </u>			-	-
Carbon disulfide	mg/kg 0.5).5 -	<0.5	-	-	-	<0.5	-	-	-	-	-	-	-
Total Petroleum Hydrocarbons (TPHs) C10-C16	mg/kg 50			<1	50 <50	<50	<50	<50	<50	<50	<50	<50	<50		<50		_
C16-C34	mg/kg 10	0		<1	00 180	130	140	<100	190	290	<100	<100	210	-	<100	-	-
C34-C40 F2-NAPHTHALENE	mg/kg 10				00 <100		<100	<100	<100	<100	<100	<100	<100	-	<100	-	-
C6 - C9	mg/kg 50 mg/kg 10		650 100		50 <50	<50 -	<50 -	<50 -	<50 -	<50 -	<50 -	<50 -	<50 -		<50 -	<10	<10
C10 - C14	mg/kg 50				-	-	-	=	-	-	-	-	-	-	-	<50	<50
C15 - C28 C29-C36	mg/kg 10 mg/kg 10					-	-	-	-	-	-	-	-	-	-	<100 140	<100 <100
+C10 - C36 (Sum of total)	mg/kg 10 mg/kg 50		10000 1000			<u> </u>		-		<u>-</u>			<u> </u>		<u>-</u>	140	<50
C10 - C40 (Sum of total)	mg/kg 50			<1		130	140	<100	190	290	<100	<100	210	-	<100	-	-
C6-C10	mg/kg 20			< 2	20 <20	<20	<20	<20	<20	<20	<20	<20	<20	-	<20	-	-



Table R3 Summary of Analytical Results for Soil Samples – Classification Criteria (7 of 15)

					Sample Name BH10-0.01 Sample Location BH10 Sample Depth 0.01 Monitoring, Round Soil Classification SampleComments 23-Jun-11 Sample Date 16/06/2011	BH10-0.7 BH10 0.7 Soil Classification 23-Jun-11 16/06/2011	BH11-0.2 BH11 0.2 Soil Classification 23-Jun-11 16/06/2011	BH11-0.4 BH11 0.4 Soil Classification 23-Jun-11 16/06/2011	BH12-0.0 BH12 0 Soil Classification 23-Jun-11 16/06/2011	BH12-0.7 BH12 0.7 Soil Classification 23-Jun-11 16/06/2011	BH13-0.0 BH13 0 Soil Classification 23-Jun-11 20/06/2011	BH13-0.5 BH13 0.5 Soil Classificatio 23-Jun-11 20/06/2011	BH14-0.0 BH14 0 Soil Classification 23-Jun-11 20/06/2011	BH14-0.5 BH14 0.5 Soil Classification 23-Jun-11 20/06/2011	BH15-0.1 BH15 0.1 Soil Classification 23-Jun-11 20/06/2011	BH15-0.4 BH15 0.4 Soil Classification 23-Jun-11 20/06/2011	BH16-0.1 BH16 0.1 Soil Classification 23-Jun-11 20/06/2011	BH16-0.6 BH16 0.6 Soil Classification 23-Jun-11 20/06/2011
			EPAVic Cat C Upper Limit (TC1)			10/00/2011	10/00/2011	10/00/2011	10/00/2011	10/00/2011	20/00/2011	20/00/2011	20/00/2011	20/00/2011	20/00/2011	20/00/2011	20/00/2011	20/00/2011
			oppor Emili (101)	Lillie (100)	Ecacied X 20													
alyte	Units EQ	L																
Benzo(a)pyrene TEQ calc (LOR)	mg/kg 0.5				-	-	-	-	-	-	-	-	-	-	-	-	-	-
Benzo(a)pyrene TEQ calc (Zero) CEC	mg/kg 0.5 meq/100g 0.0				-	-			-	-	-	-	-		-	-	-	-
Mass of test sample	g				-	-	-	-	-	-	-	-	-	-	-	-	-	-
Organochlorine pesticides EPAVic	mg/kg			1	<1.08					<0.6	1.73	-	-			-	<0.6	
Other organochlorine pesticides EPAVic	mg/kg	50	10		<0.78	-	-	-	-	<0.39	0.5	-	-	-	-	-	<0.39	-
Vic EPA IWRG 621 OCP (Total)* Vic EPA IWRG 621 Other OCP (Total)*	mg/kg 0.03 mg/kg 0.03				<0.06 <0.06	-	-		-	<0.03 <0.03	1.31 0.14	-	-	-	-	<u>-</u>	<0.03 <0.03	-
lycyclic Aromatic Hydrocarbons (PAHs)	ingring oils																	
Polycylic aromatic hydrocarbons EPAVic	mg/kg			20	4.1	<8	10.95	<8	54.35	<7	19.7	<8	76.85	<8	<8	<8	3.75	<8
Phenols (non-halogenated) EPAVic	mg/kg	2200	560	60	280 <24	-	=	-	=	<24	<24	=	=	-	-	-	<24	-
Phenols(halogenated) EPAVic	mg/kg	320	10	1	40 <0.62	-	-	-	-	<0.45	<0.62	-	-	-	-	-	<0.45	-
2-Cyclohexyl-4.6-dinitrophenol	mg/kg 5				<5	-	-	-	-	<5	<5	-	-	-	-	-	<5	-
Vic EPA IWRG 621 CHC (Total)*	mg/kg 0.5				-	-	-	-	-	-	-	-	-	-	_	-	-	-
Vic EPA IWRG 621 Other CHC (Total)*	mg/kg 0.5					-	-	-	-	-	-	-	-	-	-	-	-	-
Platile Organic Compounds - U Sum of monocyclic aromatic hydrocarbons	mg/kg 0.2				<0.2	-		-	-	<0.2	<0.2	-					<0.2	
Sum of other chlorinated hydrocarbons	mg/kg 0.0	1			<0.01	-	-	-	-	<0.01	<0.01	-	-	-	-	-	<0.01	-
Sum of volatile chlorinated hydrocarbons bestos	mg/kg 0.0	1			<0.01	-	-	-	-	<0.01	<0.01	-	-	-	-	-	<0.01	-
FA- Comment	Comment				-	-	-	-	-	-	-	-	-	-	-	-	-	-
ACM - Comment Asbestos fibres	Comment				-	-	-	-	-	-	-	-	-	-	-	-	-	-
Asbestos from ACM in Soil	%w/w				-	-	-	-	=	-	-	=	=	-	-	-	-	-
Asbestos from FA & AF in Soil AF - Comment	%w/w Comment				-	-	-	-	-	-		-	-			-	-	-
Organic Fibres - Comment	Comment				-	-	-	-	-	-	-	-	-	-	-	-	-	-
Mass ACM Mass AF	g g				-	-	-	-		-		-	-	-	-		-	-
Mass Asbestos in ACM	g				-	-	-	-	-	-	-	-	-	-	-	-	-	-
Mass Asbestos in AF Mass Asbestos in FA	g g				-	-	-	-	-	-		-	-			-	-	-
Mass Asbestos in FA & AF	g				-	-	-	-	=	-	-	-	-	-	-	-	-	-
Mass FA Respirable Fibres - Comment	g Comment				-	-	-	<u> </u>	-	-		-	-		-	-	-	-
Synthetic Fibres - Comment	Comment				-	-	-	-	-	-	-	-	-	-	-	-	-	-
EX Benzene	mg/kg 0.1	16	4	1	2 <0.2	-	-	-	-	<0.2	<0.2	-	-	-	-	-	<0.2	
Ethylbenzene	mg/kg 0.1				<0.5	-	-	-	-	<0.5	<0.5	-	-	-	-	-	<0.5	-
Toluene Xylene (m & p)	mg/kg 0.1 mg/kg 0.2				<0.5 <0.5	-	-		-	<0.5 <0.5	<0.5 <0.5	-	-	-	-	-	<0.5 <0.5	
Xylene (o)	mg/kg 0.1				<0.5	-	-	-	-	<0.5	<0.5	-	-	-	-	-	<0.5	-
Xylene Total C6-C10 less BTEX (F1)	mg/kg 0.3 mg/kg 20				<0.5					<0.5	<0.5	-	-	-	-	-	<0.5 -	
Ilorinated Hydrocarbons	malka			1	×0.60					-0.60	-0.60						<0.68	
Other chlorinated hydrocarbons EPAVic	mg/kg mg/kg	50	10	'	<0.64					<0.68	<0.68		-			<u> </u>	<0.64	-
1,1,1,2-tetrachloroethane 1,1,1-trichloroethane	mg/kg 0.0				<0.01 <0.01	-	-	-	-	<0.01 <0.01	<0.01 <0.01		-	-	-	-	<0.01 <0.01	-
1,1,2,2-tetrachloroethane	mg/kg 0.0	2			<0.02	-	-		-	<0.02	<0.02	-		-	-		<0.02	-
1,1,2-trichloroethane 1,1-dichloroethane	mg/kg 0.0- mg/kg 0.5				<0.04	-	-	-	-	<0.04	<0.04	-	-	-	-	-	<0.04	-
1,1-dichloroethene	mg/kg 0.0	1			<0.01	-	-		-	<0.01	<0.01	-	-	-	-	-	<0.01	-
1,2,3-trichloropropane 1,2-dichloroethane	mg/kg 0.5 mg/kg 0.0				- <0.02	-	-	-	-	<0.02	<0.02	-	-	-	-	-	<0.02	-
1,2-dichloropropane	mg/kg 0.5				-0.02	-	-		-	-0.02	-	-		-	-		-0.02	-
1,3-dichloropropane Bromochloromethane	mg/kg 0.5 mg/kg 0.5				-	-	-	-	-	-	-	-	-	-	-	-	-	-
Bromodichloromethane	mg/kg 0.5				-	-	-	- -	-	-	-	-		-	-	-	-	-
Bromoform Carbon tetrachloride	mg/kg 0.5 mg/kg 0.0				- <0.01	-	-	-	-	<0.01	<0.01	-	-	-	-	-	<0.01	-
Chlorodibromomethane	mg/kg 0.5				-	-	-		-		-	-	-	-	-			-
Chloroethane Chloroform	mg/kg 0.5 mg/kg 0.0				<0.02	-	-	-	-	<0.02	<0.02	-	-	-	-	-	<0.02	-
Chloromethane	mg/kg 0.5				-	-	-	- -	-	-	-	-	÷	-	-	-	-	÷
cis-1,2-dichloroethene cis-1,3-dichloropropene	mg/kg 0.0 mg/kg 0.5				<0.01	-	-	-	-	<0.01	<0.01	-	-	-	-	-	<0.01	-
Dibromomethane	mg/kg 0.5				-	-	-	-	-	-	-	-	-	-	-	-	-	-
Dichloromethane Hexachlorobutadiene	mg/kg 0.4 mg/kg 0.0		2.8		<0.4 1.4 <0.02	-	-	-	-	<0.4 <0.02	<0.4 <0.02	-	-		-		<0.4	-
Trichloroethene	mg/kg 0.0	2			<0.02	-		-	-	<0.02	<0.02	-		-	-	-	<0.02	-
Tetrachloroethene trans-1,2-dichloroethene	mg/kg 0.00 mg/kg 0.00				<0.02 <0.02	-	-	-	-	<0.02 <0.02	<0.02 <0.02	-	-	-			<0.02 <0.02	-
trans-1,3-dichloropropene	mg/kg 0.5				-	-	-	-	-	-	-	-	-	-	-	-	-	-
Vinyl chloride	mg/kg 0.0	2 4.8	1.2		0.6 <0.02	-	-	-	-	<0.02	<0.02	-	-	-	-	-	<0.02	-
1,2,4-trichlorobenzene	mg/kg 0.0				<0.01	-	-	-	-	<0.01	<0.01	-	-	-	-	-	<0.01	-
1,2-dichlorobenzene 1,3-dichlorobenzene	mg/kg 0.03 mg/kg 0.5				<0.02	-	-	-	-	<0.02	<0.02	-	-	-	-	-	<0.02	-
1,4-dichlorobenzene	mg/kg 0.0	2			<0.02	-	-	-	-	<0.02	<0.02	-	-	-	-	-	<0.02	-
4-chlorotoluene	mg/kg 0.5				_	-	_	-	-	-	-	-	-	_	_	_	-	_



Table R3 Summary of Analytical Results for Soil Samples – Classification Criteria (8 of 15)

						Sample Name BH10-0.01 Sample Location BH10 Sample Depth 0.01 Monitoring_Round Soil Classifica SampleComments 23-Jun-11 Sample Date 16/06/2011	BH10-0.7 BH10 0.7 tion Soil Classificatio 23-Jun-11 16/06/2011	BH11-0.2 BH11 0.2 Soil Classification 23-Jun-11 16/06/2011	BH11-0.4 BH11 0.4 n Soil Classification 23-Jun-11 16/06/2011	BH12-0.0 BH12 0 Soil Classification 23-Jun-11 16/06/2011	BH12-0.7 BH12 0.7 Soil Classification 23-Jun-11 16/06/2011	BH13-0.0 BH13 0 Soil Classification 23-Jun-11 20/06/2011	BH13-0.5 BH13 0.5 Soil Classification 23-Jun-11 20/06/2011	BH14-0.0 BH14 0 Soil Classification 23-Jun-11 20/06/2011	BH14-0.5 BH14 0.5 n Soil Classification 23-Jun-11 20/06/2011	BH15-0.1 BH15 0.1 Soil Classification 23-Jun-11 20/06/2011	BH15-0.4 BH15 0.4 Soil Classification 23-Jun-11 20/06/2011	BH16-0.1 BH16 0.1 Soil Classification 23-Jun-11 20/06/2011	BH16-0.6 BH16 0.6 Soil Classificat 23-Jun-11 20/06/2011
			EPAVic Cat B pper Limit (TC2)	EPAVic Cat C Upper Limit (TC1)	EPAVic Fill Uppe Limit (TC0)														
nalyte	Units	EQL																	
Bromobenzene	mg/kg	0.5				_			-			-	-	-	-		-	-	-
Chlorobenzene	mg/kg	0.02				<0.02	-	-	-	-	<0.02	<0.02	-	-	-	-	-	<0.02	-
Hexachlorobenzene	mg/kg	0.03				<0.06	-	-	-	-	<0.03	<0.06	-	-	-	-	-	<0.03	-
Independent Hydrocarbons 1,2-dibromoethane	mg/kg	0.5				-	-	-		-		-				-			
Bromomethane	mg/kg	0.5				-	-	-	-				-	-			-	-	
Dichlorodifluoromethane	mg/kg	0.5				-	-	-	-	-	-	-	-	-	-	-	-	-	-
lodomethane	mg/kg	0.5				-	-	-	-	-	-	-	-	-	-	-	-	-	-
Trichlorofluoromethane	mg/kg	0.5				-	-	-	-	-	-	-	-	-	-	-	-	-	-
logenated Phenols 2,3,5,6-Tetrachlorophenol	mg/kg	0.03				<0.06	-	-	-	-	<0.03	<0.06	-			-	-	<0.03	_
2,4,5-trichlorophenol	mg/kg	0.05				<0.06					<0.05	<0.06				-		<0.05	-
2,4,6-trichlorophenol	mg/kg	0.05				<0.06	-	-	-	-	<0.05	<0.06	-	-	-	-	-	<0.05	-
2,4-dichlorophenol	mg/kg	0.03				<0.06		-	-	-	<0.03	<0.06	-	-	-	-	-	<0.03	-
2,6-dichlorophenol 2.3.4.5 & 2.3.4.6-Tetrachlorophenol	mg/kg	0.03				<0.06		-	-	-	<0.03	<0.06	-	-	-	-	-	<0.03	-
2-chlorophenol	mg/kg mg/kg	0.05				<0.12 <0.06		-	-	-	<0.05 <0.03	<0.12 <0.06	-			-	-	<0.05 <0.03	-
Pentachlorophenol	mg/kg	0.03				<0.2					<0.2	<0.2				-		<0.03	
tetrachlorophenols	mg/kg	10				-	-	-	-	-	-	-	-	-	-	-	-	-	-
erbicides																			
Dinoseb	mg/kg	5				<5	-	-	-	-	<5	<5	-	-	-	-	-	<5	-
rganics % Moisture	%	1				-	-			-		-				-			
Cyanide Total	mg/kg	1	10000	2500	50	160 <1	-	-	-	-	<1	2	-	-	-		-	<1	-
Fluoride	mg/kg	40	40000	10000	450	3000 <40	-	-	-	-	220	360	-	-	-	-	-	180	-
Moisture Content (dried @ 103°C)	%	1				5.5	21.2	6.8	4.4	14	23.4	11.5	19.9	17.6	13.8	6.3	16.5	6.1	16.8
pH (aqueous extract)	pH_Units	0.1				-	-	-	-	-	-	-	-	-	-	-	-	-	-
Manage dia secondia budance base 500//			240	70	7	40.7					<2.7	-0.7						-0.7	
Monocylic aromatic hydrocarbons EPAVic 1,2,4-trimethylbenzene	mg/kg mg/kg	0.5	240	70	/	<2.7		-			<2.1 -	<2.7			<u> </u>	-		<2.7	-
Total MAH	mg/kg	0.5				-	-	-		-		-		-	-	-		-	
1,3,5-trimethylbenzene	mg/kg	0.5				-	-	-	-	-	-	-	-	-	-	-	-	-	-
Isopropylbenzene	mg/kg	0.5				-	-	-	-	-	-	-	-	-	-	-	-	-	-
Styrene	mg/kg	0.5				<0.5	-	-	-	-	<0.5	<0.5	-	-	-	-	-	<0.5	-
etals Arsenic	mg/kg	2	2000	500	20	14 6	7	<5	<5	10	8	8	10	9	10	<5	<5	<5	13
Barium	mg/kg	10	2000	300	20	- 14	-	-	-	-	-	-	-	-	-	-	-	-	- 13
Beryllium	mg/kg	1				-	-	-	-	-	-	-	-	-	-	-	-	-	-
Cadmium	mg/kg	0.4	400	100	3	4 <1	<1	<1	<1	2	<1	2	<1	<1	<1	<1	<1	<1	<1
Chromium (hexavalent)	mg/kg	0.5	2000	500	1	100 <0.5	<0.5	<0.5	<0.5	<0.5	<0.5	<0.5	<0.5	<0.5	<0.5	<0.5	<0.5	<0.5	<0.5
Chromium (III+VI)	mg/kg	2				<u> </u>	-	-	-	-	-	-	-	-	-	-	-	-	-
Cobalt Copper	mg/kg mg/kg	5	20000	5000	100	4000 15	- 5	12	- <5	313	13	148	10	57	- <5	26	<u>-</u> <5	29	- <5
Lead	mg/kg	5	6000	1500	300	20 381	10	186	17	1360	51	1180	38	646	15	<5	15	7	11
Manganese	mg/kg	5				-	-	-	-	-	-	-	-	-	-	-	-	-	-
Mercury	mg/kg	0.1	300	75	1	2 0.5	<0.1	0.3	<0.1	1.1	0.1	0.7	0.1	0.5	<0.1	<0.1	0.1	<0.1	<0.1
Molybdenum	mg/kg	2	4000	1000	40	100 <2	<2	<2	<2	<2	<2	<2	<2	<2	<2	<2	<2	<2	<2
Nickel Selenium	mg/kg	2	12000 200	3000 50	60 10	40 5 20 <5	6 <5	3	<2 <5	15 <5	8 <5	11 <5	15 <5	10 <5	9 <5	94 <5	7 <5	91 <5	8 <5
Silver	mg/kg mg/kg	0.2	720	180	10	200 <2	<2	<2	<2	<2	<2	<2	<2	<2	<2	<2	<2	<2	<2
Tin	mg/kg	5	,20	500	50	7	<5	<5	<5	40	<5	42	<5	26	<5	<5	<5	<5	<5
Vanadium	mg/kg	5				-	-	-	-	-	-	-	-	-	-	-	-	-	-
Zinc	mg/kg	5	140000	35000	200	6000 321	11	114	19	1350	56	840	1060	231	23	50	12	54	8
ganochlorine Pesticides		0.05										- 10							
4,4-DDE a-BHC	mg/kg	0.05				<0.06 <0.06		-	-	-	<0.05	0.46	-	-	-	-	-	<0.05	-
Aldrin	mg/kg mg/kg	0.03				<0.06 <0.06			-	-	<0.03 <0.03	<0.06 <0.06	-			-	-	<0.03	-
Aldrin + Dieldrin	mg/kg	0.03	4.8	1.2		0.6 <0.06			-	-	<0.03	0.49	-			-	-	<0.03	
b-BHC	mg/kg	0.03				<0.06		-	-	-	<0.03	<0.06	-	-	-	-	-	<0.03	-
chlordane	mg/kg	0.03	16	4		2 <0.06	-	-	-	=	< 0.03	0.14	=	-	-	-	-	<0.03	-
Chlordane (cis)	mg/kg	0.03				<0.06		-	-	-	<0.03	0.06	-	-	-	-	-	<0.03	
OLL L (I)	mg/kg	0.03				<0.06	-	-	-	-	< 0.03	0.08	-	-	-	-	-	< 0.03	-
Chlordane (trans) d-BHC DDD	mg/kg mg/kg	0.03 0.05				<0.06 <0.06		-	-	-	<0.03 <0.05	<0.06 <0.06	-	-		-	-	<0.03 <0.05	-



Table R3 Summary of Analytical Results for Soil Samples – Classification Criteria (9 of 15)

						Sample Name BH1I Sample Location BH1I Sample Depth 0.01 Monitoring_Round Soil SampleComments 23-J	0 Classification lun-11	23-Jun-11	BH11-0.2 BH11 0.2 Soil Classification 23-Jun-11	BH11-0.4 BH11 0.4 Soil Classification 23-Jun-11	23-Jun-11	BH12-0.7 BH12 0.7 Soil Classification 23-Jun-11	BH13-0.0 BH13 0 Soil Classification 23-Jun-11	23-Jun-11	BH14-0.0 BH14 0 Soil Classification 23-Jun-11	BH14-0.5 BH14 0.5 Soil Classification 23-Jun-11	BH15-0.1 BH15 0.1 Soil Classification 23-Jun-11	BH15-0.4 BH15 0.4 Soil Classification 23-Jun-11	BH16-0.1 BH16 0.1 Soil Classification 23-Jun-11	BH16-0.6 BH16 0.6 Soil Classification 23-Jun-11
				EPAVic Cat C			16/2011	16/06/2011	16/06/2011	16/06/2011	16/06/2011	16/06/2011	20/06/2011	20/06/2011	20/06/2011	20/06/2011	20/06/2011	20/06/2011	20/06/2011	20/06/2011
			Opper Limit (102)	Upper Limit (TC1)	Limit (TC0)	Leached x 20														
Analyte	Units	EQL																		
DDT+DDE+DDD Dieldrin	mg/kg mg/kg	0.05		50		40	<0.06 <0.06	-	-	-	-	<0.05 <0.03	0.68 0.49	-	-	-	-	-	<0.05 <0.03	-
Endosulfan	mg/kg	0.03					<0.06	-				<0.03	<0.06	-	-		-	-	<0.03	
Endosulfan I Endosulfan II	mg/kg	0.05					<0.06	-	-	-	-	<0.03	<0.06	-	-	-	-	-	<0.03	-
Endosulfan sulphate	mg/kg mg/kg	0.03					<0.06	-				<0.03	<0.06		-		-	-	<0.03	-
Endrin Endrin aldehyde	mg/kg mg/kg	0.03					<0.06 <0.06	-	-	-	-	<0.03 <0.03	<0.06 <0.06	-	-	-	-	-	<0.03 <0.03	-
Endrin ketone	mg/kg	0.05					-0.00					-	-					-		
g-BHC (Lindane)	mg/kg	0.03		1.2		0.6	<0.06	-	-	-	-	<0.03	<0.06	-	-	-	-	-	<0.03	-
Heptachlor Heptachlor epoxide	mg/kg mg/kg	0.03		1.2		0.6	<0.06 <0.06	-	-		-	<0.03 <0.03	<0.06 <0.06		-	-	-	-	<0.03 <0.03	
Methoxychlor	mg/kg	0.03					<0.06	-	-	-	-	<0.03	<0.06	-	-	-	-	-	<0.03	-
Toxaphene PAH	mg/kg	ı					-	-	-	-	-	-	-	-	-	-	-	-	-	-
Benzo(b+j)fluoranthene	mg/kg	0.5					-	-	-	-	-	-	-	-	-	-	-	-	-	-
PAH/PhenoIs 2,4-dimethylphenoI	mg/kg	0.5					<1	-	-	-	-	<1	<1	-	-	-	-	-	<1	-
2,4-dinitrophenol	mg/kg	5					<5	-	-	-	-	<5	<5	-	-	-	-	-	<5	-
2-methylphenol 2-nitrophenol	mg/kg mg/kg	0.2					<1 <1	-	-	-	-	<1 <1	<1 <1			-		-	<1 <1	-
3-&4-methylphenol	mg/kg	0.4					<1	-	-	-	-	<1	<1	-	=	-	-	-	<1	-
4,6-Dinitro-2-methylphenol 4-chloro-3-methylphenol	mg/kg mg/kg	5 0.03					<5 <0.06	-	-	-	-	<5 <0.03	<5 <0.06	-	-	-		-	<5 <0.03	-
4-nitrophenol	mg/kg	5					<5	-	-	-	-	<5	<5	-	-	-	-	-	<5	-
Acenaphthene Acenaphthylene	mg/kg	0.5					<0.5 <0.5	<0.5 <0.5	<0.5 <0.5	<0.5 <0.5	<0.5 1.3	<0.5 <0.5	<0.5 <0.5	<0.5 <0.5	<0.5 1.3	<0.5 <0.5	<0.5 <0.5	<0.5 <0.5	<0.5 <0.5	<0.5 <0.5
Anthracene	mg/kg mg/kg	0.5					<0.5	<0.5	<0.5	<0.5	2.2	<0.5	<0.5	<0.5	2	<0.5	<0.5	<0.5	<0.5	<0.5
Benz(a)anthracene	mg/kg	0.5					<0.5	<0.5	0.9	<0.5	4.2	<0.5	1.9	<0.5	6.2	<0.5	<0.5	<0.5	<0.5	<0.5
Benzo(a) pyrene Benzo(b+k)fluoranthene	mg/kg mg/kg	0.5		5	1	0.02	<0.5	<0.5	<u>1</u>	<0.5 -	4.5	<0.5 <0.5	2.5	<0.5 -	7.4	<0.5	<0.5 -	<0.5	<0.5 <0.5	<0.5 -
Benzo(b)fluoranthene	mg/kg	0.5					-	<0.5	0.8	<0.5	3.7	-	-	<0.5	6.3	<0.5	<0.5	<0.5	-	<0.5
Benzo(g,h,i)perylene Benzo(k)fluoranthene	mg/kg mg/kg	0.5					<0.5	<0.5 <0.5	0.6	<0.5 <0.5	2.9 3.8	<0.5 -	1.6	<0.5 <0.5	5.2 5.8	<0.5 <0.5	<0.5 <0.5	<0.5 <0.5	<0.5	<0.5 <0.5
Chrysene	mg/kg	0.5					<0.5	<0.5	0.9	<0.5	4	<0.5	1.8	<0.5	6.3	<0.5	<0.5	<0.5	<0.5	<0.5
Dibenz(a,h)anthracene Fluoranthene	mg/kg mg/kg	0.5					<0.5 0.5	<0.5 <0.5	<0.5 1.8	<0.5 <0.5	0.7 8.3	<0.5 <0.5	<0.5 3.7	<0.5 <0.5	1.2 11.8	<0.5 <0.5	<0.5 <0.5	<0.5 <0.5	<0.5 0.5	<0.5 <0.5
Fluorene	mg/kg	0.5					<0.5	<0.5	<0.5	<0.5	0.8	<0.5	<0.5	<0.5	<0.5	<0.5	<0.5	<0.5	<0.5	<0.5
Indeno(1,2,3-c,d)pyrene Naphthalene	mg/kg mg/kg	0.5					<0.5 <0.5	<0.5 <0.5	<0.5 <0.5	<0.5 <0.5	2.5 0.7	<0.5 <0.5	1.4 <0.5	<0.5 <0.5	4.3 <0.5	<0.5 <0.5	<0.5 <0.5	<0.5 <0.5	<0.5 <0.5	<0.5 <0.5
PAHs (Sum of total)	mg/kg	0.5		100			1.7	<0.5	9.2	<0.5	54.1	<0.5	22.2	<0.5	76.1	<0.5	<0.5	<0.5	0.5	<0.5
Phenanthrene Phenol	mg/kg	0.5					<0.5 <1	<0.5	0.6	<0.5	6.6	<0.5 <1	1.7	<0.5	6.3	<0.5	<0.5	<0.5	<0.5	<0.5
Pyrene	mg/kg mg/kg	0.5					0.6	<0.5	1.8	<0.5	7.9	<0.5	<1 3.6	<0.5	12	<0.5	<0.5	<0.5	<1 <0.5	<0.5
Phenolics		0.00					-0.00					.0.00	.0.00						-0.00	
Phenols (Total Halogenated) Phenols (Total Non Halogenated)	mg/kg mg/kg	0.03					<0.06 <1	-		-	-	<0.03	<0.06 <1	-	-	-	-	-	<0.03	-
Polychlorinated Biphenyls																				
Arochlor 1016 Arochlor 1221	mg/kg mg/kg	0.1					-	-	-	-	-	-	-	-	-	-	-	-	-	-
Arochlor 1232	mg/kg	0.1					-	-	-	-	-	-	-	-	-	-	-	-	-	-
Arochlor 1242 Arochlor 1248	mg/kg mg/kg	0.1					-	-	-	-	-	-	-	-	-			-	-	-
Arochlor 1254	mg/kg	0.1					-	-	-	-	-	-	-	-	-	-	-	-	-	-
Arochlor 1260 PCBs (Sum of total)	mg/kg mg/kg	0.1		0	2		<0.5	-	-		-	<0.1	<0.5	-	-			-	<0.1	-
Solvents	9.1.9	0.1	Ü	Ü			.0.0													
Methyl Ethyl Ketone 4-Methyl-2-pentanone	mg/kg mg/kg	0.5					-	-	-	-	-	-	-	-	-	-	-	-	-	-
Acetone	mg/kg	0.5						-				-			-		-	-		-
Allyl chloride Carbon disulfide	mg/kg	0.5					-	-	-	-	-	-	-	-	-	-	-	-	-	-
Total Petroleum Hydrocarbons (TPHs)	mg/kg	0.5					-	-	-	-	-	-	-	-	-	-	-	-	-	-
C10-C16	mg/kg	50					<50	-	-	-	-	<50	<50	-	-	-	-	-	<50	-
C16-C34 C34-C40	mg/kg mg/kg	100					<100 <100	-	-	-		<100 <100	190 110	-	-		-	-	<100 <100	-
F2-NAPHTHALENE	mg/kg	50					-	-	-	-	-	-	-	-	-	-	-	-	-	-
C6 - C9 C10 - C14	mg/kg mg/kg	10 50		650	100		<10 <50	-	-	-	-	<10 <50	<10 <50	-	-	-	-	-	<10 <50	-
C15 - C28	mg/kg	100					<100	-	-	<u> </u>	<u> </u>	<100	100	<u> </u>				-	<100	
C29-C36	mg/kg	100		40000	4000		<100	-	-	-	-	<100	120	-	-	-	-	-	<100	-
+C10 - C36 (Sum of total) C10 - C40 (Sum of total)	mg/kg mg/kg	50 50		10000	1000		<50 <50	-	-		-	<50 <50	220 300	-	-	-	-	-	<50 <50	-
C6-C10	mg/kg	20					-	-	-	-	-	-	-	-	-	-	-	-	-	-



Table R3 Summary of Analytical Results for Soil Samples – Classification Criteria (10 of 15)

					Sample Name BH17-0.1 Sample Location BH17 Sample Depth 0.1 Monitoring Round Soil Classification SampleComments 23-Jun-11 Sample Date 20/06/2011	BH17-0.5 BH17 0.5 Soil Classification 23-Jun-11 20/06/2011	BH18-0.1 BH18 0.1 Soil Classification 23-Jun-11 20/06/2011	BH18-0.5 BH18 0.5 Soil Classification 23-Jun-11 20/06/2011	BH19-0.1 BH19 0.1 Soil Classification 23-Jun-11 20/06/2011	BH19-0.5 BH19 0.5 Soil Classification 23-Jun-11 20/06/2011			BH3-0.05 BH3 0.05 Due Dilligence 29/03/2011							
		EPAVic Cat B Upper Limit (TC2	EPAVic Cat C 2) Upper Limit (TC1)	Limit (TC0)	EPAVic Cat C Leached x 20															
Analyte	Units EQI	L																		
Benzo(a)pyrene TEQ calc (LOR)	mg/kg 0.5				-	-	-	-	-	-	-	-	-	-	-	-	-	-	-	-
Benzo(a)pyrene TEQ calc (Zero) CEC	mg/kg 0.5 meq/100g 0.08				-	-	-	-	-	-	-	-	-	-	-	-	-	-	-	-
Mass of test sample	g g				-	-	-	-	-	-	-	-	-	-	-	-	-	-	-	-
OCP Organochlorine pesticides EPAVic	mg/kg			1	-	<0.6	-	-	-	-	-	<1.2	-	-	-	<1.2	<1.2	-	-	<30
Other organochlorine pesticides EPAVic Vic EPA IWRG 621 OCP (Total)*	mg/kg mg/kg 0.00	50	10		-	<0.39 <0.03	-	-	-	-	-	<0.8	-	-	-	<0.8	<0.8	-	-	<20
Vic EPA IWRG 621 Other OCP (Total)*	mg/kg 0.03				-	<0.03	-	-	-	-	-	-	-	-	-	-	-	-	-	-
Polycyclic Aromatic Hydrocarbons (PAHs) Polycylic aromatic hydrocarbons EPAVic	mg/kg			20	<8	<7	<8	20.1	<8	<8	15.1	<8	8.35	<8	30.85	<8	<8	<8	26.7	19.65
Phenols Phenols (non-halogenated) EPAVic	mg/kg	2200	560	60	280 -	<24	-	-	-	-	-	<2	-	-	-	<2	<2	-	-	<2
Phenols(halogenated) EPAVic	mg/kg	320	10	1	40 -	<0.45	-	-	-	-	-	<5	-	-	-	<5	<5	-	-	<5
2-Cyclohexyl-4.6-dinitrophenol	mg/kg 5				-	<5	-	-	-	-	-	-	-	-	-	-	÷	-	-	
Vic EPA IWRG 621 CHC (Total)*	mg/kg 0.5				-	-	-	-	-	-	-	-	-	-	-	-	-	-	-	-
Vic EPA IWRG 621 Other CHC (Total)* Volatile Organic Compounds - U	mg/kg 0.5				-	-	-	-	-	-	-	-	-	-	-	-	-	-	-	-
Sum of monocyclic aromatic hydrocarbons	mg/kg 0.2 mg/kg 0.0°				-	<0.2 <0.01	-	-	-	-	-	-	-	-	-	-	-	-	-	
Sum of other chlorinated hydrocarbons Sum of volatile chlorinated hydrocarbons	mg/kg 0.0° mg/kg 0.0°				-	<0.01								-	-	-		-		-
Asbestos FA- Comment	Comment				-	-	-	-	-	-	-	-	-	-	-	-	-	-	-	
ACM - Comment Asbestos fibres	Comment Comment				-	-		-	-	-	-	-	-	-	-	-	-	-	-	
Asbestos from ACM in Soil	%w/w				-	-	-	-	-	-	-	-	-	-	÷	-	-	-	-	-
Asbestos from FA & AF in Soil AF - Comment	%w/w Comment				-	-	-	-	-	-	-	-	-	-	-	-	-	-	-	-
Organic Fibres - Comment Mass ACM	Comment g				-	-	-	-	-	-	-	-	-	-	-	-	-	-	-	
Mass AF Mass Asbestos in ACM	g g				-	-	-	-	-	-	-	-	-	-	-	-	-	-	-	-
Mass Asbestos in AF	g				-	-	-	-	-	-	-	-	-	-	-	-	-	-	-	-
Mass Asbestos in FA Mass Asbestos in FA & AF	g g				-	-	-			-	-	-	-	-	-	-	-	-	-	
Mass FA Respirable Fibres - Comment	g Comment				-		-				-	-	-		-	-	-		-	
Synthetic Fibres - Comment BTEX	Comment				-	-	-	-	-	-	-	-	-	-	-	-	-	-	-	-
Benzene	mg/kg 0.1		4	1	2 -	<0.2	-	-	-	-	<0.2	<0.2	<0.2	<0.2	<0.2	<0.2	<0.2	<0.2	<0.2	<0.2
Ethylbenzene Toluene	mg/kg 0.1 mg/kg 0.1				-	<0.5 <0.5	-	-	-	-	<0.5 <0.5	<0.5 <0.5	<0.5 <0.5	<0.5 <0.5	<0.5 <0.5	<0.5 <0.5	<0.5 <0.5	<0.5 <0.5	<0.5 <0.5	<0.5 <0.5
Xylene (m & p) Xylene (o)	mg/kg 0.2 mg/kg 0.1				-	<0.5 <0.5	-	-	-	-	<0.5 <0.5	<0.5 <0.5	<0.5 <0.5	<0.5 <0.5	<0.5 <0.5	<0.5 <0.5	<0.5 <0.5	<0.5 <0.5	<0.5 <0.5	<0.5 <0.5
Xylene Total C6-C10 less BTEX (F1)	mg/kg 0.3 mg/kg 20				-	<0.5	-	-	-	-	-	-	-	-	-	-	-	-	-	
Chlorinated Hydrocarbons						.0.00														
Chlorinated hydrocarbons EPAVic Other chlorinated hydrocarbons EPAVic	mg/kg mg/kg	50	10	'	-	<0.68 <0.64	-	-	-	-	-	-	-	-	-	-	-	-	-	
1,1,1,2-tetrachloroethane 1,1,1-trichloroethane	mg/kg 0.0° mg/kg 0.0°				-	<0.01 <0.01	-	-	-	-	-	-	-	-	-	-	-	-	-	-
1,1,2,2-tetrachloroethane 1,1,2-trichloroethane	mg/kg 0.02 mg/kg 0.04				-	<0.02 <0.04	-	-	-	-	-	-	-	-	-	-	-	-	-	-
1,1-dichloroethane 1,1-dichloroethene	mg/kg 0.5				-	-	-	-	-	-	-	-	-	-	-	-	-	-	-	-
1,2,3-trichloropropane	mg/kg 0.0° mg/kg 0.5				-	<0.01		-	-	-		-	-	-	-	-	-	-	-	-
1,2-dichloroethane 1,2-dichloropropane	mg/kg 0.02 mg/kg 0.5				-	<0.02	-	-	-	-	-	-	-	-	-	-	-	-	-	
1,3-dichloropropane Bromochloromethane	mg/kg 0.5 mg/kg 0.5					-	-	-	-	-	-	-	-	-	-	-	-	-	-	
Bromodichloromethane Bromoform	mg/kg 0.5				-	-	-	-	-	-	-	-	-		-	-	-	-	-	-
Carbon tetrachloride	mg/kg 0.5 mg/kg 0.0	1			-	<0.01	-	-	-	-	-	-	-	-	-	-	-	-	-	-
Chlorodibromomethane Chloroethane	mg/kg 0.5 mg/kg 0.5				-		-	-	-	-	-		-	-	-	-		-	-	
Chloroform Chloromethane	mg/kg 0.02 mg/kg 0.5				-	<0.02	-	-	-	-	-	-	-	-	-	-	-	-	-	
cis-1,2-dichloroethene	mg/kg 0.0°	1			-	<0.01	-	-	-	-	-	-	-	-	-	-	-	-	-	-
cis-1,3-dichloropropene Dibromomethane	mg/kg 0.5 mg/kg 0.5				-	-	-	-	-	-	-	-	-	-	-	-	-	-	-	-
Dichloromethane Hexachlorobutadiene	mg/kg 0.4 mg/kg 0.02		2.8		1.4 -	<0.4 <0.02	-	-	-	-	-	-	-	-	-	-	-	-	-	
Trichloroethene Tetrachloroethene	mg/kg 0.02	2			-	<0.02 <0.02	-	-	-	-	-	-	-	-	-	-	-	-	-	-
trans-1,2-dichloroethene	mg/kg 0.02	2			-	<0.02	-	-	-	-	-	-	-	-	•	-	-	-	-	-
trans-1,3-dichloropropene Vinyl chloride	mg/kg 0.5 mg/kg 0.02		1.2		0.6 -	<0.02	-	-	-	-	-	-	-	-	-	-	-	-	-	-
Halogenated Benzenes 1,2,4-trichlorobenzene	mg/kg 0.0°	1			-	<0.01	_	_	-	-	-	-	-	_	-	-	-	-	-	
1,2-dichlorobenzene 1,3-dichlorobenzene	mg/kg 0.02	2			-	<0.02	-	-	-	-	-	-	-	-	-	-	-	-	-	
1,4-dichlorobenzene	mg/kg 0.5 mg/kg 0.02	2			-	<0.02	-	-	-	-	-	-	-	-	-	-	-	-	-	
4-chlorotoluene	mg/kg 0.5				-	-	-	-	-	-	-	-	-	-	-	-	-	-	-	-



Table R3 Summary of Analytical Results for Soil Samples – Classification Criteria (11 of 15)

						Sample Name BH17-0.1 Sample Location BH17 Sample Depth 0.1 Monitoring_Round Soil Classification SampleComments 23-Jun-11 Sample Date 20/06/2011	BH17-0.5 BH17 0.5 Soil Classification 23-Jun-11 20/06/2011	BH18-0.1 BH18 0.1 Soil Classification 23-Jun-11 20/06/2011	BH18-0.5 BH18 0.5 Soil Classification 23-Jun-11 20/06/2011	BH19-0.1 BH19 0.1 Soil Classification 23-Jun-11 20/06/2011	BH19-0.5 BH19 0.5 Soil Classification 23-Jun-11 20/06/2011	BH2-0.1 BH2 0.1 Due Dilligence 29/03/2011	BH2-0.4 BH2 0.4 Due Dilligence 29/03/2011	BH3-0.05 BH3 0.05 Due Dilligence 29/03/2011	BH3-0.45 BH3 0.45 Due Dilligence 29/03/2011	BH4-0.1 BH4 0.1 Due Dilligence	BH4-0.4 BH4 0.4 Due Dilligence 29/03/2011	BH5-0.1 BH5 0.1 Due Dilligence 29/03/2011	BH5-0.65 BH5 0.65 Due Dilligence 29/03/2011	BH6-0.05 BH6 0.05 e Due Dilligence 29/03/2011	
				EPAVic Cat C Upper Limit (TC1)	EPAVic Fill Upper Limit (TC0)	EPAVic Cat C Leached x 20															
nalyte	Units	EQL																			
Bromobenzene	mg/kg	0.5				-	-	-	-	-	_	-		_	_			_	-		_
Chlorobenzene	mg/kg	0.02				-	<0.02	-	-	-						-	-		-		
Hexachlorobenzene	mg/kg	0.03					<0.03	-	_	-	-	-	< 0.05	-	-	-	<0.05	<0.05	-	-	<1.2
logenated Hydrocarbons	0 0																				
1,2-dibromoethane	mg/kg	0.5				-	-	-	-	-	-	-	-	-	-	-	-	-	-	-	-
Bromomethane	mg/kg	0.5				-	-	-	-	-	=	-	-	=	-	-	-	-	-	-	-
Dichlorodifluoromethane	mg/kg	0.5				-	-	-	-	-	-	-	-	-	-	-	-	-	-	-	-
lodomethane	mg/kg	0.5				-	-	-	-	-	-	-	-	-	-	-	-	-	-	-	-
Trichlorofluoromethane	mg/kg	0.5				-	-	-	-	-	-	-	-	-	-	-	-	-	-	-	-
ogenated PhenoIs																					
2,3,5,6-Tetrachlorophenol	mg/kg	0.03				-	< 0.03	-	-	-	-	-	-	-	-	-	-		-	-	-0
2,4,5-trichlorophenol	mg/kg	0.05				-	<0.05 <0.05	-	-	-	-	-	<0.5	-	-	-	<0.5	<0.5 <0.5	-	-	<(
2,4,6-trichlorophenol 2,4-dichlorophenol	mg/kg	0.05					<0.05	<u> </u>	-	-	<u> </u>		<0.5 <0.5	<u> </u>	<u> </u>	-	<0.5 <0.5	<0.5	-	<u> </u>	<(
2,4-dichlorophenol	mg/kg mg/kg	0.03				-	<0.03	-			-		<0.5	-	-		<0.5 <0.5	<0.5	-	-	<(
2.3.4.5 & 2.3.4.6-Tetrachlorophenol	mg/kg	0.05					<0.05	-	-		-			-	-				-	-	
2-chlorophenol	mg/kg	0.03					<0.03			<u> </u>		-	<0.5				<0.5	<0.5			<0
Pentachlorophenol	mg/kg	0.2				-	<0.2	-	-	-	-	-	<2	-	_	-	<2	<2	-	-	<
tetrachlorophenols	mg/kg	10				-	-	-	_	-		-	-	-	_	-	-	_	-	-	
bicides																					
Dinoseb	mg/kg	5				-	<5	-	-	-	-	-	-	-	-	-	-	-	-	-	
ganics																					
6 Moisture	%	1				-	-	-	-	-	-	-	-	-	-	-	-	-	-	-	
Cyanide Total	mg/kg	1	10000	2500	50	160 -	1	-	-	-	-	-	-	-	-	-	-	-	-	-	
Fluoride	mg/kg	40	40000	10000	450	3000 -	160	-	-	-	-	-	-	-	-	-	-	-	-	-	
Moisture Content (dried @ 103°C)	%	1				6.5	17	5.2	10.9	7	17.6	5.9	18.6	9.7	5.4	9.3	14.7	4	24.6	7.6	7
pH (aqueous extract)	pH_Units	0.1				-	-	-	-	-	-	-	-	-	-	-	-	-	-	-	
Monocylic aromatic hydrocarbons EPAVic	malka		240	70	7		<2.7					-2.2	-2.2	~? ?	-2.2	-2.2	-2.2	-2.2	~n n	-2.2	
1,2,4-trimethylbenzene	mg/kg	0.5	240	70	1	-	<2.7 -	-		-		<2.2	<2.2 -	<2.2 -	<2.2 -	<2.2	<2.2	<2.2	<2.2 -	<2.2	<2
Total MAH	mg/kg mg/kg	0.5																			
1,3,5-trimethylbenzene	mg/kg	0.5																			
Isopropylbenzene	mg/kg	0.5					-	-	-	-	-	-	-	-	-	-	_	-	-	-	
Styrene	mg/kg	0.5				-	<0.5	-	-	-	-	-	-	-	-	-	_	_	-	-	
tals	3 3																				
Arsenic	mg/kg	2	2000	500	20	14 <5	6	<5	14	<5	9	<5	13	6	<5	6	10	<5	<5	18	1
Barium	mg/kg	10				-	-	-	-	-	-	70	10	110	<10	90	<10	40	20	220	27
Beryllium	mg/kg	1				-	-	-	-	-	-	<1	<1	<1	<1	<1	<1	<1	<1	<1	<
Cadmium	mg/kg	0.4	400	100	3	4 <1	<1	<1	<1	<1	<1	<1	<1	<1	<1	<1	<1	<1	<1	<1	<
Chromium (hexavalent)	mg/kg	0.5	2000	500	1	100 <0.5	<0.5	<0.5	<0.5	<0.5	<0.5	-	<0.5	-	-	-	<0.5	<0.5	-	-	<
Chromium (III+VI)	mg/kg	2				-	-	-	-	-	-	5	28	6	<2	10	22	4	24	13	1
Cobalt	mg/kg	2				-	-	-	-	-	-	2	4	2	<2	2	3	<2	2	7	
Copper	mg/kg	5	20000	5000	100	4000 25	7	28	59	24	6	68	8	28	<5	50	<5	10	<5	59	4
Lead	mg/kg	5	6000	1500	300	20 <5	41	<5	552	12	10	405	20	770	<5	516	16	133	11	810	11
Manganese	mg/kg	5	200	75	1	-	- 0.4		-	-0.4	- 0.1	70	16	97	<5	91	16	112	18	190	1:
Mercury	mg/kg	0.1	300 4000	75 1000	40	2 <0.1 100 <2	0.1 <2	<0.1 <2	0.6 <2	<0.1 <2	0.1 <2	8.0	<0.1	0.4	<0.1	0.7	<0.1	0.2	<0.1	0.7	0
Molybdenum Nickel	mg/kg mg/kg	2	12000	3000	60	100 <2 40 68	9	81	26	68	8	7	- 8	5	<2	- Ω	- 6	3	7	24	2
Selenium	mg/kg	2	200	50	10	20 <5	<5	<5	<5	<5	<5	-	-		-	-	-	-			
Silver	mg/kg	0.2	720	180	10	200 <2	<2	<2	<2	<2	<2							-			
in	mg/kg	5		500	50	<5	<5	<5	11	<5	<5	-	-	-	_	-	-	-	-	-	
/anadium	mg/kg	5				-	-	-	-	-	-	12	84	14	12	18	63	16	38	18	2
	mg/kg	5	140000	35000	200	6000 41	21	40	631	44	11	344	12	323	<5	353	40	1500	17	661	6
inc																					
	mg/kg	0.05				-	<0.05	-	-	-	-	-	<0.05	-	-	-	<0.05	<0.05	-	-	<
anochlorine Pesticides ,4-DDE		0.03				-	< 0.03	-	-	-	-	-	<0.05	-	-	-	<0.05	<0.05	-	-	<
anochlorine Pesticides 4,4-DDE	mg/kg					-	< 0.03	-	-	-	-	-	< 0.05	-	-	-	<0.05	<0.05	-	-	<1
anochlorine Pesticides ,4-DDE -BHC	mg/kg mg/kg	0.03										-	-	-							
Zinc anochlorine Pesticides 1,4-DDEBHC Aldrin Aldrin + Dieldrin		0.03	4.8	1.2		0.6	<0.03	-	-	-	-	-	-	-	-	-	-	-	-	-	
anochlorine Pesticides 1,4-DDE 3-BHC Aldrin Aldrin + Dieldrin 5-BHC	mg/kg	0.03 0.03 0.03	4.8	1.2			<0.03 <0.03	-	-	-	-	-	<0.05	-	-	-	<0.05	<0.05	-		<
anochlorine Pesticides ,4-DDE ,BHC Ndrin Ndrin + Dieldrin ,BHC hlordane	mg/kg mg/kg mg/kg mg/kg	0.03 0.03 0.03 0.03	4.8	1.2		0.6 -	<0.03 <0.03						<0.05				<0.05 -	<0.05 -			<
anochlorine Pesticides ,4-DDE -BHC Iddrin Iddrin Pieldrin -BHC Iblordane Chlordane Chlordane (cis)	mg/kg mg/kg mg/kg mg/kg mg/kg	0.03 0.03 0.03 0.03 0.03				0.6 - - 2 -	<0.03 <0.03 <0.03	- - -	- - -	- - -	- - -	- - -	<0.05 - <0.05	- - -	- - -	- - -	<0.05 - <0.05	<0.05 - <0.05	- - -	- - -	<.
anochlorine Pesticides ,4-DDE -BHC sldrin sldrin + Dieldrin -BHC hlordane Chlordane (cis)	mg/kg mg/kg mg/kg mg/kg mg/kg mg/kg	0.03 0.03 0.03 0.03 0.03 0.03				0.6 - - 2 - -	<0.03 <0.03 <0.03 <0.03	- - -	- - -	- - -	- - -	- - -	<0.05 - <0.05 <0.05	- - -	- - -	- - -	<0.05 - <0.05 <0.05	<0.05 - <0.05 <0.05	- - -	- - -	< <
nochlorine Pesticides ,4-DDE -BHC Idrin Idrin + Dieldrin -BHC Indrodane chlordane (cis)	mg/kg mg/kg mg/kg mg/kg mg/kg	0.03 0.03 0.03 0.03 0.03				0.6 - - 2 -	<0.03 <0.03 <0.03	- - -	- - -	- - -	- - -	- - -	<0.05 - <0.05	- - -	- - -	- - -	<0.05 - <0.05	<0.05 - <0.05	- - -	- - -	<



Table R3 Summary of Analytical Results for Soil Samples – Classification Criteria (12 of 15)

						Sample Name BH17-0.1 Sample Location BH17 Sample Depth 0.1 Monitoring_Round Soil Classil SampleComments 23-Jun-11 Sample Date 20/06/2011	BH17-0.5 BH17 0.5 ication Soil Classification 23-Jun-11 20/06/2011	BH18-0.1 BH18 0.1 Soil Classification 23-Jun-11 20/06/2011	BH18-0.5 BH18 0.5 Soil Classification 23-Jun-11 20/06/2011	BH19-0.1 BH19 0.1 Soil Classification 23-Jun-11 20/06/2011	BH19-0.5 BH19 0.5 Soil Classification 23-Jun-11 20/06/2011	BH2-0.1 BH2 0.1 Due Dilligence 29/03/2011					BH4-0.4 BH4 0.4 Due Dilligence 29/03/2011				
•				EPAVic Cat C Upper Limit (TC1	EPAVic Fill Upper Limit (TC0)	r EPAVic Cat C Leached x 20															
Analyte	Uni	its EC	QL																		
DDT+DDE+DDD	mg/			50		40 -		-	-	-	-	-	-	-	-	-	-	-	-	-	-
Dieldrin Endosulfan	mg/ mg/					-	<0.03 <0.03	-	-	-		-	<0.05	-	-	-	<0.05	<0.05	-	-	<1.25 -
Endosulfan I	mg/	/kg 0.0	05			-	-	-	-	-	-	-	<0.05	-	-	-	<0.05	<0.05	-	-	<1.25
Endosulfan II Endosulfan sulphate	mg. mg.					-		-	-	-	-	-	<0.05 <0.05	-	-	-	<0.05 <0.05	<0.05 <0.05	-	-	<1.25 <1.25
Endrin	mg/					-							<0.05	-		-	<0.05	<0.05			<1.25
Endrin aldehyde Endrin ketone	mg. mg.					-	<0.03	-	-	-	-	-	<0.05 <0.05	-	-	-	<0.05 <0.05	<0.05 <0.05	-	-	<1.25 <1.25
g-BHC (Lindane)	mg/					-						-	<0.05	-			<0.05	<0.05			<1.25
Heptachlor	mg/			1.2		0.6 -		-	-	-	-	-	<0.05 <0.05	-	-	-	<0.05 <0.05	<0.05 <0.05	-	-	<1.25
Heptachlor epoxide Methoxychlor	mg/ mg/					-			-	-	-	-	<0.05	-	-	-	<0.05	<0.05	-	-	<1.25 <5
Toxaphene	mg/					-	-	-	-	-	-	-	-	-	-	-	-	-	-	-	-
PAH Benzo(b+j)fluoranthene	mg	/kg 0.5	5			-	-	-	-	-	-	-	-	-	-	-	-	-	_	-	-
PAH/PhenoIs													-A E				-0.5	-A F			
2,4-dimethylphenol 2,4-dinitrophenol	mg/ mg/					-			-	-	-	-	<0.5 -	-	-	-	<0.5 -	<0.5	-	-	<0.5 -
2-methylphenol	mg/	/kg 0.2	2			-	<1	-	-	-	-	-	<0.5	-	-	-	<0.5	<0.5	-	-	<0.5
2-nitrophenol 3-&4-methylphenol	mg/ mg/					-		-	-	-		-	<0.5 <1	-	-	-	<0.5 <1	<0.5 <1	-	-	<0.5 <1
4,6-Dinitro-2-methylphenol	mg/	/kg 5				-	<5	-		-	-	-	-	-	-	-	-	-	-	-	-
4-chloro-3-methylphenol 4-nitrophenol	mg/ mg/					-		-	-	-	-	-	<0.5	-	-	-	<0.5	<0.5	-	-	<0.5
Acenaphthene	mg/					<0		<0.5	<0.5	<0.5	<0.5	<0.5	<0.5	<0.5	<0.5	<0.5	<0.5	<0.5	<0.5	<0.5	<0.5
Acenaphthylene	mg/					<0		<0.5	<0.5	<0.5	<0.5	<0.5	<0.5	<0.5	<0.5	<0.5	<0.5	<0.5	<0.5	<0.5	0.5
Anthracene Benz(a)anthracene	mg/ mg/					<0		<0.5 <0.5	<0.5 1.6	<0.5 <0.5	<0.5 <0.5	<0.5 1.1	<0.5 <0.5	<0.5 0.6	<0.5 <0.5	<0.5 2.7	<0.5 <0.5	<0.5 <0.5	<0.5 <0.5	0.5 2.2	<0.5 1.5
Benzo(a) pyrene	mg			5	1	0.02 <0		<0.5	1.9	<0.5	<0.5	1.5	<0.5	0.7	<0.5	3.1	<0.5	<0.5	<0.5	2.9	2.1
Benzo(b+k)fluoranthene Benzo(b)fluoranthene	mg/ mg/					<0		<0.5	1.4	<0.5	<0.5	1.9	<0.5	0.6	<0.5	2.5	<0.5	<0.5	<0.5	2.2	1.5
Benzo(g,h,i)perylene	mg/	/kg 0.5				<0		<0.5	1.6	<0.5	<0.5	1.2	<0.5	0.5	<0.5	2.3	<0.5	<0.5	<0.5	2.2	1.5
Benzo(k)fluoranthene Chrysene	mg/ mg/					<0		<0.5 <0.5	1.8	<0.5 <0.5	<0.5 <0.5	0.6 1.1	<0.5 <0.5	0.6	<0.5 <0.5	2.7 2.7	<0.5 <0.5	<0.5 <0.5	<0.5 <0.5	2.2	1.6 1.5
Dibenz(a,h)anthracene	mg/	/kg 0.5	5			<0	.5 <0.5	<0.5	<0.5	<0.5	<0.5	<0.5	<0.5	<0.5	<0.5	0.6	<0.5	<0.5	<0.5	0.6	<0.5
Fluoranthene Fluorene	mg/ mg/					<0		<0.5 <0.5	3 <0.5	<0.5 <0.5	<0.5 <0.5	2.2 <0.5	<0.5 <0.5	1.2 <0.5	<0.5 <0.5	5 <0.5	<0.5 <0.5	<0.5 <0.5	<0.5 <0.5	3.7 <0.5	2.7 <0.5
Indeno(1,2,3-c,d)pyrene	mg	/kg 0.5	5			<0	5 <0.5	<0.5	1.3	<0.5	<0.5	1	<0.5	<0.5	<0.5	2	<0.5	<0.5	<0.5	1.8	1.2
Naphthalene PAHs (Sum of total)	mg/ mg/			100		<0		<0.5 <0.5	<0.5 18.6	<0.5 <0.5	<0.5 <0.5	<0.5	<0.5	<0.5	<0.5	<0.5	<0.5	<0.5	<0.5	<0.5	<0.5
Phenanthrene	mg	/kg 0.5	5	100		<0		<0.5	1.2	<0.5	<0.5	0.7	<0.5	0.6	<0.5	1.1	<0.5	<0.5	<0.5	1.3	1.2
Phenol Pyrene	mg/ mg/					- <0		<0.5	3.1	<0.5	<0.5	2.3	<0.5 <0.5	1.2	<0.5	4.9	<0.5 <0.5	<0.5 <0.5	<0.5	- 4	<0.5 3.1
Phenolics	ilig/	rkg U.	,				.0.0	٧٥.5	3.1	V0.5	~0.5	2.5	٧٥.٥	1.2	٧٥.5	4.5	٧٥.٥	~0.5	-0.5	4	3.1
Phenols (Total Halogenated) Phenols (Total Non Halogenated)	mg/ mg/					-		-	-	-	-	-	-	-	-	-	-	-	-	-	-
Polychlorinated Biphenyls	ilig/	rkg i									-			-							
Arochlor 1016 Arochlor 1221	mg/ mg/					-	-	-	-	-		-	-	-	-	-	-	-	-	-	-
Arochlor 1232	mg/	•				-		-		-		-	-	-	-	-	-	-	-	-	-
Arochlor 1242	mg	/kg 0.1				-		-	-	-	-	-	-	-	-	-	-	-	-	-	-
Arochlor 1248 Arochlor 1254	mg. mg.					-		-		-	-	-	-	-	-	-	-	-	-	-	-
Arochlor 1260 PCBs (Sum of total)	mg	/kg 0.1	1	^		-		-	-	-	-	-	-0.1	-	-	-	-0.1	-0.1	-	-	
Solvents	mg/	/kg 0.1	1 0	0	2	-	<0.1	-	-	-	-	-	<0.1	-	-	-	<0.1	<0.1	-	-	<2.5
Methyl Ethyl Ketone	mg/					-		-	-	-	-	-	-	-	-	-	-	-	-	-	-
4-Methyl-2-pentanone Acetone	mg/ mg/					-		-	-	-	-	-	-	-		-	-	-	-	-	-
Allyl chloride	mg	/kg 0.5	5			-	-	-	-	-	-	-	-	-	-	-	-	-	-	-	-
Carbon disulfide Total Petroleum Hydrocarbons (TPHs)	mg/	/kg 0.5	5			-	-	-	-	-	-	-	-	-	-	-	-	-	-	-	-
C10-C16	mg/					-		-	-	-	-	-	-	-	-	-	-	-	-	-	-
C16-C34 C34-C40	mg/ mg/					-		-	-	-	-	-	-	-	-	-	-	-	-	-	-
F2-NAPHTHALENE	mg/					-		-			-	-	-	-	-	-	-	-	-	-	-
C6 - C9 C10 - C14	mg/		2600	650	100	-		-	-	-	-	<10 <50	<10 <50	<10 <50	<10 <50	<10 <50	<10 <50	<10 <50	<10 <50	<10 <50	<10 <50
C10 - C14 C15 - C28	mg/ mg/		0			-	100		<u>-</u>	<u>-</u>	<u> </u>	<100	<100	<100	<100	<100	<100	<100	<100	200	110
C29-C36	mg/	/kg 10		40000	4000	-		-	-	-	-	<100	<100	<100	<100	<100	<100	<100	<100	230	160
+C10 - C36 (Sum of total)	mg/ mg/			10000	1000	-			-	-	-	<50	<50	<50	<50 -	<50 -	<50 -	<50 -	<50 -	430	270
C10 - C40 (Sum of total)									-	-	-	-	-	-							



Table R3 Summary of Analytical Results for Soil Samples – Classification Criteria (13 of 15)

						Sample Name BH7-0.05 Sample Location BH7 Sample Depth 0.05 Monitoring_Round Due Dilliger SampleComments Sample Date 29/03/2011		BH8-0.05 BH8 0.05 Soil Classification 23-Jun-11 16/06/2011	BH8-0.5 BH8 0.5 Soil Classification 23-Jun-11 16/06/2011	BH9-0.1 BH9 0.1 Soil Classification 23-Jun-11 16/06/2011	BH9-0.5 BH9 0.5 Soil Classification 23-Jun-11 16/06/2011	DUP 1 DUP 1 Due Dilligence	DUP 2 DUP 2 Soil Classification 23-Jun-11 16/06/2011	DUP 3 DUP 3 Soil Classification 23-Jun-11 20/06/2011
			EPAVic Cat B Upper Limit (TC2)	EPAVic Cat C Upper Limit (TC1)										,
alyte	Units	EQL												
Benzo(a)pyrene TEQ calc (LOR) Benzo(a)pyrene TEQ calc (Zero)	mg/kg mg/kg	0.5				-			-	-	-	-	-	-
CEC	meq/100g					-	-	-	-	-	-	-	-	-
Mass of test sample	g					-	-	-	-	-	-	-	-	-
Organochlorine pesticides EPAVic	mg/kg				1	-	-	-	-	<0.6	-	-	-	-
Other organochlorine pesticides EPAVic Vic EPA IWRG 621 OCP (Total)*	mg/kg	0.03	50	10		-	-	-	-	<0.39 <0.03	-	-	-	-
Vic EPA IWRG 621 Other OCP (Total)*	mg/kg mg/kg	0.03				-	-	-	-	<0.03	-	-	-	-
lycyclic Aromatic Hydrocarbons (PAHs)					00	00.45	45	400.0	.0	.7	-0	05.05	20.7	.0
Polycylic aromatic hydrocarbons EPAVic enols	mg/kg				20	32.45	15	438.2	<8	<7	<8	35.85	33.7	<8
Phenols (non-halogenated) EPAVic	mg/kg		2200	560	60	280 -	-	-	-	<24	-	-	-	-
Phenols(halogenated) EPAVic	mg/kg		320	10	1	40 -	-	-	-	<0.45	-	-	-	-
2-Cyclohexyl-4.6-dinitrophenol	mg/kg	5				-	-	-	-	<5	-	-	-	-
Vic EPA IWRG 621 CHC (Total)*	mg/kg	0.5				_	_	_	_	_	-	_	-	_
Vic EPA IWRG 621 Other CHC (Total)*	mg/kg	0.5				-	-	-	-	-	-	-	-	
latile Organic Compounds - U		0.0								-0.0				
Sum of monocyclic aromatic hydrocarbons Sum of other chlorinated hydrocarbons	mg/kg mg/kg	0.2				-	-	-	-	<0.2 <0.01	-	-	-	-
Sum of volatile chlorinated hydrocarbons	mg/kg	0.01				-	-	-	-	<0.01	-	-	-	-
bestos FA- Comment	Comment					_	-	-	-	-	-	-	-	_
ACM - Comment	Comment					-	-		-			-	<u> </u>	-
Asbestos fibres	Comment					-	-	-	-	-	-		-	-
Asbestos from ACM in Soil Asbestos from FA & AF in Soil	%w/w %w/w					-	-	-	-	-	-	-	-	-
AF - Comment	Comment					-		-	-	-	-	-	-	
Organic Fibres - Comment	Comment					-	-	-	-	-	-	-	-	-
Mass ACM Mass AF	g g					-	-	-				-		-
Mass Asbestos in ACM	g					-	-	-	-	-	-	-		-
Mass Asbestos in AF	g					-	-	-	-	-	-	-	-	-
Mass Asbestos in FA Mass Asbestos in FA & AF	g g					-			-	-		-		-
Mass FA	g					-	-	-	-	-	-	-	-	-
Respirable Fibres - Comment Synthetic Fibres - Comment	Comment					-	-	-	-	-	-	-	-	-
EX	Comment					-				-	-		-	
Benzene	mg/kg	0.1	16	4	1	2 <0.2	<0.2	-	-	<0.2	-	<0.2	-	-
Ethylbenzene Toluene	mg/kg mg/kg	0.1				<0.5 <0.5	<0.5 <0.5	-	-	<0.5 <0.5	-	<0.5 <0.5		-
Xylene (m & p)	mg/kg	0.2				<0.5	<0.5	-	-	<0.5	-	<0.5	-	-
Xylene (o) Xylene Total	mg/kg	0.1				<0.5	<0.5	-	-	<0.5 <0.5	-	<0.5	-	-
C6-C10 less BTEX (F1)	mg/kg mg/kg	20				-		-	-		-	-		-
lorinated Hydrocarbons														
Chlorinated hydrocarbons EPAVic Other chlorinated hydrocarbons EPAVic	mg/kg mg/kg		50	10	1	-	-	-	-	<0.68 <0.64	-	-		-
1,1,1,2-tetrachloroethane	mg/kg	0.01	-00			-	-	-	-	<0.04		-		-
1,1,1-trichloroethane	mg/kg	0.01				-	-	-	-	<0.01	-	-	-	-
1,1,2,2-tetrachloroethane 1,1,2-trichloroethane	mg/kg mg/kg	0.02				-	-	-	-	<0.02 <0.04	-	-		-
1,1-dichloroethane	mg/kg	0.5				-	-	-	-	-	-	-	-	-
1,1-dichloroethene 1,2,3-trichloropropane	mg/kg mg/kg	0.01				-	-	-	-	<0.01	-	-	-	-
1,2-dichloroethane	mg/kg	0.02				-			-	<0.02	-	-	-	-
1,2-dichloropropane	mg/kg	0.5				-	-	-	-	-	-	-	-	-
1,3-dichloropropane Bromochloromethane	mg/kg mg/kg	0.5				-	-	-	-	-	-	-	-	-
Bromodichloromethane	mg/kg	0.5				-	-	-	-			-		-
Bromoform Corbon totrophlorida	mg/kg	0.5				-	-	-	-	- 0.01	-	-	-	-
Carbon tetrachloride Chlorodibromomethane	mg/kg mg/kg	0.01				-	-			<0.01		-		-
Chloroethane	mg/kg	0.5				-	-	-	-	-	-	-	-	-
Chloroform Chloromethane	mg/kg mg/kg	0.02				-	-	-	-	<0.02	-	-	-	-
cis-1,2-dichloroethene	mg/kg mg/kg	0.01				-			-	<0.01		-	<u> </u>	-
cis-1,3-dichloropropene	mg/kg	0.5				-	-	-	-	-	-	-	-	-
Dichloromethane Dichloromethane	mg/kg mg/kg	0.5				-	-	-	-	<0.4	-	-	-	-
Hexachlorobutadiene	mg/kg	0.02	11	2.8		1.4	-			<0.02				-
Trichloroethene	mg/kg	0.02				-	-	-	-	<0.02	-	-	-	-
Tetrachloroethene trans-1,2-dichloroethene	mg/kg mg/kg	0.02				-	-	-	-	<0.02 <0.02	-	-	-	-
trans-1,3-dichloropropene	mg/kg	0.02				-	-	-	-	-	-	-		-
Vinyl chloride	mg/kg	0.02	4.8	1.2		0.6 -	-	-	-	<0.02	-	-	-	-
logenated Benzenes 1,2,4-trichlorobenzene	mg/kg	0.01				-				<0.01		_		
		0.02				-	-	-	-	<0.02	-	-		
1,2-dichlorobenzene	mg/kg													
1,2-dichlorobenzene 1,3-dichlorobenzene 1,4-dichlorobenzene	mg/kg mg/kg	0.5				-	-	-	-	<0.02	-		-	-



Table R3 Summary of Analytical Results for Soil Samples – Classification Criteria (14 of 15)

			EDNS O LD	FRING 0.40		Sample Name BH7-0.05 Sample Location BH7 Sample Depth 0.05 Monitoring_Round Due Dilligence SampleComments Sample Date 29/03/2011	BH7-0.3 BH7 0.3 Due Dilligence 29/03/2011	BH8-0.05 BH8 0.05 Soil Classification 23-Jun-11 16/06/2011	BH8-0.5 BH8 0.5 Soil Classification 23-Jun-11 16/06/2011	BH9-0.1 BH9 0.1 Soil Classification 23-Jun-11 16/06/2011	BH9-0.5 BH9 0.5 Soil Classification 23-Jun-11 16/06/2011	DUP 1 DUP 1 Due Dilligence 29/03/2011	DUP 2 DUP 2 Soil Classification 23-Jun-11 16/06/2011	DUP 3 DUP 3 Soil Classification 23-Jun-11 20/06/2011
			EPAVic Cat B Upper Limit (TC2)	EPAVic Cat C Upper Limit (TC1)	EPAVic Fill Upper Limit (TC0)	EPAVic Cat C Leached x 20								
nalyte	Units	EQL												
Bromobenzene	mg/kg	0.5				-	_	-	-	-	-	_	-	-
Chlorobenzene	mg/kg	0.02				-	-	-	-	<0.02	-	-	-	-
Hexachlorobenzene	mg/kg	0.03				-	-	-	-	<0.03	-	-	-	-
Halogenated Hydrocarbons														
1,2-dibromoethane Bromomethane	mg/kg	0.5				-	-	-	-	-	-	-		-
Dichlorodifluoromethane	mg/kg mg/kg	0.5				-	-		-	-	-	-	-	-
lodomethane	mg/kg	0.5				-	-	-	-	-	-	-	-	-
Trichlorofluoromethane	mg/kg	0.5				-	-	-	-	-	-	-	-	-
lalogenated Phenois														
2,3,5,6-Tetrachlorophenol 2,4,5-trichlorophenol	mg/kg	0.03				-	-	-	-	<0.03	-	-	-	-
2,4,5-trichlorophenol 2,4,6-trichlorophenol	mg/kg mg/kg	0.05				-		-	-	<0.05 <0.05	-	-		-
2,4-dichlorophenol	mg/kg	0.03				-				<0.03				
2,6-dichlorophenol	mg/kg	0.03				-	-	-	-	<0.03	-	-	-	-
2.3.4.5 & 2.3.4.6-Tetrachlorophenol	mg/kg	0.05				-	-	-	-	<0.05	-	-	-	-
2-chlorophenol	mg/kg	0.03				-	-	-	-	<0.03	-	-	-	-
Pentachlorophenol	mg/kg	0.2				-	-	-	-	<0.2	-	-	-	-
tetrachlorophenols derbicides	mg/kg	10				-	-	-	-	-	-	-	-	-
Dinoseb	mg/kg	5				-		-	-	<5	_	_	-	_
norganics	99													
% Moisture	%	1				-	-	-	-	-	-	-	-	-
Cyanide Total	mg/kg	1	10000	2500	50	160 -	-	-	-	<1	-	-	-	-
Fluoride	mg/kg	40	40000	10000	450	3000 -	-	-	-	140	-	-	-	-
Moisture Content (dried @ 103°C) pH (aqueous extract)	% pH_Units	1 0 1				4.8	5.8	5.6	9.4	5.7	7.8	11	18.9	6.6
IAH	pH_UIIIIS	0.1				-	-	-	-	-	-	-	-	
Monocylic aromatic hydrocarbons EPAVic	mg/kg		240	70	7	<2.2	<2.2	-	-	<2.7	-	<2.2	-	-
1,2,4-trimethylbenzene	mg/kg	0.5				-	-	-	-	-	-	-	-	-
Total MAH	mg/kg	0.5				-	-	-	-	-	-	-	-	-
1,3,5-trimethylbenzene	mg/kg	0.5				-	-	-	-	-	-	-	-	-
Isopropylbenzene Styrene	mg/kg mg/kg	0.5				-	-	-	-	<0.5	-	-		-
Metals	Ilig/kg	0.5				-		-		~0.0	-			
Arsenic	mg/kg	2	2000	500	20	14 7	9	37	<5	<5	<5	6	9	<5
Barium	mg/kg	10				50	60	-	-	-	-	60	-	-
Beryllium	mg/kg	1				<1	<1	-	-	-	-	<1	-	-
Cadmium	mg/kg	0.4	400	100	3	4 <1	<1	<1	<1	<1	<1	<1	<1	<1
Chromium (hexavalent) Chromium (III+VI)	mg/kg	0.5	2000	500	1	100 -	-	<0.5	<0.5	<0.5	<0.5	11	<0.5	<0.5
Cobalt	mg/kg mg/kg	2				5	9	-	-	-	-	3	-	-
Copper	mg/kg	5	20000	5000	100	4000 15	24	28	<5	25	<5	44	232	25
Lead	mg/kg	5	6000	1500	300	20 230	315	493	7	<5	16	380	1070	22
Manganese	mg/kg	5				90	146	-	-	-	-	54	-	-
Mercury	mg/kg	0.1	300	75	1	2 <0.1	0.1	0.4	<0.1	<0.1	<0.1	0.2	1.1	<0.1
Molybdenum Nickel	mg/kg mg/kg	2	4000 12000	1000 3000	40 60	100 - 40 14	34	<2 25	<2 <2	<2 76	<2	- 6	<2 13	<2 68
Selenium	mg/kg mg/kg	2	200	50	10	20 -	- 34	25 <5	<2 <5	76 <5	<2 <5	-	13 <5	68 <5
Silver	mg/kg	0.2	720	180	10	200 -	-	<2	<2	<2	<2	-	<2	<2
Tin	mg/kg	5		500	50	-	-	16	<5	<5	<5	-	52	<5
Vanadium	mg/kg	5				12	13	-	-	-	-	30	-	-
Zinc	mg/kg	5	140000	35000	200	6000 188	262	1060	13	41	18	320	786	58
rganochlorine Pesticides 4,4-DDE	mg/kg	0.05				-	-	-	-	<0.05	-	-	-	-
a-BHC	mg/kg	0.05				-	-	-		<0.05	-	-	-	-
Aldrin	mg/kg	0.03				-	-	-	-	<0.03	-	-	-	-
Aldrin + Dieldrin	mg/kg	0.03	4.8	1.2		0.6 -	-	-	-	<0.03	-	-	-	-
b-BHC	mg/kg	0.03				-	-	-	-	<0.03	-	-	-	-
chlordane	mg/kg	0.03	16	4		2 -	-	-	-	<0.03	-	-	-	-
Chlordane (cis) Chlordane (trans)	mg/kg	0.03				-	-	-	-	<0.03 <0.03	-	-	-	-
d-BHC	mg/kg mg/kg	0.03				-	-		-	<0.03		-		-
DDD	mg/kg	0.05				-	-	-	-	<0.05	-	-	-	-
DDT	mg/kg	0.05				-	-		-	<0.05	-	-	-	-



Table R3 Summary of Analytical Results for Soil Samples – Classification Criteria (15 of 15)

						Sample Name BH7-0.05 Sample Location BH7 Sample Depth 0.05 Monitoring_Round Due Dilligence SampleComments		23-Jun-11	BH8-0.5 BH8 0.5 Soil Classification 23-Jun-11	BH9-0.1 BH9 0.1 Soil Classification 23-Jun-11	BH9-0.5 BH9 0.5 Soil Classification 23-Jun-11		DUP 2 DUP 2 Soil Classification 23-Jun-11	23-Jun-11
			EPAVic Cat B Upper Limit (TC2)	EPAVic Cat C Upper Limit (TC1)	EPAVic Fill Upper Limit (TC0)	Sample Date 29/03/2011 EPAVic Cat C Leached x 20	29/03/2011	16/06/2011	16/06/2011	16/06/2011	16/06/2011	29/03/2011	16/06/2011	20/06/2011
Analyte	Units	EQL												
DDT+DDE+DDD Dieldrin	mg/kg mg/kg	0.05	50	50		40 -	-	-	-	<0.05 <0.03	-	-	-	-
Endosulfan	mg/kg	0.03				-	-	-	-	<0.03	-	-	-	-
Endosulfan I Endosulfan II	mg/kg mg/kg	0.05				-	-	-	-	<0.03	-	-	-	-
Endosulfan sulphate	mg/kg	0.03				-	-			<0.03				-
Endrin	mg/kg	0.03				-		-	-	<0.03	-	-	-	-
Endrin aldehyde Endrin ketone	mg/kg mg/kg	0.03				-	-	<u> </u>		<0.03	-	-	-	-
g-BHC (Lindane)	mg/kg	0.03				-	-	-	-	< 0.03	-	-	-	-
Heptachlor	mg/kg	0.03	4.8	1.2		0.6	-	-	-	<0.03	-	-	-	-
Heptachlor epoxide Methoxychlor	mg/kg mg/kg	0.03				-	-		-	<0.03 <0.03		-		
Toxaphene	mg/kg	1				-	-	-	-	-	-	-	-	-
PAH Benzo(b+j)fluoranthene	mg/kg	0.5				-	-	_	-	-	_	-	-	-
PAH/Phenols	myrky	0.0				-	-	<u> </u>	<u> </u>	<u> </u>	-	-	<u> </u>	
2,4-dimethylphenol	mg/kg	0.5				-	-	-	-	<1	-	-	-	-
2,4-dinitrophenol 2-methylphenol	mg/kg mg/kg	5 0.2					-			<5 <1	-	-	-	-
2-nitrophenol	mg/kg	0.5				-	-	-	-	<1		-		
3-&4-methylphenol	mg/kg	0.4				-	-	-	-	<1	-	-	-	-
4,6-Dinitro-2-methylphenol 4-chloro-3-methylphenol	mg/kg mg/kg	5 0.03				-	-		-	<5 <0.03	-	-	-	
4-nitrophenol	mg/kg	5				-	-	-	-	<5	-	-	-	-
Acenaphthene	mg/kg	0.5				<0.5 0.6	<0.5	<1	<0.5 <0.5	<0.5	<0.5	<0.5	<0.5	<0.5
Acenaphthylene Anthracene	mg/kg mg/kg	0.5				0.6	<0.5 <0.5	9 13.1	<0.5	<0.5 <0.5	<0.5 <0.5	<0.5 <0.5	<0.5	<0.5 <0.5
Benz(a)anthracene	mg/kg	0.5				2.7	1.2	39.5	<0.5	<0.5	<0.5	2.7	2.8	<0.5
Benzo(a) pyrene Benzo(b+k)fluoranthene	mg/kg	0.5	20	5	1	0.02 3.4	1.4	41.3	<0.5	<0.5 <0.5	<0.5	5	3.3	<0.5
Benzo(b)fluoranthene	mg/kg mg/kg	0.5				2.6	1.1	49.2	<0.5	-0.5	<0.5	6.4	2.7	- <0.5
Benzo(g,h,i)perylene	mg/kg	0.5				2.3	0.8	24.2	<0.5	<0.5	<0.5	3.6	2.6	<0.5
Benzo(k)fluoranthene Chrysene	mg/kg mg/kg	0.5				2.4	1.1	16.8 30.5	<0.5 <0.5	<0.5	<0.5 <0.5	2.4	2.7 2.9	<0.5 <0.5
Dibenz(a,h)anthracene	mg/kg	0.5				0.6	<0.5	4.1	<0.5	<0.5	<0.5	0.7	0.6	<0.5
Fluoranthene	mg/kg	0.5				4.8	2.4	74.8	<0.5	<0.5	<0.5	3.6	5	<0.5
Fluorene Indeno(1,2,3-c,d)pyrene	mg/kg mg/kg	0.5				<0.5 1.8	<0.5	1.2 19.5	<0.5 <0.5	<0.5 <0.5	<0.5 <0.5	<0.5 3.1	<0.5 2.1	<0.5 <0.5
Naphthalene	mg/kg	0.5				<0.5	<0.5	<1	<0.5	<0.5	<0.5	<0.5	<0.5	<0.5
PAHs (Sum of total) Phenanthrene	mg/kg	0.5	400	100		-	-	437	<0.5	<0.5	<0.5	-	32.7	<0.5
Phenol	mg/kg mg/kg	0.5				1.9	1.1	41.3	<0.5	<0.5 <1	<0.5 -	0.6	2.2	<0.5
Pyrene	mg/kg	0.5				5.3	2.5	72.7	<0.5	<0.5	<0.5	4.5	5	<0.5
Phenolics Phenols (Total Halogenated)	mg/kg	0.03				-				<0.03	<u> </u>	-		
Phenois (Total Non Halogenated)	mg/kg	1				-	-			<1				
Polychlorinated Biphenyls														
Arochlor 1016 Arochlor 1221	mg/kg mg/kg	0.1				-	-		-			-	-	
Arochlor 1232	mg/kg	0.1				-	-	-	-	-	-	-	-	-
Arochlor 1242 Arochlor 1248	mg/kg	0.1				-	-	-	-	-	-	=	-	-
Arochlor 1248 Arochlor 1254	mg/kg mg/kg	0.1				-	-	-	-	-	-		-	-
Arochlor 1260	mg/kg	0.1				-	-	-	-	-	-	-	-	-
PCBs (Sum of total) Solvents	mg/kg	0.1	0	0	2	-	-	-	-	<0.1	-	-	-	-
Methyl Ethyl Ketone	mg/kg	0.5				-	-	-	-	-	-	-	-	-
4-Methyl-2-pentanone	mg/kg	0.5				-	-	-	-	-	-	-	-	-
Acetone Allyl chloride	mg/kg mg/kg	0.5				-	-	-	-	-	-	-	-	-
Carbon disulfide	mg/kg	0.5				-	-	-	-	-	-	-	-	-
Total Petroleum Hydrocarbons (TPHs)		E^								-E0				
C10-C16 C16-C34	mg/kg mg/kg	50 100				-	-	-	-	<50 <100	-	-	-	-
C34-C40	mg/kg	100				-	-	-	-	<100	-	-	-	-
F2-NAPHTHALENE C6 - C9	mg/kg	50 10	2600	650	100	- <10	- <10	-	-	<10	-	- <10	-	-
C10 - C14	mg/kg mg/kg	50	2000	030	100	<50	<50		<u>-</u>	<50		<50	-	
C15 - C28	mg/kg	100				180	<100	-	-	<100	-	440	-	-
C29-C36 +C10 - C36 (Sum of total)	mg/kg mg/kg	100 50	40000	10000	1000	290 470	180 180	-	-	<100 <50	-	740 1180	-	-
C10 - C40 (Sum of total)	mg/kg	50	40000	10000	1000	-	-			<50		-	-	
C6-C10	mg/kg	20				-	-	-	-	-	-	-	-	-



Table R4 Summary of Analytical Results for Leachate Samples – Classification Criteria (1 of 2)

				Sample Name Location ID Sample Date	SB01	0.1 991/SB02_0.4_ SB02 20/05/2020	0.5 991/SB03_0.4_0 SB03 20/05/2020	0.5 991/SB04_0.0_ SB04 20/05/2020	0.1 991/SB05_0.2 SB05 20/05/2020	_0.3 991/SB05_0.3_ SB05 20/05/2020	0.4 991/SB06_0.1_0.2 SB06 20/05/2020	991/SB07_0.1_0.2 SB07 20/05/2020	991/SB07_0.4_0.5 SB07 20/05/2020	991/SB08_0.0_0.1 SB08 20/05/2020	991/SB09_0.0_0.1 SB09 20/05/2020
			EPAVic Cat B Leached	EPAVic Cat C Leached											
Analyte	Units	EQL													
ASLP for Non & Semivolatile An															
Initial pH	pH Unit	0.1			9	9.1	9.6	8.3	5.9	9.3	9.3	9.1	9.2	8.8	8.9
Inorganics															
pH (aqueous extract)	pH_Units	0.1			5.8	4.9	5	6.5	5.7	5.2	5.3	5.1	6.3	5.2	6.3
Lead															
Lead	mg/L	0.01	4	1	0.44	0.59	0.05	< 0.01	-	0.04	0.26	-	0.09	0.04	0.02
Metals															
Arsenic	mg/L	0.01	2.8	0.7	0.01	< 0.01	-	-	-	-	-	-	0.06	-	-
Nickel	mg/L	0.01	8	2	-	-	-	-	0.02	-	-	0.03	0.01	-	-
PAH/PhenoIs															
Benzo(a) pyrene	μg/L	1	4	1	<1	<1	-	-	-	-	<1	-	<1	-	<1



Table R4 Summary of Analytical Results for Leachate Samples – Classification Criteria (2 of 2)

				Sample Name Location ID Sample Date		991/SB10_0.8_0.9 SB10 20/05/2020	991/SB11_0.0_0.1 SB11 20/05/2020	991/SB12_0.0_0.1 SB12 20/05/2020	991/SB12_0.6_0.7 SB12 20/05/2020
			EPAVic Cat B Leached	EPAVic Cat C Leached					
Analyte	Units	EQL							
ASLP for Non & Semivolatile An									
Initial pH	pH Unit	0.1			7.8	7.6	6.5	7	8.5
Inorganics									
pH (aqueous extract)	pH_Units	0.1			5.2	5.1	5.1	5.5	5.1
Lead									
Lead	mg/L	0.01	4	1	0.11	0.21	0.13	0.24	0.04
Metals									
Arsenic	mg/L	0.01	2.8	0.7	-	-	-	-	-
Nickel	mg/L	0.01	8	2	-	-	-	-	-
PAH/PhenoIs									
Benzo(a) pyrene	μg/L	1	4	1	<1	-	-	<1	-



Table R5 Results of Quality Control – Split/Blind Replicate Soil Samples (1 of 1)

	Sample Type Field ID	Primary Sample 991/SB06 0.1 0.2			Primary Sample 991/SB04 0.0 0.1			Primary Sample 991/SB06 0.1 0.2	Split Duplicate	PPD	Primary Sample 991/SB04 0.0 0.1	Split Duplicate 991/SB04 0.0 0.1	PPD
	Sampled Date/Time	20/05/2020	20/05/2020	KFD	20/05/2020	20/05/2020	KFD	20/05/2020	20/05/2020	KFD	20/05/2020	20/05/2020	KFD
Analyte	Units EQL												
Monocyclic Aromatic Hydrocarbons													
Benzene	mg/kg 0.1 (Primary): 0.2 (Interlate	b) <0.1	<0.1	0	<0.1	<0.1	0	<0.1	<0.2	0	<0.1	<0.2	0
Ethylbenzene	mg/kg 0.1 (Primary): 0.5 (Interlated		<0.1	0	<0.1	<0.1	0	<0.1	<0.5	0	<0.1	<0.5	0
Toluene	mg/kg 0.1 (Primary): 0.5 (Interlated		<0.1	0	<0.1	<0.1	0	<0.1	<0.5	0	<0.1	<0.5	0
Xylene (m & p)	mg/kg 0.2 (Primary): 0.5 (Interlated		<0.2	0	<0.2	<0.2	0	<0.2	<0.5	0	<0.2	<0.5	0
Xylene (o)	mg/kg 0.1 (Primary): 0.5 (Interlated		<0.1	0	<0.1	<0.1	0	<0.1	<0.5	0	<0.1	<0.5	0
Xvlene Total	mg/kg 0.3 (Primary): 0.5 (Interlated		<0.3	0	<0.3	<0.3	0	<0.3	<0.5	0	<0.3	<0.5	0
C6-C10 less BTEX (F1)	mg/kg 20 (Primary): 10 (Interlab)	,	<20.0	0	<20.0	<20.0	0	<20.0	<10.0	0	<20.0	<10.0	0
Metals	mg/ng 20 (r mmary): 10 (mtonab)	, 20.0	20.0		20.0	20.0		20.0	10.0		20.0	10.0	<u>_</u>
Arsenic	mg/kg 2 (Primary): 5 (Interlab)	8.8	17.0	64	5.5	6.6	18	8.8	12.0	31	5.5	6.0	9
Cadmium	mg/kg 0.4 (Primary): 1 (Interlab)		<0.4	0	<0.4	<0.4	0	<0.4	<1.0	0	<0.4	<1.0	0
Chromium (III+VI)	mg/kg 5 (Primary): 2 (Interlab)	11.0	24.0	74	18.0	21.0	15	11.0	8.0	32	18.0	13.0	32
Copper	mg/kg 5	39.0	83.0	72	19.0	24.0	23	39.0	33.0	17	19.0	44.0	79
Lead	mg/kg 5	530.0	360.0	38	23.0	31.0	30	530.0	495.0	7	23.0	23.0	0
Mercury	mg/kg 0.1	0.5	0.2	86	<0.1	<0.1	0	0.5	0.4	22	<0.1	<0.1	0
Nickel	mg/kg 5 (Primary): 2 (Interlab)	19.0	25.0	27	31.0	42.0	30	19.0	12.0	45	31.0	36.0	15
Zinc	mg/kg 5	320.0	270.0	17	81.0	93.0	14	320.0	489.0	42	81.0	64.0	23
Polycyclic Aromatic Hydrocarbons		320.0	270.0	17	01.0	93.0	14	320.0	403.0	42	01.0	04.0	
Acenaphthene		<0.5	<0.5	0	<0.5	<0.5	0	<0.5			<0.5		
	mg/kg 0.5	0.6	<0.5	18	<0.5	<0.5	0	0.6			<0.5		
Acenaphthylene	mg/kg 0.5	0.8	0.6	29	<0.5	<0.5	0	0.8			<0.5		
Anthracene	mg/kg 0.5	3.8	2.3	49	<0.5	<0.5	0	3.8			<0.5		
Benz(a)anthracene	mg/kg 0.5			37			0						
Benzo(a) pyrene	mg/kg 0.5	4.5	3.1		<0.5	<0.5		4.5			<0.5		
Benzo(b+j)fluoranthene	mg/kg 0.5	3.3	2.4	32	<0.5	<0.5	0	3.3			<0.5		
Benzo(g,h,i)perylene	mg/kg 0.5	2.4	1.5	46	<0.5	<0.5		2.4			<0.5		
Benzo(k)fluoranthene	mg/kg 0.5	4.1	3.0	31	<0.5	<0.5	0	4.1			<0.5		
Chrysene	mg/kg 0.5	3.9	2.7	36	<0.5	<0.5	0	3.9			<0.5		
Dibenz(a,h)anthracene	mg/kg 0.5	0.7	0.6	15	<0.5	<0.5	0	0.7			<0.5		
Fluoranthene	mg/kg 0.5	8.4	5.6	40	<0.5	<0.5	0	8.4			<0.5		
Fluorene	mg/kg 0.5	<0.5	<0.5	0	<0.5	<0.5	0	<0.5			<0.5		
Indeno(1,2,3-c,d)pyrene	mg/kg 0.5	2.0	1.4	35	<0.5	<0.5	0	2.0			<0.5		
Naphthalene	mg/kg 0.5 (Primary): 1 (Interlab)	<0.5	<0.5	0	<0.5	<0.5	0	<0.5	<1.0	0	<0.5	<1.0	0
Naphthalene	mg/kg 0.5 (Primary): 1 (Interlab)		<0.5	0	<0.5	<0.5	0	<0.5	<1.0	0	<0.5	<1.0	0
PAHs (Sum of total)	mg/kg 0.5	46.4	30.5	41	<0.5	<0.5	0	46.4			<0.5		
Phenanthrene	mg/kg 0.5	3.0	1.5	67	<0.5	<0.5	0	3.0			<0.5		
Pyrene	mg/kg 0.5	8.9	5.8	42	<0.5	<0.5	0	8.9			<0.5		
Benzo(a)pyrene TEQ calc (LOR)	mg/kg 0.5	6.6	4.7	34	1.2	1.2	0	6.6			1.2		
Benzo(a)pyrene TEQ calc (Zero)	mg/kg 0.5	6.6	4.7	34	<0.5	<0.5	0	6.6			<0.5		
Total Recoverable Hydrocarbons (T	-,												
C10-C16	mg/kg 50	<50.0	59.0	17	<50.0	<50.0	0	<50.0	80.0	46	<50.0	<50.0	0
C16-C34	mg/kg 100	180.0	220.0	20	<100.0	<100.0	0	180.0	200.0	11	<100.0	<100.0	0
C34-C40	mg/kg 100	<100.0	<100.0	0	<100.0	<100.0	0	<100.0	<100.0	0	<100.0	<100.0	0
F2-NAPHTHALENE	mg/kg 50	<50.0	59.0	17	<50.0	<50.0	0	<50.0	80.0	46	<50.0	<50.0	0
C10 - C40 (Sum of total)	mg/kg 100 (Primary): 50 (Interlat		279.0	43	<100.0	<100.0	0	180.0	280.0	43	<100.0	<50.0	0
C6-C10	mg/kg 20 (Primary): 10 (Interlab)	<20.0	<20.0	0	<20.0	<20.0	0	<20.0	<10.0	0	<20.0	<10.0	0
Inorganics													
% Moisture	% 1	13.0	12.0	8	14.0	13.0	7	13.0			14.0		

^{**}Interlab Duplicates are matched on a per compound basis as methods vary between laboratories. Any methods in the row header relate to those used in the primary laboratory

Table R6 - Results of Quality Control - Blank Samples (1 of 2)

Lab Report Number 721768
Field ID 991/RB01
Sample Date 26/05/2020
Sample Type Rinsate

Analyte	Units	EQL	
Tokuthion	mg/l	0.002	<0.002
BTEX			
Benzene	μg/l	1	<1
Ethylbenzene	µg/l	1	<1
Toluene	µg/l	1	<1
Xylene (m & p)	µg/l	2	<2
Xylene (o)	µg/l	1	<1
Xylene Total	µg/l	3	<3
C6-C10 less BTEX (F1)	mg/l	0.02	<0.02
Halogenated Benzenes			
Hexachlorobenzene	μg/l	0.1	<0.1
Organochlorine Pesticides	1 3		
4,4-DDE	μg/l	0.1	<0.1
a-BHC	μg/l	0.1	<0.1
Aldrin	μg/l	0.1	<0.1
Aldrin + Dieldrin	μg/l	0.1	<0.1
b-BHC	μg/l	0.1	<0.1
chlordane	μg/l	1	<1
d-BHC	μg/l	0.1	<0.1
DDD	μg/l	0.1	<0.1
DDT	μg/l	0.1	<0.1
DDT+DDE+DDD	μg/l	0.1	<0.1
Dieldrin	μg/l	0.1	<0.1
Endosulfan I	μg/l	0.1	<0.1
Endosulfan II	μg/l	0.1	<0.1
Endosulfan sulphate	μg/l	0.1	<0.1
Endrin	μg/l	0.1	<0.1
Endrin aldehyde	μg/l	0.1	<0.1
Endrin ketone	μg/l	0.1	<0.1
g-BHC (Lindane)	μg/l	0.1	<0.1
Heptachlor	μg/l	0.1	<0.1
Heptachlor epoxide	μg/l	0.1	<0.1
Methoxychlor	μg/l	0.1	<0.1
Toxaphene	mg/l	0.01	<0.01
Organophosphorous Pesticides			
Azinophos methyl	μg/l	2	<2
Bolstar (Sulprofos)	μg/l	2	<2
Chlorfenvinphos	μg/l	2	<2
Chlorpyrifos	μg/l	20	<20
Chlorpyrifos-methyl	mg/l	0.002	<0.002
Coumaphos	μg/l	20	<20
Demeton-O	μg/l	2	<2
Demeton-S	μg/l	20	<20
Diazinon	μg/l	2	<2
Dichlorvos	μg/l	2	<2
Dimethoate	μg/l	2	<2
Disulfoton	μg/l	2	<2
Ethion	<u>μ</u> g/l	2	<2
Ethoprop	μg/l	2	<2



Table R6 - Results of Quality Control - Blank Samples (2 of 2)

Lab Report Number 721768
Field ID 991/RB01
Sample Date 26/05/2020
Sample Type Rinsate

Analyte	Units	EQL	
Fenitrothion	μg/l	2	<2
Fensulfothion	μg/l	2	<2
Fenthion	μg/l	2	<2
Malathion	µg/l	2	<2
Merphos	mg/l	0.002	<0.002
Methyl parathion	μg/l	2	<2
Mevinphos (Phosdrin)	µg/l	2	<2
Monocrotophos	µg/l	2	<2
Naled (Dibrom)	µg/l	2	<2
Omethoate	μg/l	2	<2
Phorate	μg/l	2	<2
Pyrazophos	µg/l	2	<2
Ronnel	μg/l	2	<2
Terbufos	µg/l	2	<2
Trichloronate	μg/l	2	<2
Tetrachlorvinphos	mg/l	0.002	<0.002
PAH/PhenoIs			
Naphthalene	μg/l	1	<10
Pesticides			
Parathion	μg/l	2	<2
Pirimiphos-methyl	mg/l	0.02	<0.02
Polychlorinated Biphenyls			
Arochlor 1016	μg/l	1	<1
Arochlor 1221	μg/l	1	<1
Arochlor 1232	μg/l	1	<1
Arochlor 1242	µg/l	1	<1
Arochlor 1248	µg/l	1	<1
Arochlor 1254	µg/l	1	<1
Arochlor 1260	µg/l	1	<1
PCBs (Sum of total)	μg/l	1	<1
SVOCs			
EPN	μg/l	2	<2
Total Petroleum Hydrocarbons (TPHs)			
C10-C16	mg/l	0.05	<0.05
C16-C34	mg/l	0.1	<0.1
C34-C40	mg/l	0.1	<0.1
F2-NAPHTHALENE	mg/l	0.05	<0.05
C10 - C40 (Sum of total)	μg/l	100	<100
C6-C10	mg/l	0.02	<0.02



Table R7 - Results of Quality Control - Blind Leachate Samples (1 of 1)

		Sample Type Lab Report Number Field ID Sample Date	Primary Sample 722026 991/SB06_0.1_0.2 20/05/2020	Blind Replicate 722026 991/DUP02 20/05/2020	RPD
Analyte	Units	EQL			
ASLP for Non & Semivolatile An (leached)					
Initial pH	pH Unit	0.1	9.3	8.0	15
Inorganics (leached)					
pH (aqueous extract)	pH_Units	0.1	5.3	5.1	4
Lead (leached)					
Lead	mg/l	0.01	0.26	0.39	40
PAH/Phenols (leached)					
Benzo(a) pyrene	μg/l	1	<1.0	<1.0	0

^{*}RPDs have only been considered where a concentration is greater than 1 times the EQL.



^{**}High RPDs are in bold (Acceptable RPDs for each EQL multiplier range are: 30 (1-10 x EQL); 30 (10-30 x EQL); 30 (> 30 x EQL))

^{***}Interlab Duplicates are matched on a per compound basis as methods vary between laboratories. Any methods in the row header relate to those u

		SDG Sample Name Sample Date Sample Type	991.4/PCOC1 991/RB01 19/05/2020 Rinsate
Analyte	Units	EQL	
Metals			
Arsenic	mg/l	0.001	<0.001
Cadmium	mg/l	0.0002	<0.0002
Chromium (III+VI)	mg/l	0.001	<0.001
Copper	mg/l	0.001	<0.001
Lead	mg/l	0.001	<0.001
Mercury	mg/l	0.0001	< 0.0001
Nickel	mg/l	0.001	<0.001
Zinc	mg/l	0.005	<0.005
PAHs			
Naphthalene	μg/l	10	<10
Total Recoverable Hydroca	rbons (1	ΓRHs)	
C6-C10	mg/l	0.02	< 0.02
C10-C16	mg/l	0.05	< 0.05
C16-C34	mg/l	0.1	<0.1
C34-C40	mg/l	0.1	<0.1
C6-C10 less BTEX (F1)	mg/l	0.02	<0.02
F2-NAPHTHALENE	mg/l	0.05	< 0.05
C10 - C40 (Sum of total)	μg/l	100	<100

Table R9 - Results of Quality Control - Blank Samples (Groundwater) (1 of 2)

		Lab Report Number Field ID Sample Date Sample Type	991/RB01 26/05/2020
Analyte	Units	EQL	
BTEX			
Benzene	µg/l	1	<1 <1
Ethylbenzene Toluene	μg/l μg/l	1	<1
Xylene (m & p)	μg/l	2	<2
Xylene (o)	μg/l	1	<1
Xylene Total	μg/l	3	<3
C6-C10 less BTEX (F1)	mg/l	0.02	<0.02
Halogenated Benzenes	//	0.4	
Hexachlorobenzene Organochlorine Pesticides	μg/l	0.1	<0.1
4,4-DDE	μg/l	0.1	<0.1
a-BHC	μg/l	0.1	<0.1
Aldrin	μg/l	0.1	<0.1
Aldrin + Dieldrin	μg/l	0.1	<0.1
b-BHC	μg/l	0.1	<0.1
chlordane	μg/l	1 0.1	<1
d-BHC DDD	μg/l μg/l	0.1	<0.1 <0.1
DDT	μg/l	0.1	<0.1
DDT+DDE+DDD	μg/l	0.1	<0.1
Dieldrin	μg/l	0.1	<0.1
Endosulfan I	μg/l	0.1	<0.1
Endosulfan II	μg/l	0.1	<0.1
Endosulfan sulphate Endrin	μg/l	0.1	<0.1 <0.1
Endrin aldehyde	μg/l μg/l	0.1	<0.1
Endrin ketone	μg/l	0.1	<0.1
g-BHC (Lindane)	μg/l	0.1	<0.1
Heptachlor	μg/l	0.1	<0.1
Heptachlor epoxide	μg/l	0.1	<0.1
Methoxychlor	μg/l	0.1	<0.1
Tokuthion Toxaphene	mg/l mg/l	0.002	<0.002 <0.01
Organophosphorous Pesticides	mg/i	0.01	40.01
Azinophos methyl	μg/l	2	<2
Bolstar (Sulprofos)	μg/l	2	<2
Chlorfenvinphos	μg/l	2	<2
Chlorpyrifos	μg/l	20	<20
Chlorpyrifos-methyl Coumaphos	mg/l	0.002	<0.002
Demeton-O	μg/l μg/l	20	<20 <2
Demeton-S	μg/l	20	<20
Diazinon	μg/l	2	<2
Dichlorvos	μg/l	2	<2
Dimethoate	μg/l	2	<2
Disulfoton	μg/l	2	<2
Ethion Ethoprop	μg/l μg/l	2	<2 <2
Fenitrothion	μg/l μg/l	2	<2
Fensulfothion	μg/l	2	<2
Fenthion	μg/l	2	<2
Malathion	μg/l	2	<2
Merphos	mg/l	0.002	<0.002
Methyl parathion Mevinphos (Phosdrin)	μg/l	2	<2 <2
Monocrotophos	μg/l μg/l	2	<2
Naled (Dibrom)	μg/l	2	<2
Omethoate	μg/l	2	<2
Phorate	μg/l	2	<2
Pyrazophos	μg/l	2	<2
Ronnel	µg/l	2	<2
Terbufos Trichloronate	μg/l	2	<2 <2
Tetrachlorvinphos	μg/l mg/l	0.002	<0.002
. 55	y, '		0.002



Table R9 - Results of Quality Control - Blank Samples (Groundwater) (2 of 2)

		Lab Report Number	
		Field ID	
		Sample Date	
		Sample Type	Rinsate
Analyte	Units	EQL	
PAH/PhenoIs			
Naphthalene	μg/l	1	<10
Pesticides			
Parathion	μg/l	2	<2
Pirimiphos-methyl	mg/l	0.02	<0.02
Polychlorinated Biphenyls			
Arochlor 1016	μg/l	1	<1
Arochlor 1221	μg/l	1	<1
Arochlor 1232	μg/l	1	<1
Arochlor 1242	μg/l	1	<1
Arochlor 1248	μg/l	1	<1
Arochlor 1254	μg/l	1	<1
Arochlor 1260	μg/l	1	<1
PCBs (Sum of total)	μg/l	1	<1
SVOCs			
EPN	μg/l	2	<2
Total Petroleum Hydrocarbons (TPHs)			
C10-C16	mg/l	0.05	<0.05
C16-C34	mg/l	0.1	<0.1
C34-C40	mg/l	0.1	<0.1
F2-NAPHTHALENE	mg/l	0.05	<0.05
C10 - C40 (Sum of total)	μg/l	100	<100
C6-C10	mg/l	0.02	<0.02