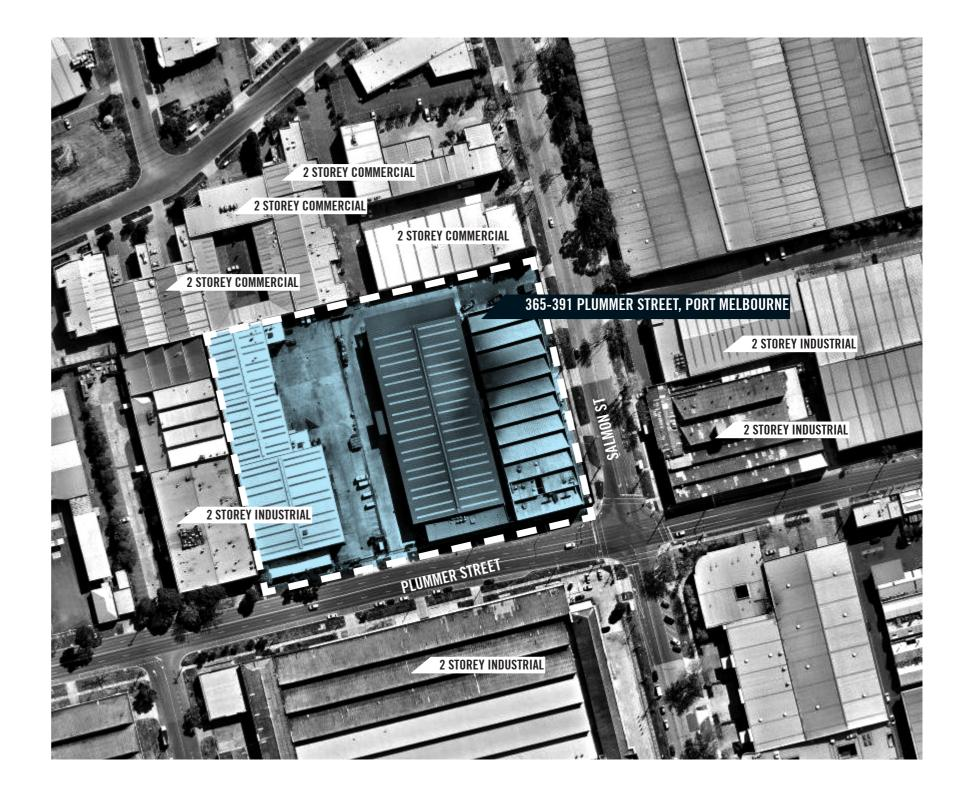
## **1.2 SITE DETAILS**

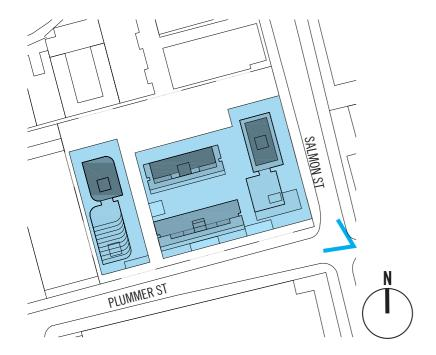
#### 365-391 PLUMMER STREET, PORT MELBOURNE

Site Area: 19,400 Sqm (Approx.) Frontage: Plummer & Salmon St Existing: Light Industrial





**1.3 SITE PHOTOS** 





VIEW OF THE SITE LOOKING SOUTH WEST FROM THE CORNER OF PLUMMER ST & SALMON ST

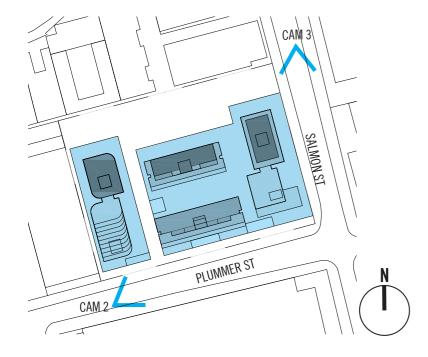
**1.3 SITE PHOTOS** 



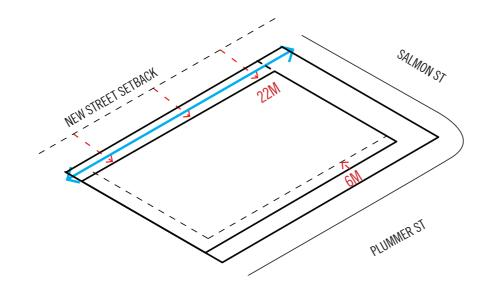
2. VIEW OF THE SITE LOOKING NORTH EAST ON PLUMMER STREET

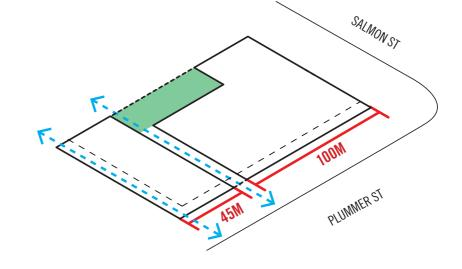


3. VIEW OF THE SITE LOOKING SOUTH ON SALMON STREET



## **2.1 MASTER PLANNING STRATEGY**









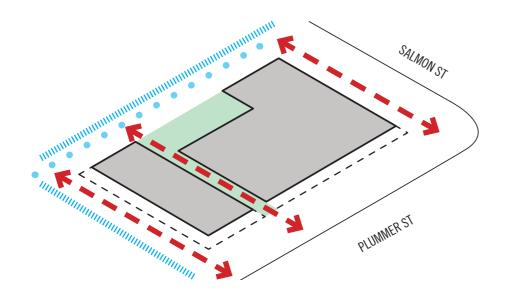
#### 1. NEW ROAD

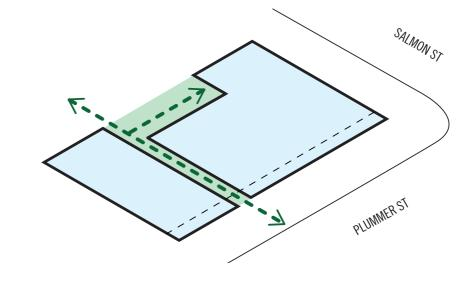
- 22M SETBACK TO CREATE NEW ROAD TO THE NORTH OF THE SITE
- 6M ROAD WIDENING TO PLUMMER ST

## 2. THROUGH-SITE LINKS

- ADDITION OF PUBLIC PARK TO EAST OF SITE
- PROVIDE THROUGH-SITE LANDSCAPED LINKS TO EXISTING PEDESTRIAN NETWORK
- ISOLATE SITE INTO DEVELOPABLE PARCELS

## **2.1 MASTER PLANNING STRATEGY**







#### **3. PUBLIC ACCESS**

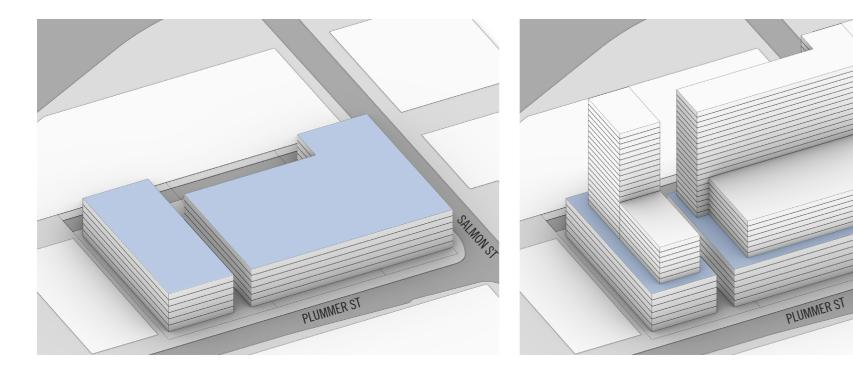
- PEDESTRIAN ACCESS TO CIVIC BOULEVARD
- VEHICLE ACCESS TO NEW STREET

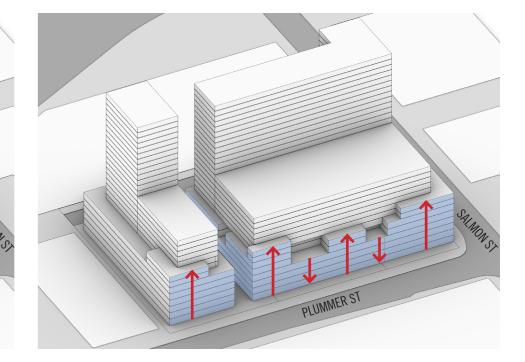
 $\leftarrow -- \rightarrow$  GREEN LANEWAYS

#### 4. NEW PUBLIC LANDSCAPE SPINE

- LANDSCAPED THROUGH SITE LINKS
- PUBLICLY ACCESSIBLE URBAN PARKS AND GREEN LANEWAYS
- PROVIDES GREEN SPACE FOR FAMILIES LIVING IN THE COMPLEX & SURROUNDING AREA

## 2.2 MASSING PROGRESSION





#### 1. PODIUM

• 20M STREET WALL TO CIVIC BOULEVARD

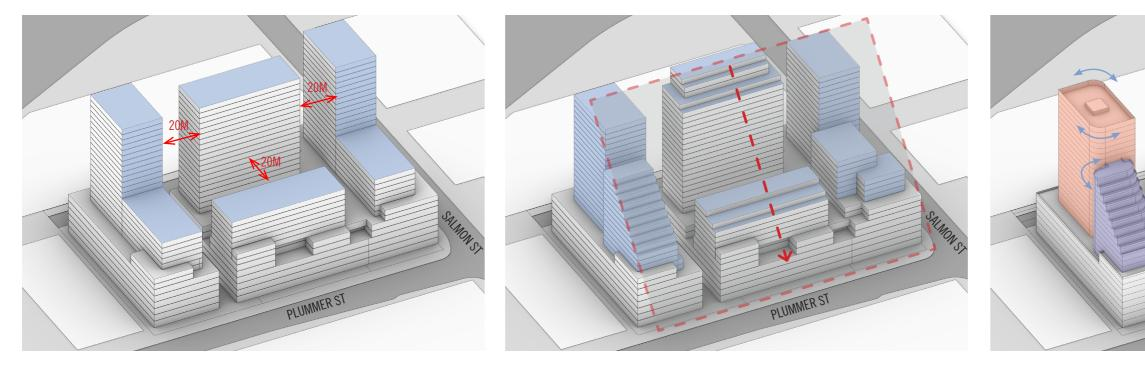
#### 2. TOWER SETBACKS

• 10M SETBACKS TO STREETS AND LANEWAYS

## 3. TOOTH & GAP FORM

# TOOTH AND GAP FACADE TO PODIUM BETWEEN 4 AND 8 STOREYS PUSH AND PULL APPROACH TO EMPHASIZE SOLID-VOID AND ACCESS TO LIGHT

## 2.2 MASSING PROGRESSION



## 4. TOWER SEPARATION

• TOWERS ARE SEPARATED 20M INTO 4 BLOCKS

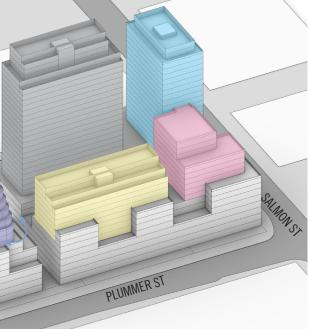
#### **5. SUNLIGHT ACCESS PLAN**

• INTRODUCE STEPPED FORM TO INCORPORATE WITH THE SUN PLAN.

## **6. VARIETY OF FORM**

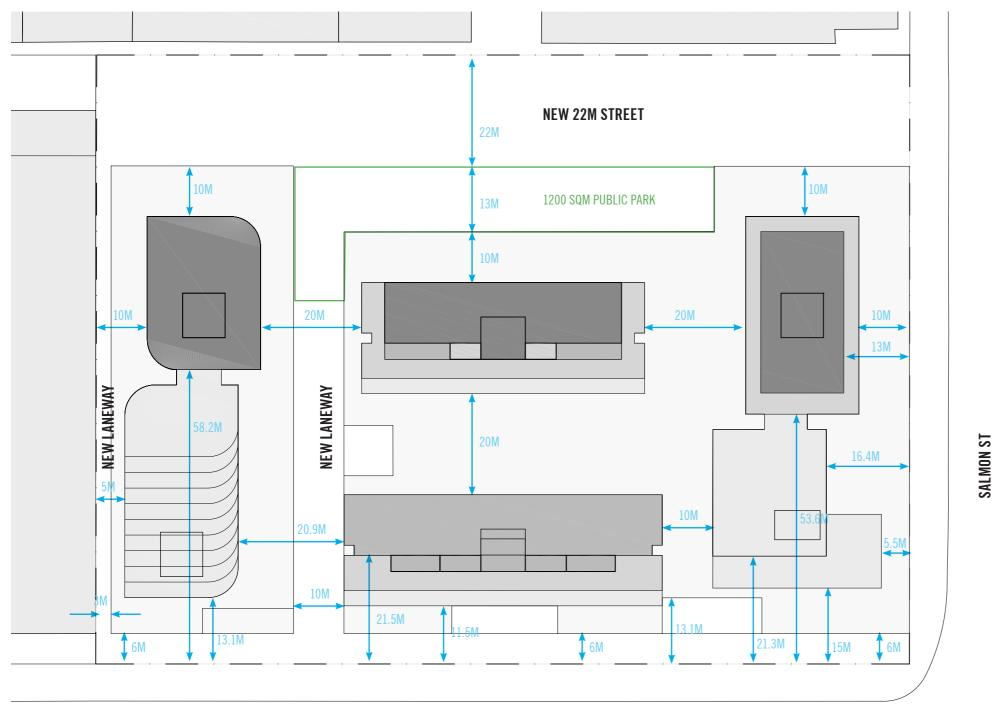
- FORM





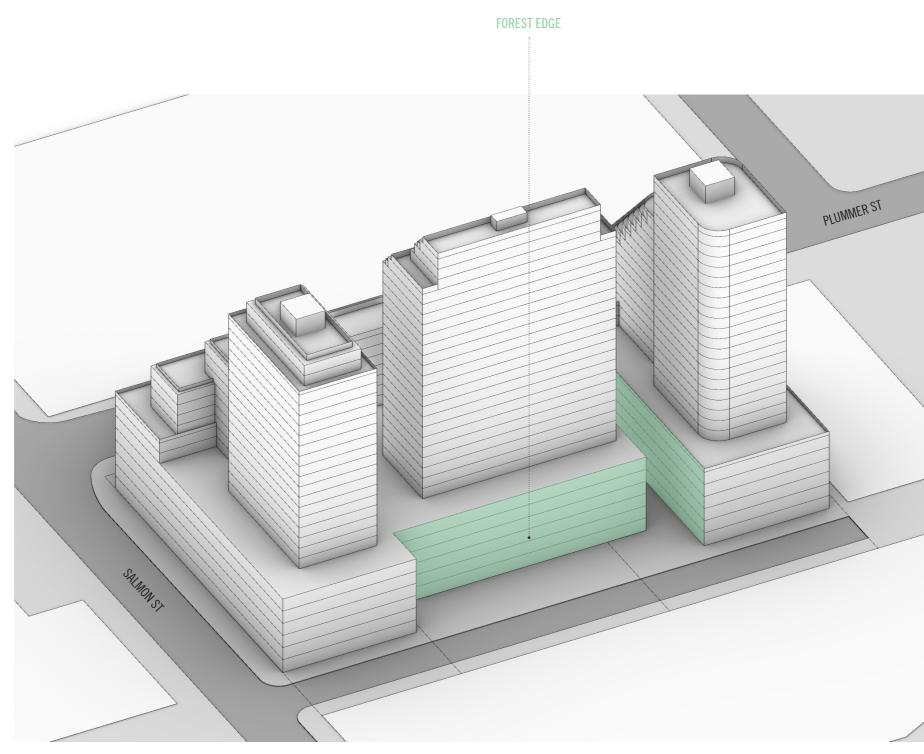
# • INTRODUCE CURVED FORM TO END TOWERS IN RESPONSE TO SHADOW PLAN FILLETED CORNERS TO REDUCE BULK AND ACHIEVE THE SMOOTH

# 2.4 SETBACK DIAGRAM



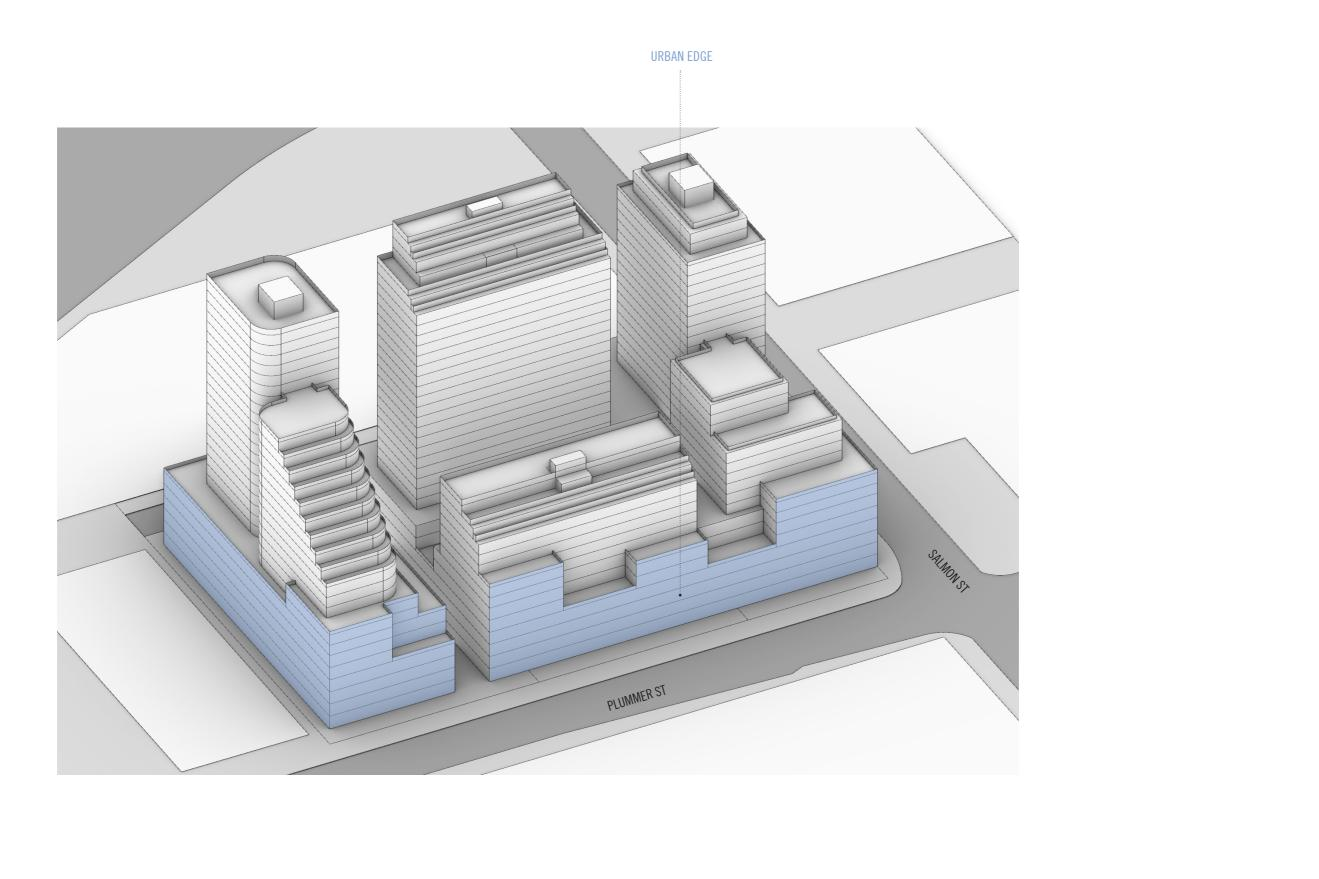


# 3.1 ARCHITECTURAL STRATEGY - PODIUM

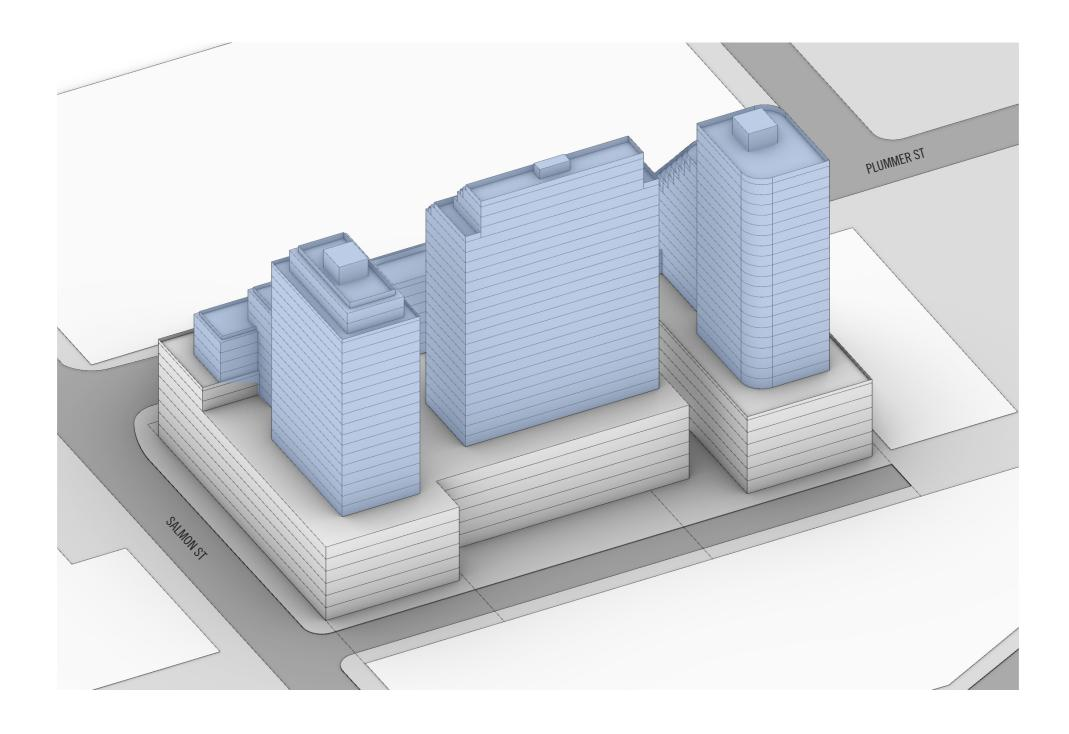


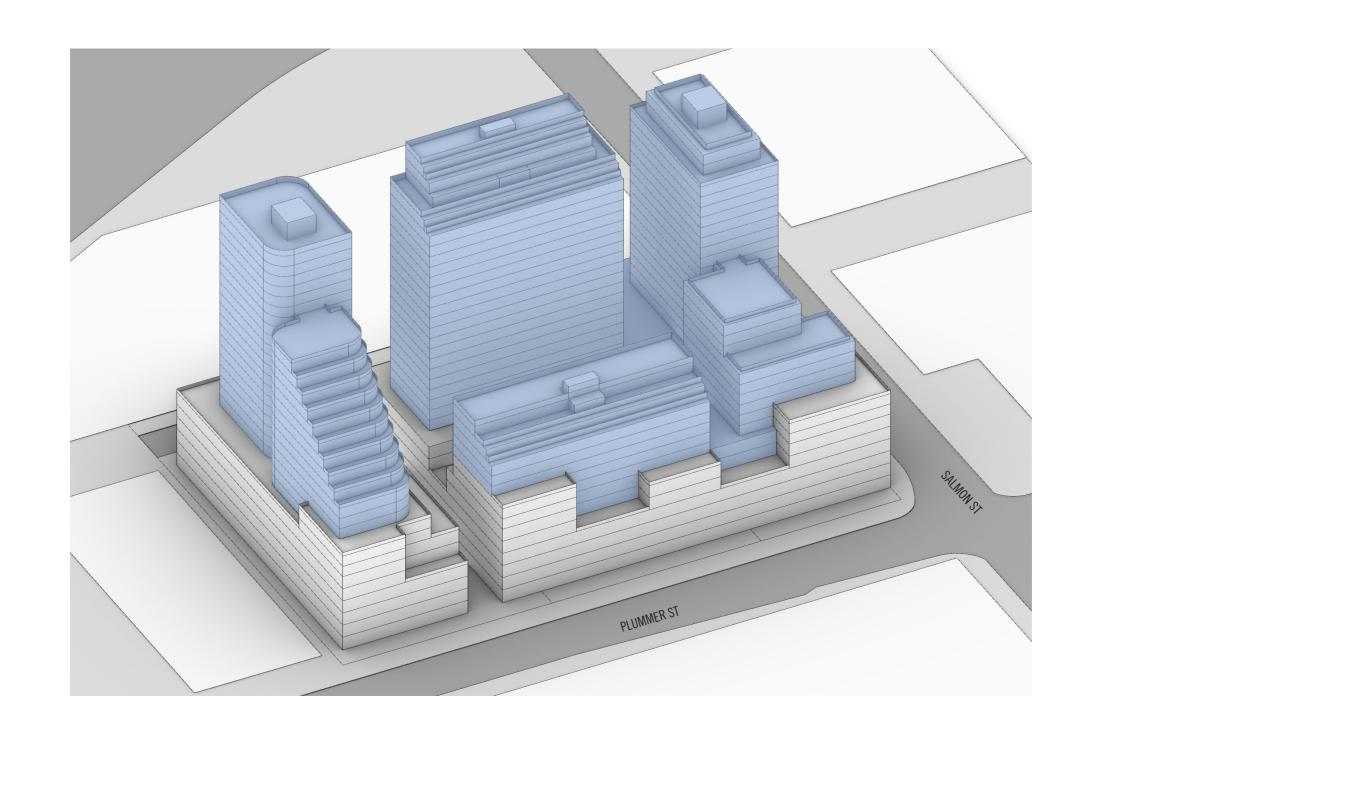


# **3.1 ARCHITECTURAL STRATEGY - PODIUM**



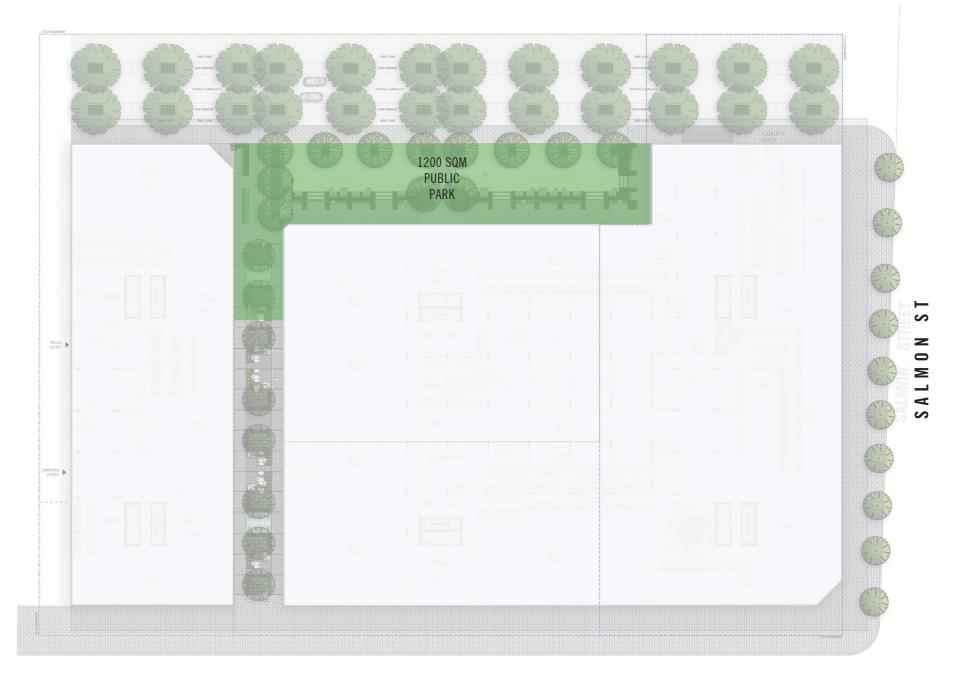
# 4.1 ARCHITECTURAL STRATEGY - TOWER





# 5.1 PUBLIC PARK

1200 SQM PUBLIC PARK



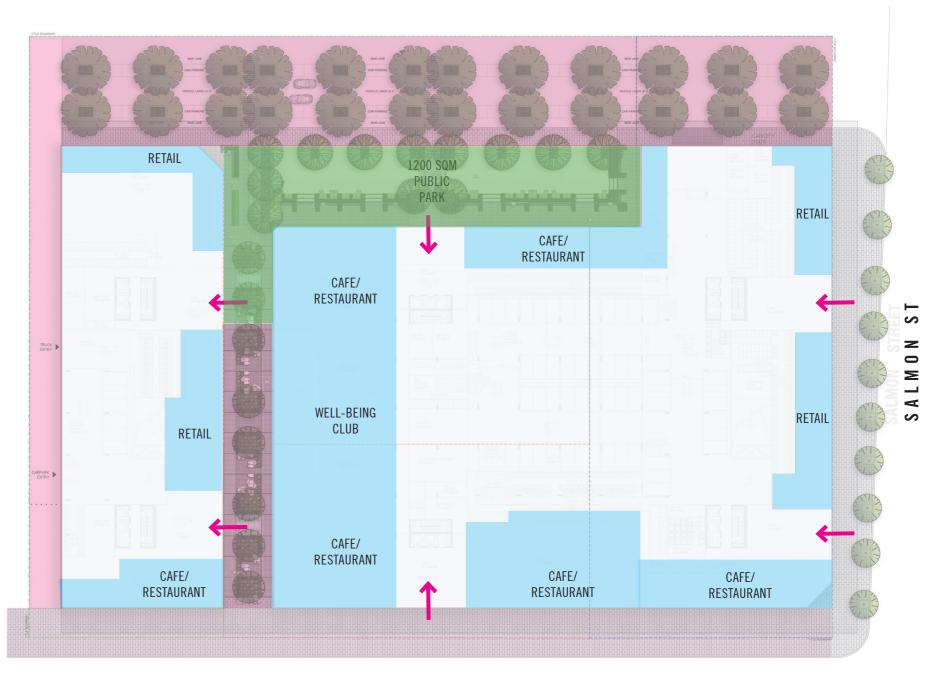
PLUMMER ST



## **5.2 GROUND FLOOR AND LANEWAY ACTIVATION**

FOR ALL STAGES





PLUMMER ST